National Disaster Recovery Framework

Charlie Cook Region 6 Community Planning



National Disaster Recovery Framework

Strengthening Disaster Recovery for the Nation

Seema 🛞 FEMA

September 2011



HURRICANE KATRINA








Blanco River Basin





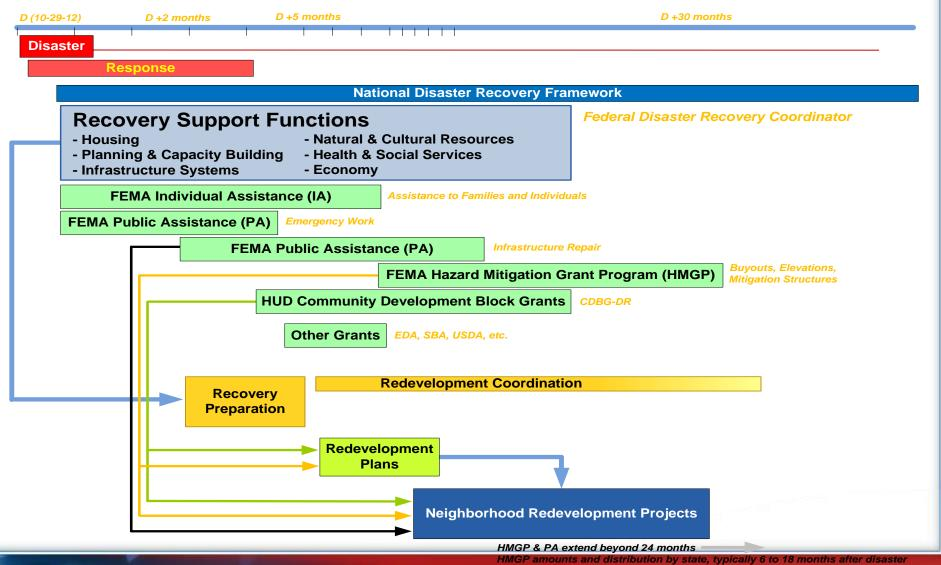
FEMA

Washita River Basin





Recovery Planning Schematic Timeline





Public Assistance Grant Program





Public Assistance Mitigation

- Mitigation measures in conjunction with the repair of disaster-damaged facilities eligible for Public Assistance Program funding.
- Mitigation funding opportunities:
 - 15% of total eligible costs
 - Up to 100% of certain mitigation measures listed in RP9526.1, Appendix A
 - For measures that exceed the above costs, the Grantee or subgrantee must demonstrate through an acceptable benefit/cost analysis methodology that the measure is cost effective.



Alternative Procedures Pilot Program

- Grants Based on Fixed Estimates
- Acceptance of Subgrantee Cost Estimates
- Referral of Cost Estimates to Expert Panel
- Consolidated Subgrants
- Elimination of Alternate Project Penalty
- Use of Excess Funds

Subgrantee is responsible for costs above the fixed estimate

Subgrantee has flexibility in use of funds within the fixed estimate



HMGP Overview

- HMGP may become available after a Presidential Major Disaster Declaration
- Provides 75% federal funding to implement longterm, cost-effective mitigation measures
- Applicants set application priorities prior to submitting applications to FEMA

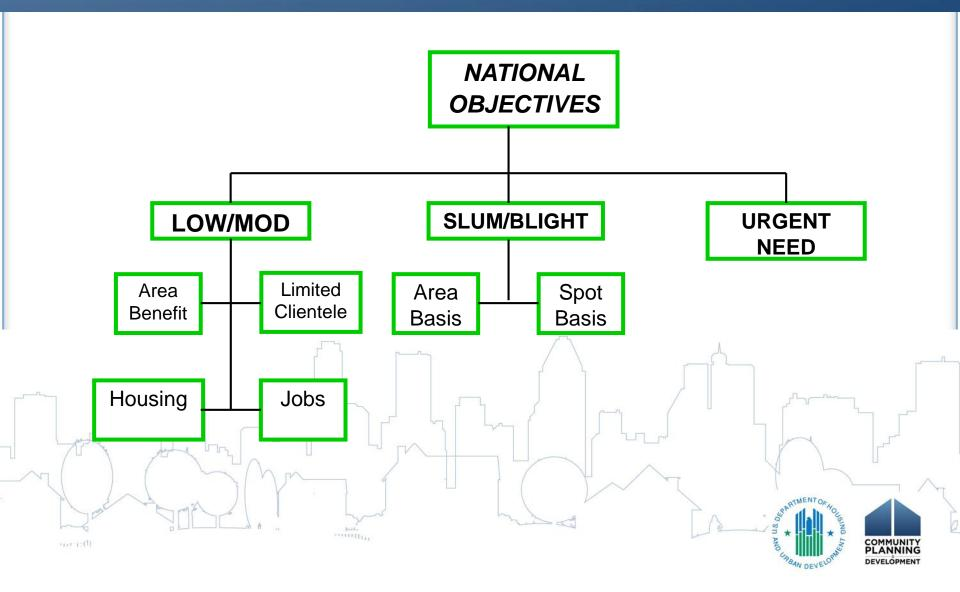




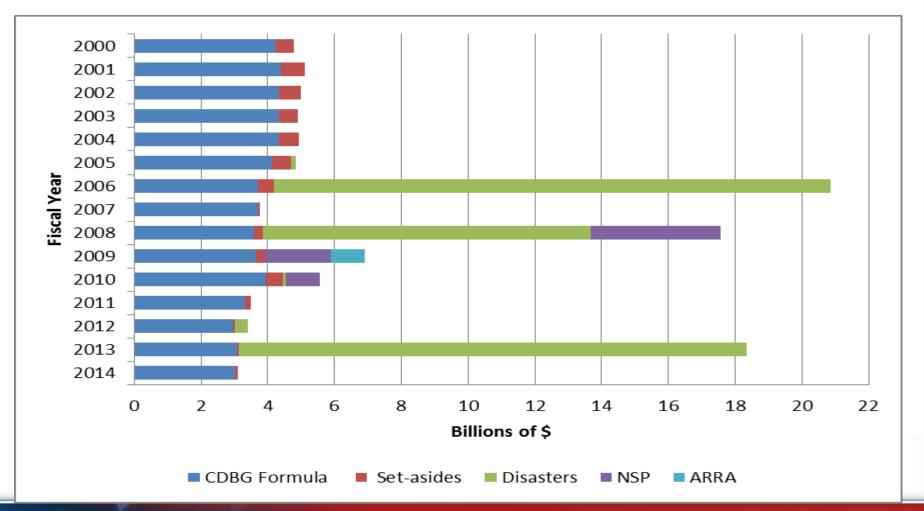


CDBG Disaster Recovery

NATIONAL OBJECTIVES



CDBG EXPENDITURES





Plaquemines Parish







Louisiana CDBG allocation

Allocations	Total Allocation	% of Allocation
St. John the Baptist Parish	\$32,674,000	50.8%
Plaquemines Parish	\$16,953,000	26.3%
FEMA Cost-Share	\$5,886,000	9.1%
LMI HMA Cost-Share	\$4,446,000	6.9%
State Administration, Planning and Program Delivery	\$3,320,000	5.2%
Parish Recovery Priority	\$1,100,000	1.7%
Projects		
Total	\$64,379,000	100.0%











Jamestown bridge







Jamestown bridge after the storm





Jamestown community meeting







Jamestown Colorado








Main Street Vilonia, Arkansas







Main Street Vilonia, Arkansas





VILONIA ARKANSAS

Tornadoes, Floods, & Severe Storm Event on April 27, 2014

- 12 fatalities
- 91 injuries
- 71% of businesses were directly impacted, many were destroyed.



VILONIA ARKANSAS

- Vilonia's local government is small, including a part time mayor.
- population of 4,226 (2013 U.S. Census Bureau estimate), Vilonia is a "bedroom community," or a commuter hub to nearby Conway and Little Rock.
- population quadrupled between 1940 and 1990 and then doubled again during the 1990s.



Marty Knight













Vilonia Development



Pre-Existing Site Condition Vilonia, Arkansas

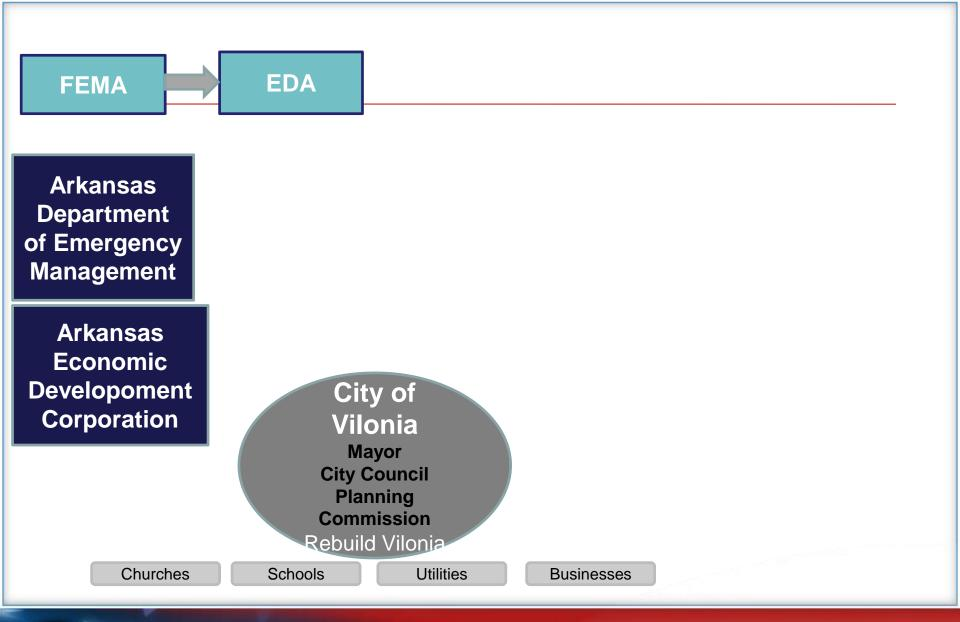


Dream big









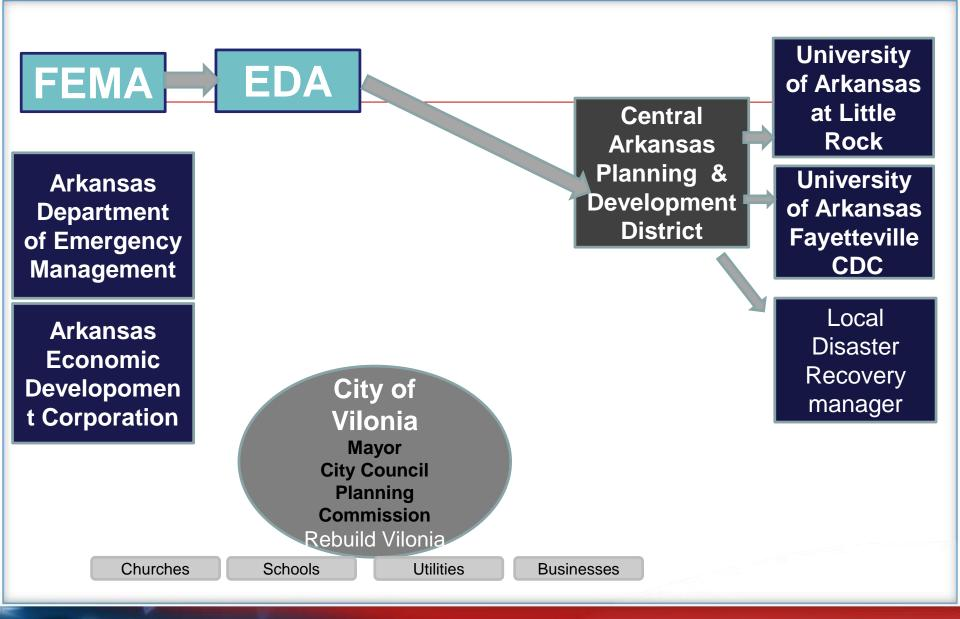


ECONOMIC DEVELOPMENT ADMINISTRATION

- \$1.1 million grant in Mayflower, Arkansas for the construction of water and sewer improvements
- \$300,000 grant
 - Hire a Disaster Coordinator
 - Conduct pre- and post-disaster recovery planning for Faulkner County



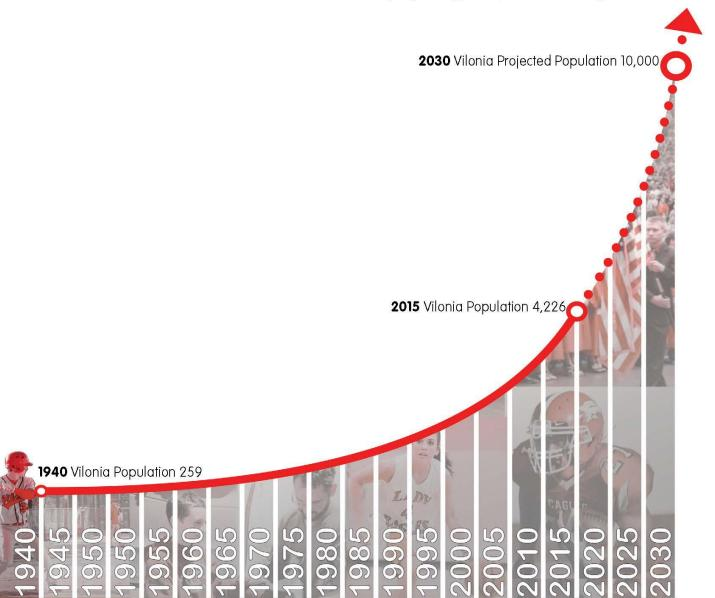


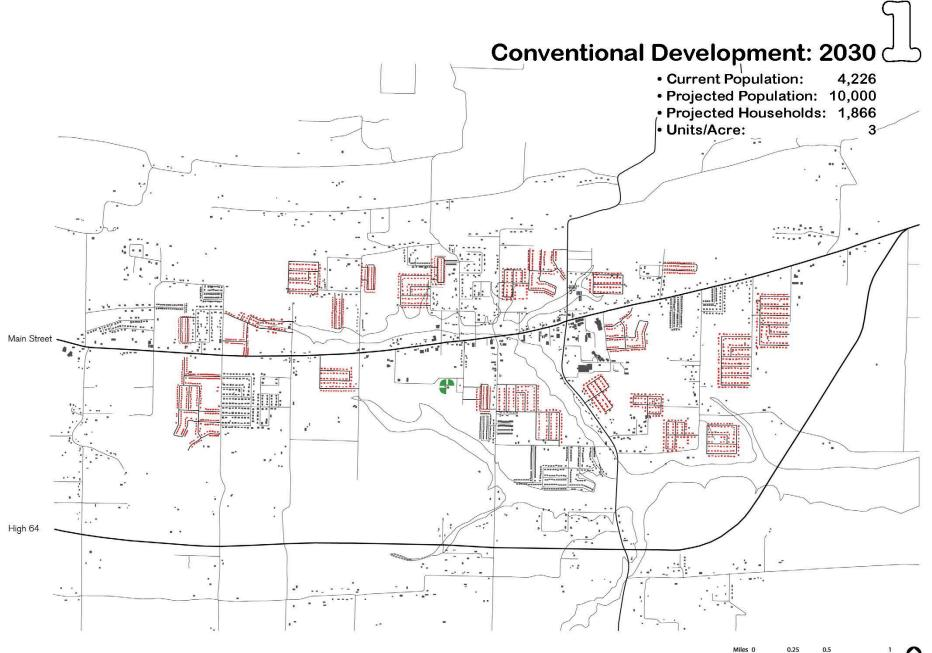


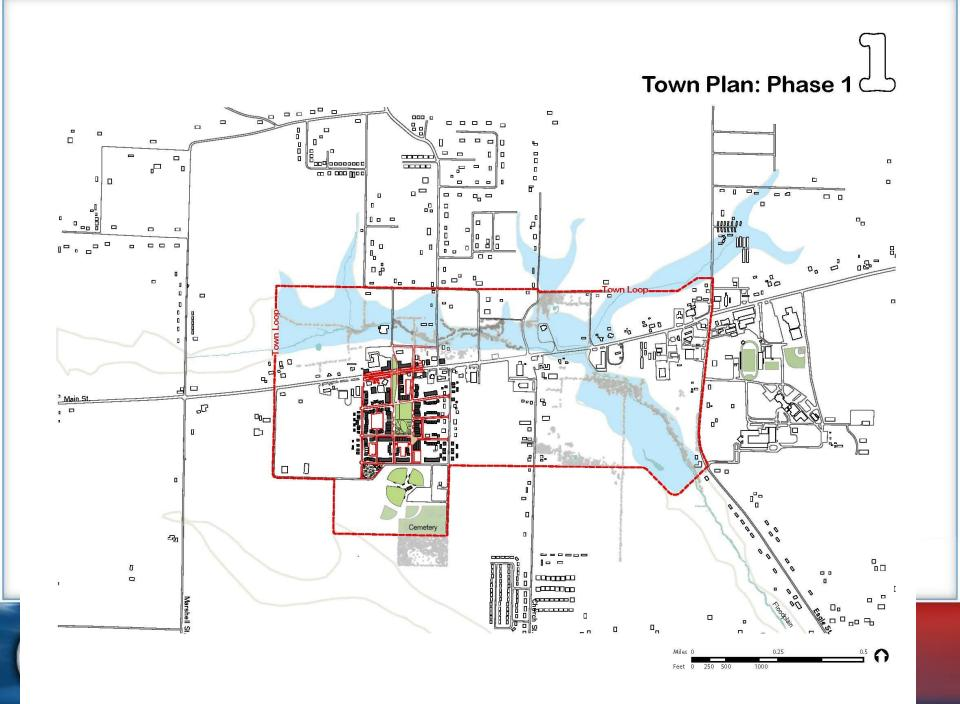


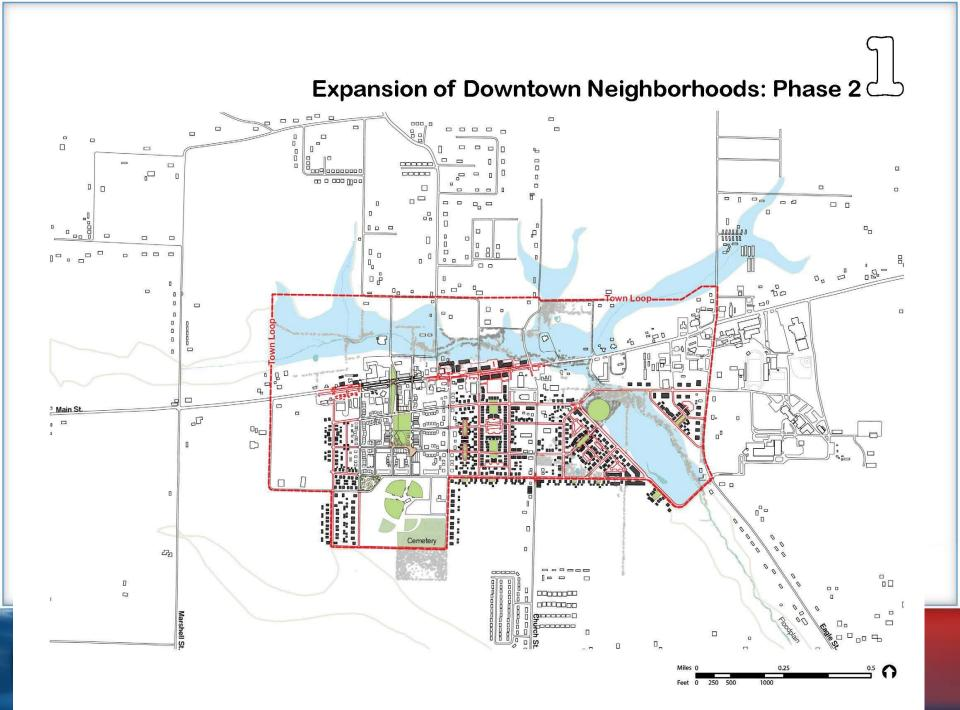
Vilonia as Future-Oriented

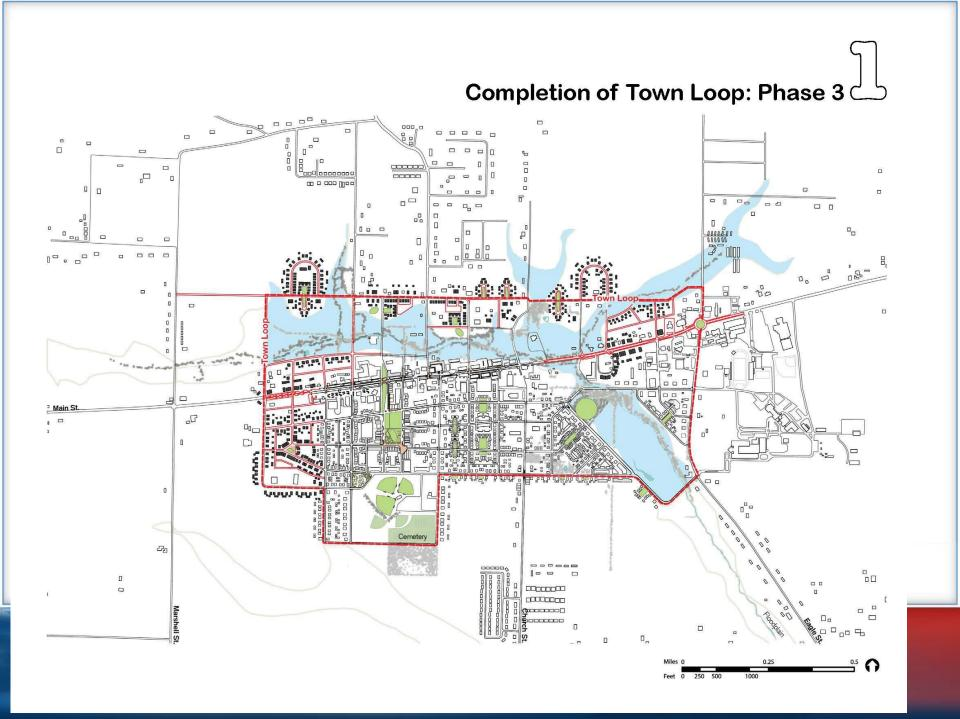
shaping the type of place in which you would like to live





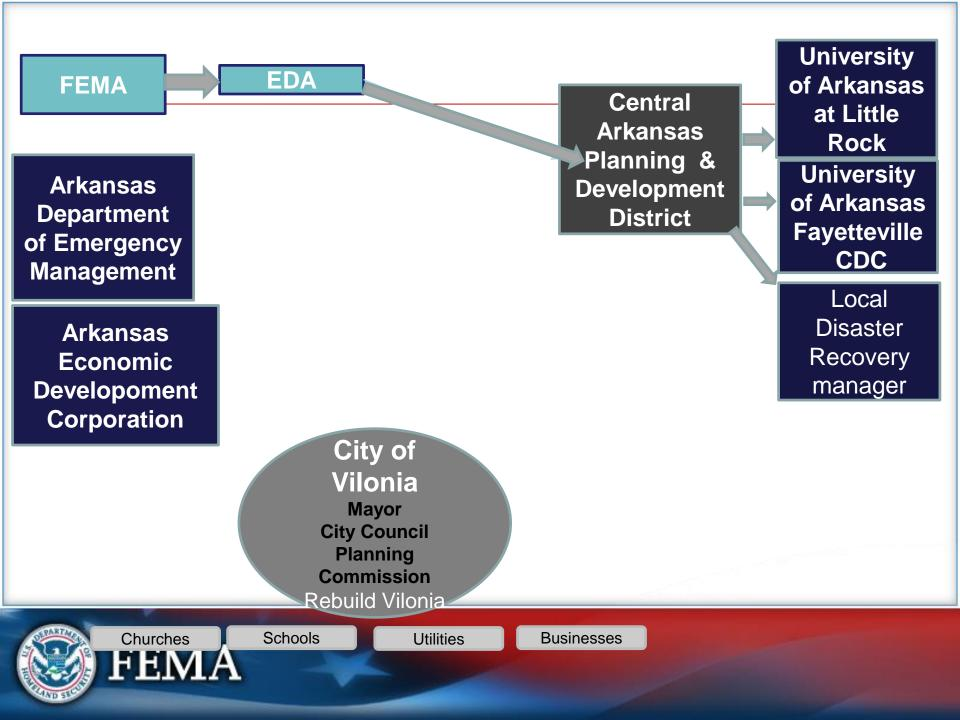






Making a Town Square



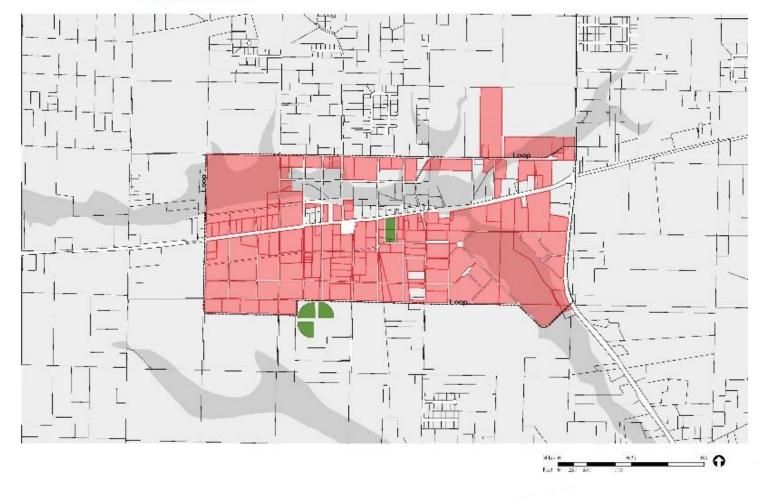


Vilonia 2030

University of Arkansas Community Design Center Vilania, Arkansas

Existing Property Parcels and Proposed Town Loop

Existing Parcels, No Change New / Modified Parcels

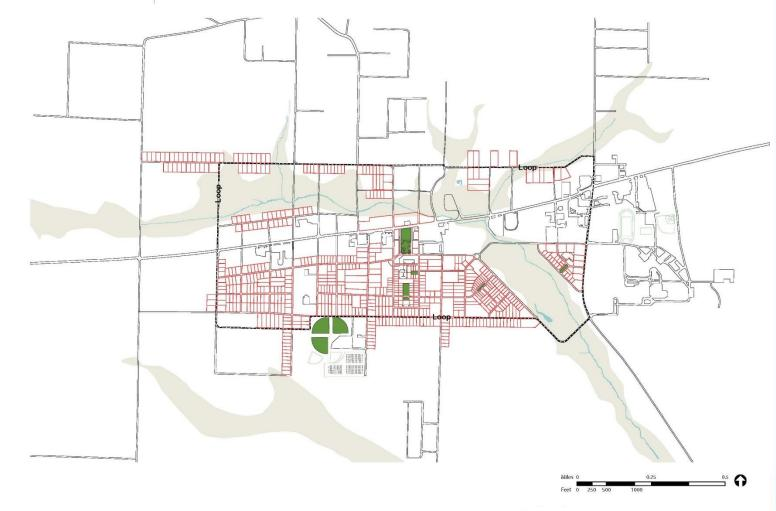


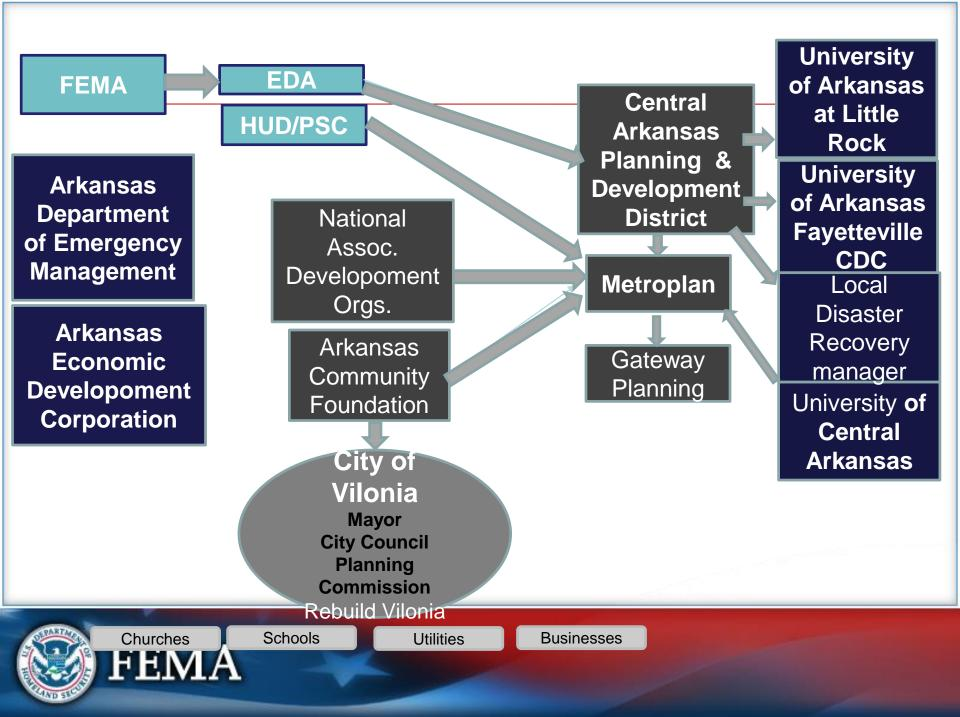




New Property Layout Based on the Town Loop Plan

New Property Parcelization







Charlie Cook Community Planning & Capacity Building Coordinator

Charles.Cook4@FEMA.DHS.Gov 940-268-9952

