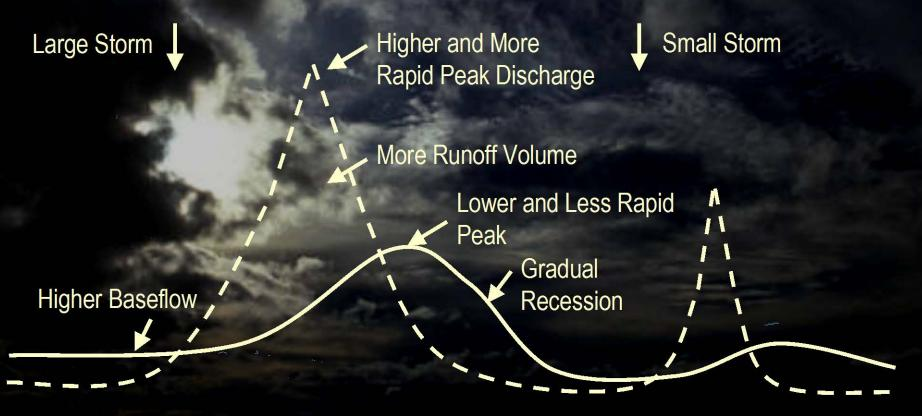


Green Infrastructure and Low Impact Development with 319 Funds Nancy Arazan, EPA Office of Water



Consequences of Development to Urban Streams



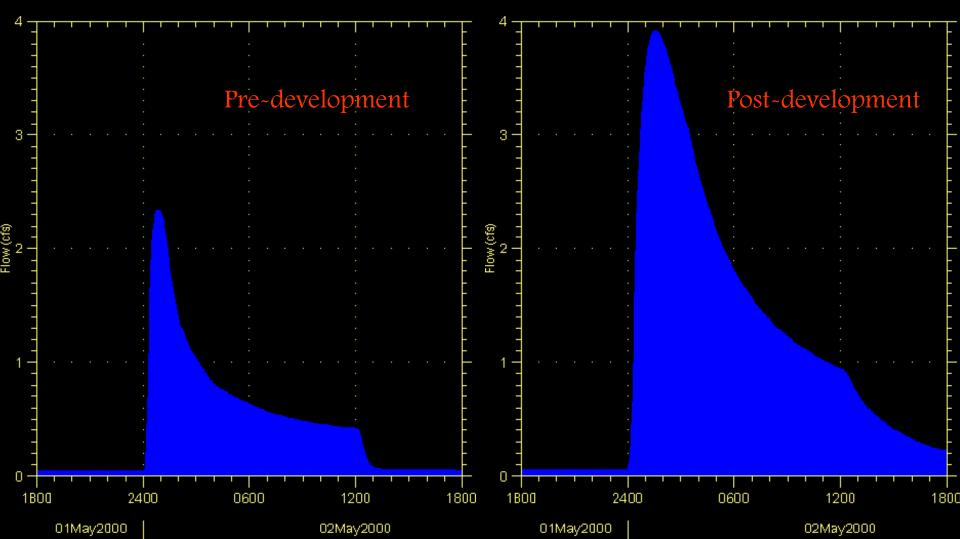
Pre-development
Post-development

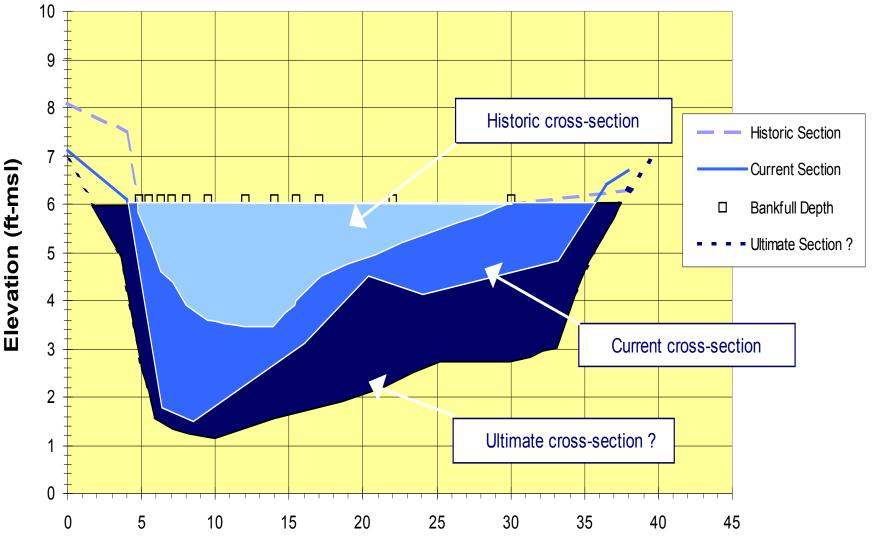
Blakeslee Creek, Michigan

70% increase in peak flow.

170% increase in runoff volume.

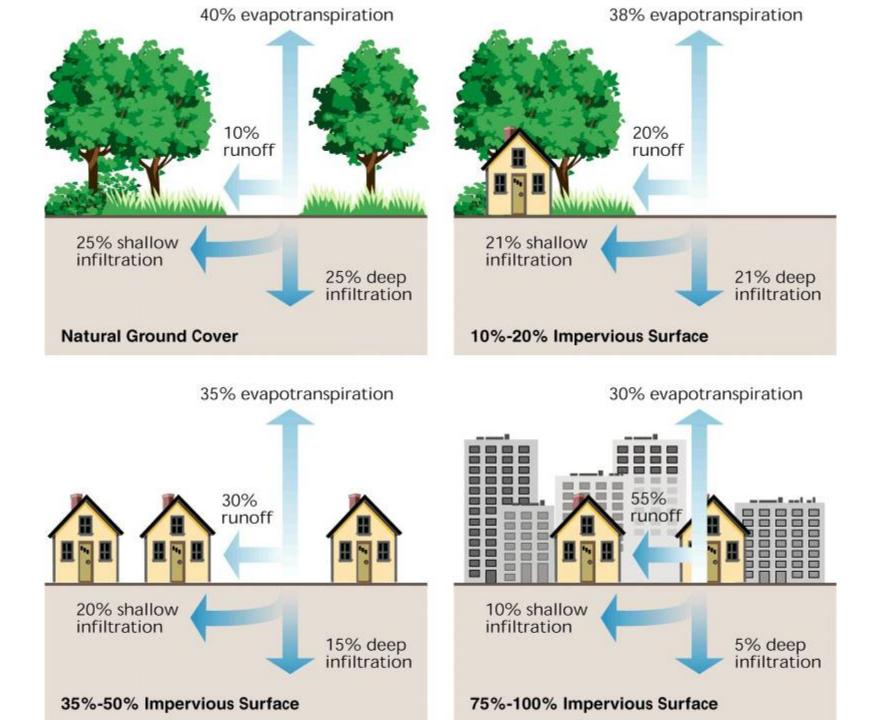
Former instantaneous peak flow now lasts \sim 4 hours.





Cross Section Stations (ft) - Looking Downstream

Increased rates and volumes of storm water discharges lead to stream widening and down-cutting, or incision.



What needs to change?

Paradigm Shift: <u>Rain is a Resource, Not a Waste</u>

- Drinking water
- Ground water recharge
- Stream baseflow
- Trees & other plants
- Aesthetic qualities





Paradigm Shift: Get away from the curb and gutter, big basin approach

Shift from the concept of moving stormwater as far away as quickly as possible in large, buried collection and conveyance systems.

Shift towards the concept of managing stormwater the way mother nature would do it: where it falls; plants & soils.

Paradigm Shift:

Trifocal Approach to Stormwater Management



Neighborhood









Approaches to Flow Management

 Good Site Design
 Good Neighborhood and Community Design



Water Conservation & Reuse

Infiltration ~ Evapotranspiration ~ Capture & Use

Green Infrastructure and Low Impact Development (LID)



Green infrastructure and LID uses vegetation and soils in urban and suburban areas to manage and treat precipitation naturally rather than collecting it in pipes.

- It preserves natural systems and uses engineered systems such as green roofs, rain gardens, and vegetated swales to mimic natural functions.
- Green infrastructure and LID includes approaches that capture and re-use stormwater.

Green Infrastructure Practices



- Amended soils
- Impervious cover removal
- Bioretention
- Permeable pavements
- Green roofs
- Cisterns & rain barrels
- Trees & expanded tree boxes
- Reforestation & restoration
- Redevelopment
- Infill development
- Alternative parking & street designs
- Water Conservation

Green Infrastructure and LID Benefits

- Cleaner water
- Stable hydrology/baseflow maintenance
- Reduced flooding
- Climate change mitigation and adaptation
- Cleaner air
- Reduced urban temperatures
- Jobs creation
- Water supply
- Energy savings
- Cost savings
- Habitat protection
- Community benefits (recreation, public health, crime prevention)



Low Impact Development Works Everywhere > LID can be applied to new development, redevelopment, or

- LID can be applied to new development, redevelopment, or as retrofits to existing development.
- LID has been adapted to a range of land uses from high density ultra-urban settings to low density development.



Bioinfiltration









Open Swales

Parking Lot Island Infiltration Areas



Rain Gardens






MA

Planters





Permeable Pavements



Porous Asphalt

a

Standard Asphalt



Green Walls









Pocket Wetlands





Vegetated Buffers & Native Landscaping



Rainwater Harvesting & Use



Tree & Canopy Programs

> Trees intercept, and evapotranspire significant amounts of water ➤Trees filter pollutants > Canopies shade and cool paved surfaces



Water Conservation

- High efficiency fixtures and appliances (low-flow toilets, urinals, showerheads, faucets)
- Water recycling and reuse of wastewater from sinks, kitchens, tubs, washing machines, and dishwaters for landscaping, flushing toilets, etc.



- Waterless technologies (composting toilets, waterless urinals)
- > Rain harvesting (rain barrels, cisterns)

National Research Council 2008 Stormwater Study Findings

- Even though "pollutant" is defined broadly in the Act to include virtually every imaginable substance added to surface waters, including heat, it has not traditionally been read to include water volume.
- > A more straightforward way to regulate stormwater contributions to waterbody impairment would be to use flow or a surrogate, like impervious cover, as a measure of stormwater loading Flow from individual stormwater sources is easier to monitor, model, and even approximate as compared to calculating the loadings of individual contaminants in stormwater effluent. Efforts to reduce stormwater flow will automatically achieve reductions in pollutant loading. Moreover, flow is itself responsible for additional erosion and sedimentation that adversely impacts surface water quality.

Study Findings

- SCMs that harvest, infiltrate, and evapotranspirate stormwater are critical to reducing the volume and pollutant loading of small storms.
- "It should be noted that there are important, although indirect, water quality benefits of all runoffvolume-reduction SCMs—

(1) the reduction in runoff will reduce streambank erosion downstream and the concomitant increases in sediment load, and

(2) volume reductions lead to pollutant load reductions, even if pollutant concentrations in stormwater are not decreased.

National Example 95th Percentile Storms

	95 th Percentile Event Rainfall Total (in)		95 th Percentile Event Rainfall Total (in)
City		City	
Atlanta, GA	1.8	Kansas City, MO	1.7
Baltimore, MD	1.6	Knoxville, TN	1.5
Boston, MA	1.5	Louisville, KY	1.5
Buffalo, NY	1.1	Minneapolis, MN	1.4
Burlington, VT	1.1	New York, NY	1.7
Charleston, WV	1.2	Salt Lake City, UT	0.8
Coeur D'Alene, ID	0.7	Phoenix, AZ	1.0
Cincinnati, OH	1.5	Portland, OR	1.0
Columbus, OH	1.3	Seattle, WA	1.6
Concord, NH	1.3	Washington, DC	1.5
Denver, CO	1.1		31

Design Guidebooks

San Mateo County Sustainable Green Streets and Parking Lots Design Guidebook

First Edition ~ January 2009



SAN MATED COUNTYWIDE Water Pollution Prevention Program Clean Water. Nealthy Community.

Prepared by:

Nevue Ngan Associates Sherwood Design Engineers

<< El Camino Real Green Street Concept Skotch San Mateo County, Colifornia





May 2009

<< Sanitation District No. 1 Headquarters, Fart Wright, Kentucky

Prepared by:

Nevue Ngan Associates Eisen|Letunic Van Meter Williams Pollack LLP ICF International















Stored Water to later Infiltrate

Underdrain with Upturned Elbow on Right

Infiltration/Exfiltration

Drainage


36 NC STATE UNIVERSITY

Green Streets Guide

> Describes green approaches for: Residential Streets Commercial Streets Arterial Streets Alleys > Includes concept designs Discusses functions and applications



The American Recovery and Reinvestment Act (ARRA), Green Reserve of 2009, through the State Revolving Fund, provides funding for a wide variety of qualifying projects in the categories of green informatractane, energy efficiency, water efficiency, and other innovative projects. For more information on ARRA, to find out if your current or future planned project meets the necessary criteria, and how to apply, visit www.Recovery.gov.



Green Street designs provide better environmental performance while creating attractive, safer environments.

A Green Street a street that uses natural processes to manage tormwater runoff at its source.

Streats comprise a significant percentage of publicly owned land in most communities, and thus offer a unique opportunity to manage for environmental outcomes. A Green Streat uses a natural system sapproach to reduce stormwater flow, improve water quality, reduce urban heating, enhance pedestrian safety, reduce carbon footprints, and beautify neighborhoods.

Through various combinations of plants and solk, these objectives—and several others can be met on different types of streets in many settings. Green Street features include vegetated curb extensions, sidewalk planters, landscaped medians, vegetated swales, permeable paving, and street trees. This guide provides an overview of different strategies that can be employed in transportation rights-ofway at the local or neighborhood scale.

Green Streets | 1

Water Quality Scorecard

- Communities can evaluate local policies
- Can set goals or objectives for making modifications to local plans, codes or ordinances
- Provides information and suggestions on how plans, codes or ordinances may be improved



October 2009

Green Infrastructure in Arid and Semi Arid Climates



The American Recovery and Reinvestment Act (ABRA), Green Project Reserve of 2009, through the State Revolving Fund, provided funding for a wide variety of qualifying projects in the categories of: grown infrastructure, anagy efficiency, water efficiency, and other innovative projects.

Green Infrastructure in Arid and Semi-Arid Climates

Adapting innovative stormwater management techniques to the water-limited West.

water-lin

Forward-thinking communities in water-limited regions are increasingly recognizing green infrastructure as a cost-effective approach to stormwater management that conserves water.

In arid and semi-arid regions, many green infrastructure practices may not be "green" at all! of it either soaks into the ground or is returned to the atmosphere by plants or evaporation. Rain that is not absorbed into the soil flows into nearby washes, arroyos, creeks, or streams. By armoring landscapes with parking lots, roads, and rooftops, we dramatically change this water balance. Much less precipitation is absorbed into the soil, and much more flows across the land, gathering oils, pesticides, animal waste, and trash along the way. Gray stormwater infrastructure relies on storm severs to drain this water and its

When rain falls on natural landscapes, much

pollutants to the nearest body of water increasing flooding, pollutant loads, and erosion, and degrading water quality and habitat.

Green infrastructure refers to a set of practices that mimic natural processes to retain and use stormwater. By promoting infiltration, evapotranspiration, and harvesting throughout the landscape, green infrastructure preserves and restores the natural water balance. Though many green infrastructure practices were first developed and applied in temperate regions, green infrastructure is perhaps This guide discusses the drivers, applications, and design of green infrastructure in arid and semi-arid regions.

Look for local resources on Green Infrastructure and LID

> Watershed

Management Group based in Tucson, AZ

Has numerous trainings offered in Tucson and Phoenix


> Watershedmg.org

Green Infrastructure for Southwestern Neighborhoods



AridLID 2012 Conference

- Green Infrastructure
 and Low Impact
 Development in Arid
 Environments
- March 27~29, 2012 Tucson, Arizona
 AridLID.org



Municipal Handbook

The Municipal Handbook is a series of guidance documents to help local officials implement green infrastructure in their communities. Modules include:

- Rainwater Harvesting Policies
- Green Streets
- Funding Options
- Retrofit Policies
- Municipal Incentives





Shakopee Mdewakanton Sioux Community Projects

- CWA Section 319 Competitive Grant Award has supported:
 - 15,000 square feet of pervious asphalt at tribal community center parking lot (reconstruction)
 - 3,900 square feet of bioretention areas located upstream of receiving wetlands

Demonstrate to casino management that project is aesthetically pleasing and provides water quality benefits

Big Eagle's Water Quality Improvement Project



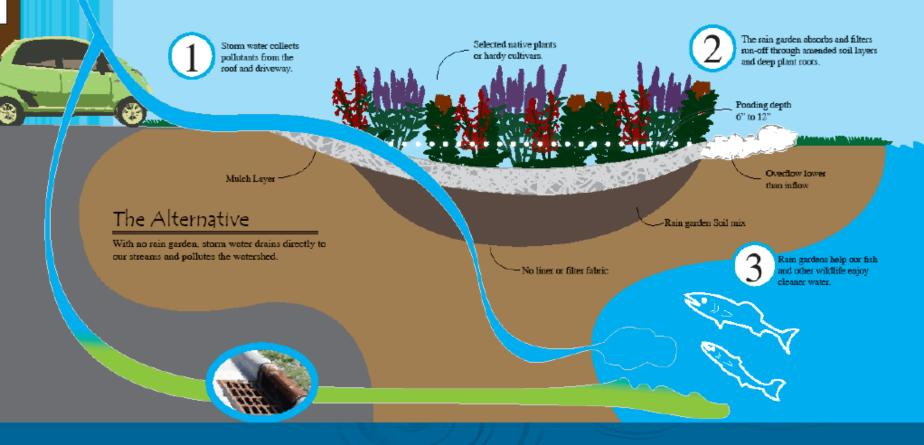
What is a Rain Garden?

Storm water runoff from the parking lot, rooftops, and sidewalks is diverted into the rain garden, which is filled with specially designed soil (70% sand, 30% compost), topped with 3 inches of mulch and planted with vegetation. Storm water pollutants are removed using physical, chemical, and biological processes. Treated water not used by the plants either infiltrates or flows through the drain tile to the storm sewer.

Benefits

- Absorbs water from impervious surfaces to reduce flooding
- · Filters oil, grease, and toxic materials
- Helps recharge the aquifer
- Provides beneficial wildlife habitat







Bioretention areas in high visibility locations

 Goal: to improve runoff water quality





> Other projects include:

- Vegetated roof on ice arena
- Vegetated roof on wastewater treatment facility
- Recycled pavers and bioretention areas at sport and fitness arena
- Bioretention areas at community center parking lot
- Site tours and other outreach engages the tribal community and visitors
- More information at http://www.smscland.org/lowimpact.html











www.epa.gov/greeninfrastructure

www.epa.gov/nps/lide