Navajo Abandoned Uranium Mine

Site Screen Report

This form is for use at the site of abandoned uranium mines (AUM) located on Navajo Nation lands. Applicable sites include all mine and mine features that have or have not undergone reclamation by the Navajo Abandoned Mine Lands Reclamation Program, including features, adits, pits and waste piles. Applicable sites also include all AUM sites listed in the USEPA CERCLIS database, all sites listed in the 2008 AUM GIS Report issued by USACOE and USEPA, all AUM sites on allotment lands associated with the Navajo Nation, and any and all AUM sites not listed in any database located on Navajo lands. Reconnaissance of any sites located on lands adjacent to Navajo lands that may be impacting Navajo lands will need to be coordinated with the authorities appropriate to those lands.

The purpose of the form is to ascertain the status and location of the identified AUM site, and record all immediate site information associated with the mine site. Decisions and recommendations on what additional steps are needed will be provided on a separate document.

Mine Name: **Max Johnson No. 1**Mine ID: **125**

Navajo AUM Western Region

Prepared by:

Weston Solutions, Inc.

Contract: W91238-06-F-0083

20074.063.017.0020

August 2011

Part I	Site Identification, Location and Status					
Site Names ar	nd ID numbers	s as applicable	;			
Mine ID:	125					
Map ID:	W40					
CERCLIS:	NNN000909212					
Navajo Aban	doned Mine La	and Reclamati	ion Program: NA-	0127, NA-0128a		
Local name /	Aliases: Max	Johnson #1; M	. Johnson #1			
Chapter and	local area: Co	almine Mesa				
County: Coco	onino	State: Arizon	na			
Lat/Long:	35.881316636	6 N / -111.384	726294 W			
Nearby road	and highway:	Indian Route	5730 Local Post	Office: Cameron, AZ		
Surface Land below	Status: check	one or more a	and provide owners	ship and contact information		
Tribal Trust l Private Bureau of Las State			Public lands Tribal Fee Land Allotment Fee land			
Subsurface M	lineral Rights:					
No information	n on subsurface	e mineral rights	s ownership was four	nd in the EPA/AUM Database		
Claim and op	erator inform	ation:				

The mine surface land status is classified as Tribal Trust Land. Historical documents identified the operator of the mine as Utah Southern Oil Company from 1956 to 1961. No additional historical ownership / lease information was identified in the EPA / AUM database.

Number of residential structures within 200 feet of mine: None

Part II Summary of Radiological Readings

Mine ID: 125

Highest gamma radiation measurement: 74,406 counts per minute (cpm)

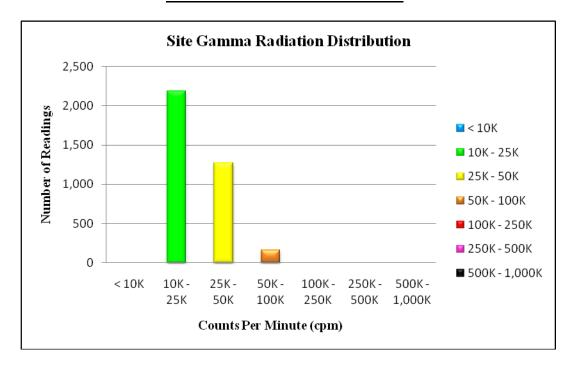
Background Average: 17,549 cpm **Two Times Background:** 35,098 cpm

Describe any other radiological measurements:

A total of 3,627 gamma radiation measurements were collected from the mine site, ranging from 13,717 cpm to 74,406 cpm. Measurements collected in the vicinity of the reclamation area were found at a maximum level of approximately 75,000 cpm. The measurements are represented in Figures 1 and 2.

Distribution Chart and Statistics:

Site Gamma Radiation Statistics				
Number of Readings	3,627			
Minimum (cpm)	13,717			
Maximum (cpm)	74,406			
Mean (cpm)	26,226			
Median (cpm)	23,004			
Standard Deviation	10,377			



Part III Status of Reclamation and Mine Waste

Mine ID: 125

The following information was obtained from the Navajo Abandoned Mine Land Reclamation Program (NAMLRP) Point Features Database:

NAMLRP Status of the mine site: Reclaimed: Yes Waste Pile onsite: No

NAMLRP Project Number: NA-0127, NA-0128a

NAMLRP Mine features: 2 Rim Strip / Pits

The following information was obtained from field observations collected during the 2011 site screening:

Provide description and status of all mine sites and features at site. Include all waste piles, adits, pits and other features, and indicate whether they are open, closed, covered, capped, buried or unreclaimed. Indicate approximate size, shape and extent, including description of any reclamation caps. Note condition of all caps.

Observed reclamation work and status:

Adits:

None observed

Waste Piles:

None observed

Pits:

None observed

Shafts:

None observed

Other Debris and Mine Features:

Reclamation cap 1 (125ReclCap1): 550'x350'x6' oval, red-gray fine soil with rocks on top. Reclamation cap 2 (125ReclCap2): 200'x600' rectangle, red-gray fine soil, mining debris (oil cans, wooden stakes, screws)

Part IV Site Observations and Environs

Observed Residential Structures (number and human habitation status of structures at the following distances from the mine site):

0 to 200 feet: None observed

200 feet to 0.25 mile: None observed

Observed Public or Commercial Structures (schools, clinics, Chapter Houses, places of business and any other structures used by members of the community at the following distances from the mine site):

0 to 200 feet: None observed

200 feet to 0.25 mile: None observed

Levels measured around the perimeter(s) of the identified structure(s):

None

Observed Water Sources (number and type of wells and surface water sources that are potentially used for human consumption at the following distances from the mine site):

0 to 0.25 miles: None observed

0.25 miles to 4 miles: Little Colorado River approximately 0.75 mi SW of site

Sensitive Environments (all sensitive environments located within visible range of the mine site, including: wetlands, endangered species, habitats and approximate locations of sites that may be under protection of the government of the Navajo Nation):

None observed

Known Site History (information from interviews with Chapter officials and residents and database review, includes: mine ownership, type of mining operation, period of operation, known amount of production, and any other information provided):

The Max Johnson No. 1 mine claim consists of an area of 98,024.34 m². The mine was identified as being operational from 1956 to 1961. While operational, the mine had a total reported production volume of 5,678 tons. The mine surface land status is classified as Tribal Trust Land. Historical documents identified the operator of the mine as Utah Southern Oil Company from 1956 to 1961. No additional historical ownership / lease information was identified in the EPA / AUM database.

Part V Response Action Summary

Summary of Evaluation Factors:

Accessibility:

Was the mine easily accessible to potential human activity?

Yes

Radiological Measurements:

Were any gamma radiation measurements collected at the mine greater than two times the site-specific background levels?

Yes

Waste Piles:

Were any unreclaimed waste piles observed at the mine with gamma radiation measurements greater than two times the site-specific background levels? No

Structures:

Were any structures observed within 200 feet of the mine?

No

Potential Drinking Water Sources:

Were any potential drinking water sources observed within 4 miles of the mine? Yes

Reclamation:

Was the mine reported to be previously reclaimed, or did the mine appear to be reclaimed?

Yes

Part VI Photos



Photo 1: Mine Site #125



Photo 2: Mine Site #125; Reclamation area



Photo 3: Mine Site #125



Photo 4: Mine Site #125



Photo 5: Mine Site #125



Photo 6: Mine Site #125; Reclamation area

Part VII Contacts Reports and Information

Name:	Eugene Esplain		
Title or official role (if any):	Navajo EPA Superfund Program		
Telephone number:	(928) 871-7331		
Address:	PO Box 2946, Window Rock, AZ 86515		
Information provided:	Lead Regulatory Agency		
N			
Name:			
Title or official role (if any):			
Telephone number:			
Address:			
Information provided:			
N			
Name:			
Title or official role (if any):			
Telephone number:			
Address:			
Information provided:			

Figure 1 - Gamma Radiation Measurements, Above Two Times Background
Max Johnson No. 1 (125)
Coalmine Mesa Chapter, Navajo Nation

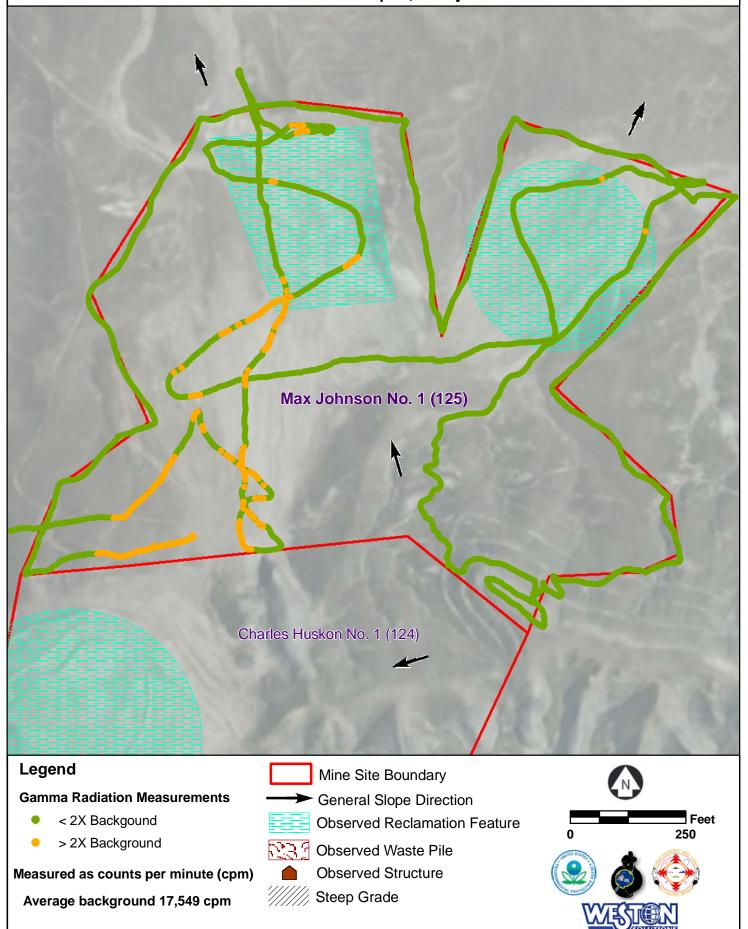
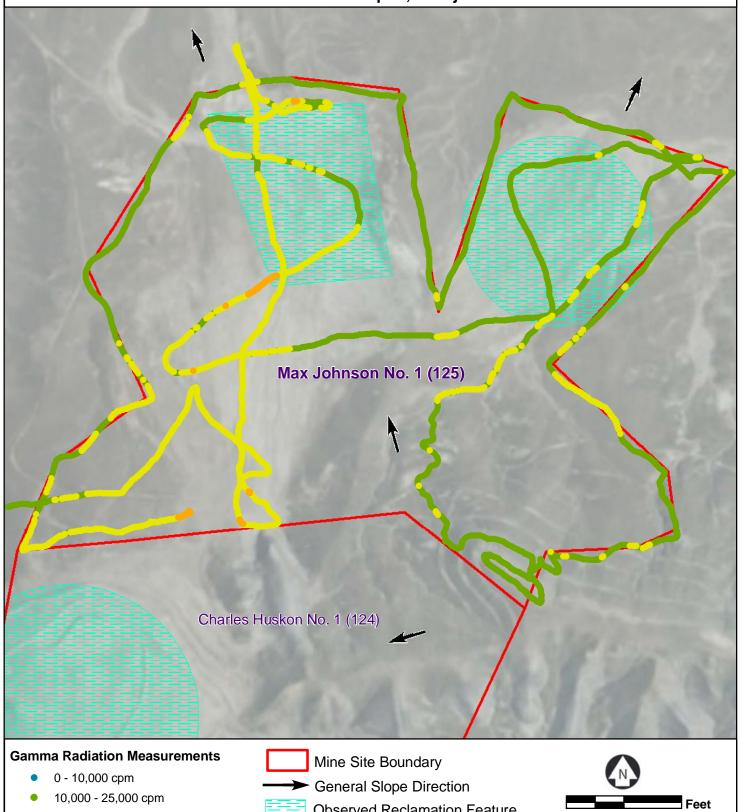


Figure 2 - Gamma Radiation Measurements Max Johnson No. 1 (125) **Coalmine Mesa Chapter, Navajo Nation**



- 25,000 50,000 cpm
- 50,000 100,000 cpm
- 100,000 250,000 cpm
- 250,000 500,000 cpm
- 500,000 1,000,000 cpm

Observed Reclamation Feature

Observed Waste Pile

Observed Structure

Steep Grade

Measured as counts per minute (cpm) Average background 17,549 cpm

