Navajo Abandoned Uranium Mine

Site Screen Report

This form is for use at the site of abandoned uranium mines (AUM) located on Navajo Nation lands. Applicable sites include all mine and mine features that have or have not undergone reclamation by the Navajo Abandoned Mine Lands Reclamation Program, including features, adits, pits and waste piles. Applicable sites also include all AUM sites listed in the USEPA CERCLIS database, all sites listed in the 2008 AUM GIS Report issued by USACOE and USEPA, all AUM sites on allotment lands associated with the Navajo Nation, and any and all AUM sites not listed in any database located on Navajo lands. Reconnaissance of any sites located on lands adjacent to Navajo lands that may be impacting Navajo lands will need to be coordinated with the authorities appropriate to those lands.

The purpose of the form is to ascertain the status and location of the identified AUM site, and record all immediate site information associated with the mine site. Decisions and recommendations on what additional steps are needed will be provided on a separate document.

Charles Huskon No. 3 AUM Site

Navajo AUM Western Region

Prepared by:

Weston Solutions, Inc.

Contract: W91238-06-F-0083

12767.063.599.1111

January 2011

Part I Site Identification, Location and Status

Site Names and ID numbers as applicable

Mine ID: 137; 138; 139; 140

Map ID: 137: W65; 138: W64; 139: W63; 140: W62

CERCLIS: NNN000909068

Navajo Abandoned Mine Land Reclamation Program: 137: NA-0149D; 138: NA-0149C;

139: NA-0149B; 140: NA-0149A

Local name / Aliases: Charles Huskon #3; Huskon #3; Huskon No. 3

Chapter and local area: Cameron Chapter

County: Coconino State: Arizona

Lat/Long: 137: 35.8215350739 N / -111.366418032 W

138: 35.8179739441 N / -111.374085147 W *139*: 35.8199669169 N / -111.373217534 W *140*: 35.8211841616 N / -111.377943336 W

Nearby road and highway: Highway 89 Local Post Office: Cameron, AZ

Surface Land Status: check one or more and provide ownership and contact information

below

Tribal Trust Land	\boxtimes	Public lands	
Private		Tribal Fee Land	
Bureau of Land Mgmt		Allotment	
State		Fee land	

Subsurface Mineral Rights:

No information on subsurface mineral rights ownership was found in the EPA/AUM Database.

Claim and operator information:

The Charles Huskon No. 3 mine claim consists of 4 separate mine sites (#'s 137, 138, 139, 140). The mine claim surface land status is classified as Tribal Trust Land. Historical documents showed the operator of the mine as the Arrowhead Uranium Corporation from 1953 to 1954, and the Rare Metals Corporation from 1956 to 1961. No additional ownership / lease information was identified in the EPA/AUM database.

Number of residential structures within 200 feet of mine: None

Estimated volume of mine waste onsite: 137: 169 yd³; 138: 24 yd³; 139: 37 yd³; 140: 9 yd³

Part II Summary of radiological readings

Mine ID: 137

Highest gamma radiation measurement:

493,391 counts per minute (cpm)

Describe any other radiological measurements:

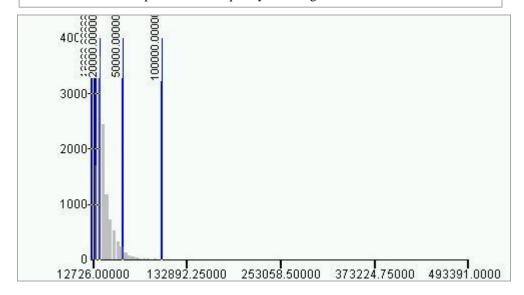
A total of 11,299 gamma radiation measurements were collected from the mine site, ranging from 12,726 cpm to 493,391 cpm. The measurements collected at the waste piles were found at maximum levels ranging from approximately 300,000 cpm to 500,000 cpm, and at the reclamation cap at average levels ranging from approximately 20,000 cpm to 40,000 cpm. The measurements are represented in Figures 1, 2, 3, and 4.

Background Readings: 15,376 cpm

Background Average: 15,376 cpm (mine claim background average was 12,921 cpm)

Distribution Chart and Statistics:

The following chart and statistics were generated by ESRI ArcGIS 9.3.1, and show the general distribution of the site gamma radiation measurements. The horizontal X axis represents the gamma radiation reading levels in cpm (lowest levels to the left). The vertical Y axis represents the frequency of each gamma radiation level.



 Count:
 11299

 Minimum:
 12726,00000

 Maximum:
 493391,00000

 Sum:
 319689964,00000

 Mean:
 28293,65112

 Median:
 22820,00000

 Standard Deviation:
 25912,81454

Highest gamma radiation measurement:

311,706 counts per minute (cpm)

Describe any other radiological measurements:

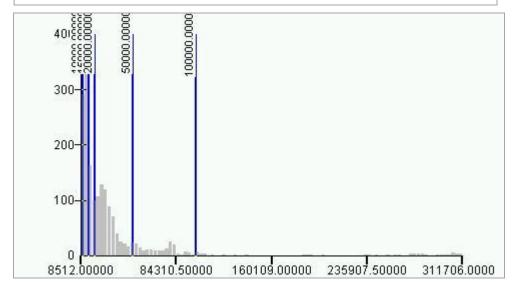
A total of 1,794 gamma radiation measurements were collected from the mine site, ranging from 8,512 cpm to 311,706 cpm. The measurements collected at the waste piles were found at maximum levels ranging from approximately 60,000 cpm to 300,000 cpm. The measurements are represented in Figures 1, 2, 5, and 6.

Background Readings: 11,930 cpm

Background Average: 11,930 cpm (mine claim background average was 12,921 cpm)

Distribution Chart and Statistics:

The following chart and statistics were generated by ESRI ArcGIS 9.3.1, and show the general distribution of the site gamma radiation measurements. The horizontal X axis represents the gamma radiation reading levels in cpm (lowest levels to the left). The vertical Y axis represents the frequency of each gamma radiation level.



 Count:
 1794

 Minimum:
 8512,00000

 Maximum:
 311706,00000

 Sum:
 57805714,00000

 Mean:
 32221,69119

 Median:
 19720,00000

 Standard Deviation:
 43861,35267

Highest gamma radiation measurement:

135,423 counts per minute (cpm)

Describe any other radiological measurements:

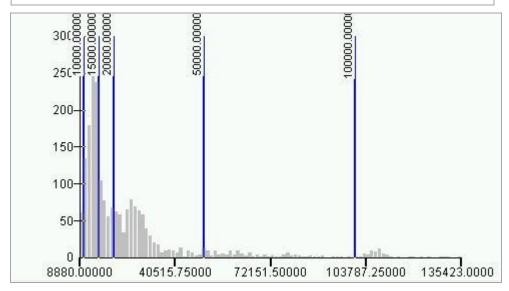
A total of 2,051 gamma radiation measurements were collected from the mine site, ranging from 8,880 cpm to 135,423 cpm. The measurements collected at the waste piles were found at maximum levels ranging from approximately 70,000 cpm to 130,000 cpm. The measurements are represented in Figures 1, 2, 5, and 6.

Background Readings: 11,930 cpm

Background Average: 11,930 cpm (mine claim background average was 12,921 cpm)

Distribution Chart and Statistics:

The following chart and statistics were generated by ESRI ArcGIS 9.3.1, and show the general distribution of the site gamma radiation measurements. The horizontal X axis represents the gamma radiation reading levels in cpm (lowest levels to the left). The vertical Y axis represents the frequency of each gamma radiation level.



 Count:
 2051

 Minimum:
 8880.00000

 Maximum:
 135423.00000

 Sum:
 51433448.00000

 Mean:
 25077.25402

 Median:
 17291.00000

 Standard Deviation:
 20592.71496

Highest gamma radiation measurement:

163,816 counts per minute (cpm)

Describe any other radiological measurements:

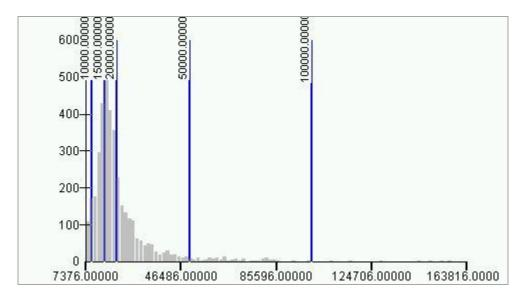
A total of 3,822 gamma radiation measurements were collected from the mine site, ranging from 7,376 cpm to 163,816 cpm. The measurements collected at the waste pile were found at a maximum level of approximately 160,000 cpm, and at the reclamation area at average levels ranging from approximately 15,000 cpm to 20,000 cpm. The measurements are represented in Figures 1, 2, 7, and 8.

Background Readings: 12,448 cpm

Background Average: 12,448 cpm (mine claim background average was 12,921 cpm)

Distribution Chart and Statistics:

The following chart and statistics were generated by ESRI ArcGIS 9.3.1, and show the general distribution of the site gamma radiation measurements. The horizontal X axis represents the gamma radiation reading levels in cpm (lowest levels to the left). The vertical Y axis represents the frequency of each gamma radiation level.



 Count:
 3822

 Minimum:
 7376,00000

 Maximum:
 163816,00000

 Sum:
 84278252,00000

 Mean:
 22050,82470

 Median:
 17564,50000

 Standard Deviation:
 16264,42453

Part III Status of Reclamation and Mine Waste

Mine ID: 137

The following information was obtained from the Navajo Abandoned Mine Land Reclamation Program (NAMLRP) Point Features Database:

NAMLRP Status of the mine site: Reclaimed: Yes Waste Pile onsite: No

NAMLRP Project Number: NA-0149D

NAMLRP Mine features: 1 Rim Strip/Pit

The following information was obtained from field observations collected during the 2010 site screening:

Provide description and status of all mine sites and features at site. Include all waste piles, adits, pits and other features, and indicate whether they are open, closed, covered, capped, buried or unreclaimed. Indicate approximate size, shape and extent, including description of any reclamation caps. Note condition of all caps.

Observed reclamation work and status:

Adits

None

Waste Piles

3 Waste piles: 1 - 15' x 10' x 5' oval yellow-brown fine soil with larger rocks; 2 - 20' x 10' x 4' oval yellow-brown fine soil with larger rocks; 3 - 4 interconnected mounds, 60' x 10' x 5 yellow-brown fine soil with larger rocks

Pits

None

Shafts

None

Other Debris and Mine Features

4 large reclamation caps, series of berms created for erosion control, minor erosional cuts but relatively good condition

The following information was obtained from the Navajo Abandoned Mine Land Reclamation Program (NAMLRP) Point Features Database:

NAMLRP Status of the mine site: Reclaimed: Yes Waste Pile onsite: No

NAMLRP Project Number: NA-0149C

NAMLRP Mine features: 1 Rim Strip/Pit

The following information was obtained from field observations collected during the 2010 site screening:

Provide description and status of all mine sites and features at site. Include all waste piles, adits, pits and other features, and indicate whether they are open, closed, covered, capped, buried or unreclaimed. Indicate approximate size, shape and extent, including description of any reclamation caps. Note condition of all caps.

Observed reclamation work and status:

Adits

None

Waste Piles

3 waste piles: 1 - 10' diameter x 4' h; 2 - 10' diameter x 4' h; 3 - 20' diameter x 4' h exposed material

Pits

None

Shafts

None

Other Debris and Mine Features

None

The following information was obtained from the Navajo Abandoned Mine Land Reclamation Program (NAMLRP) Point Features Database:

NAMLRP Status of the mine site: Reclaimed: Yes Waste Pile onsite: No

NAMLRP Project Number: NA-0149B

NAMLRP Mine features: 1 Rim Strip/Pit

The following information was obtained from field observations collected during the 2010 site screening:

Provide description and status of all mine sites and features at site. Include all waste piles, adits, pits and other features, and indicate whether they are open, closed, covered, capped, buried or unreclaimed. Indicate approximate size, shape and extent, including description of any reclamation caps. Note condition of all caps.

Observed reclamation work and status:

Adits

None

Waste Piles

3 Waste piles: 1 - exposed yellow-brown material, 6' x 4' x 3'; 2 - larger pile of fine yellow-brown material, 20' diameter x 8' h; 3 - series of 3 small piles of yellow-brown material and petrified wood chips 8' diameter x 2.5' h

Pits

None

Shafts

None

Other Debris and Mine Features

None

The following information was obtained from the Navajo Abandoned Mine Land Reclamation Program (NAMLRP) Point Features Database:

NAMLRP Status of the mine site: Reclaimed: Yes Waste Pile onsite: No

NAMLRP Project Number: NA-0149A

NAMLRP Mine features: 1 Rim Strip/Pit

The following information was obtained from field observations collected during the 2010 site screening:

Provide description and status of all mine sites and features at site. Include all waste piles, adits, pits and other features, and indicate whether they are open, closed, covered, capped, buried or unreclaimed. Indicate approximate size, shape and extent, including description of any reclamation caps. Note condition of all caps.

Observed reclamation work and status:

Adits

None

Waste Piles

Collection of approximately 10 small waste pile mounds, each 6' diameter x 2.5' h, fine yellow-brown material

Pits

None

Shafts

None

Other Debris and Mine Features

2 reclamation areas: $1 - 200' \times 400'$ tiered with berms in southern portion of site; $2 - 150' \times 750'$ tiered with berms, drainage below, in northern portion of site

Part IV

Site observations and Environs

Observed Structures: list number of and describe human habitation status of structures at the following distances from mine:

0 to 200 feet: None

200 feet to 0.25 mile: None

Observed Public or commercial structure: list and describe all schools, clinics, Chapter Houses, places of business and any other structure used by members of the community at the following distances:

0 to 200 feet: None

200 feet to 0.25 mile: None

Levels measured around the perimeter(s) of the identified structure(s):

None

Observed water sources: list the number and type of wells and surface water sources that are potentially used for human consumption at the following distances from the mine:

0 to 0.25 miles: None

0.25 miles to 4 miles: Little Colorado River Basin approximately 0.5 mi E of the site 137; approximately 1 mi E of sites 138 and 139; approximately 1.5 mi E of site 140

Sensitive environments: note and describe all sensitive environments located within visible range of the mine site, including: wetlands, endangered species, habitats and approximate locations of sites that may be under protection of the government of the Navajo Nation.

None

Known Site History: include information from interviews with Chapter officials and residents. Note information on mine ownership, type of mining operation, period of operation, known amount of production, and any other information as provided.

Charles Huskon No. 3 mine claim consists of 4 separate mine sites (#'s 137, 138, 139, 140) with a total combined area of 461,836.98 m². The mine claim was identified as being operational from 1953 to 1961. Historical documents showed the operator of the mine as the Arrowhead Uranium Corporation from 1953 to 1954, and the Rare Metals Corporation from 1956 to 1961. While operational, the mine had a total reported production volume of 27,249 tons. No other historical information or any additional ownership / lease information was identified in the EPA/AUM database.

Part V Response Action Summary

Summary of Evaluation Factors:

Accessibility:

Was the mine easily accessible to potential human activity? Yes

Radiological Measurements:

Were any gamma radiation measurements collected at the mine greater than two times the site-specific background levels?

Yes

Waste Piles:

Were any unreclaimed waste piles observed at the mine with gamma radiation measurements greater than two times the site-specific background levels? Yes

Structures:

Were any structures observed within 200 feet of the mine?

No

Potential Drinking Water Sources:

Were any potential drinking water sources observed within 4 miles of the mine? Yes

Reclamation:

Was the mine reported to be previously reclaimed, or did the mine appear to be reclaimed?

Yes (reclamation caps at sites 137 and 140)

Part VI Photos



Photo 1. Charles Huskon No. 3, Site #137



Photo 2. Charles Huskon No. 3, Site #137



Photo 3. Charles Huskon No. 3, Site #137, reclamation berms



Photo 4. Charles Huskon No. 3, Site #137, reclamation berms



Photo 5. Charles Huskon No. 3, Site #137, gully with waste rock



Photo 6. Charles Huskon No. 3, Site #138




Photo 7. Charles Huskon No. 3, Site #138, waste piles and exposed material



Photo 8. Charles Huskon No. 3, Site #138



Photo 9. Charles Huskon No. 3, Site #139



Photo 10. Charles Huskon No. 3, Site #139, waste pile



Photo 11. Charles Huskon No. 3, Site #139, waste pile



Photo 12. Charles Huskon No. 3, Site #140



Photo 13. Charles Huskon No. 3, Site #140, reclamation berms



Photo 14. Charles Huskon No. 3, Site #140, reclamation berms

Part VII Contacts Reports and Information

Name: <u>Stanley Edison (928) 871-6861</u>

Eugene Esplain (928) 871-7331

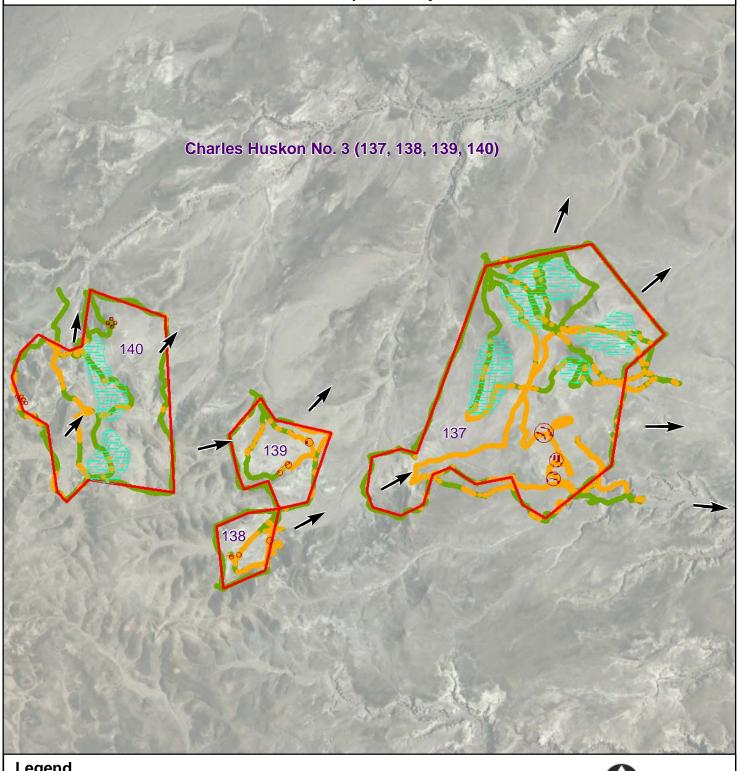
Title or official role (if any): Navajo EPA Superfund Program

Address: PO Box 2946, Window Rock, AZ 86515

Information provided: <u>Lead Regulatory Agency</u>

Name:			
Title or official role (if any):			
Address:			
Telephone number:	-		
Information provided:	-		
Name:			
Title or official role (if any):	_		
Telephone number:	-		
Information provided:			
Name:	_		
Title or official role (if any):	-		
Telephone number:	-		
Information provided:	-		

Figure 1 - Gamma Radiation Measurements, Above Two Times Background Charles Huskon No. 3 (137, 138, 139, 140) **Cameron Chapter, Navajo Nation**



Gamma Radiation Measurements

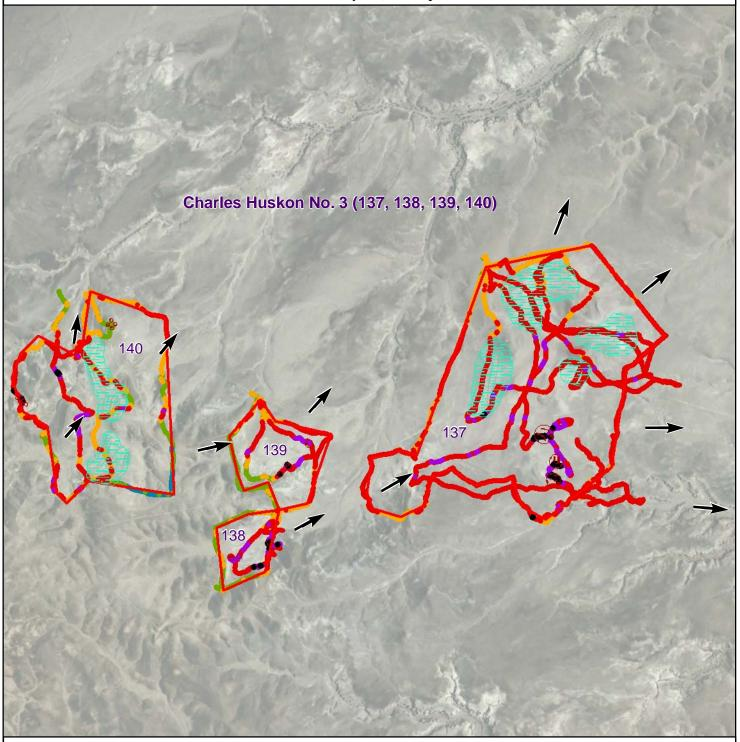
- < 2X Backgound
- > 2X Background

Gamma survey conducted 11/2010 Measured as counts per minute (cpm)





Figure 2 - Gamma Radiation Measurements Charles Huskon No. 3 (137, 138, 139, 140) Cameron Chapter, Navajo Nation



Gamma Radiation Measurements

- 0 10,000
- 10,000 15,000
- 15,000 20,000
- 20,000 50,000
- 50,000 100,000
- > 100,000

Average background 12,921 cpm



Gamma survey conducted 11/2010 Measured as counts per minute (cpm)



Figure 3 - Gamma Radiation Measurements, Above Two Times Background
Charles Huskon No. 3 (137)
Cameron Chapter, Navajo Nation

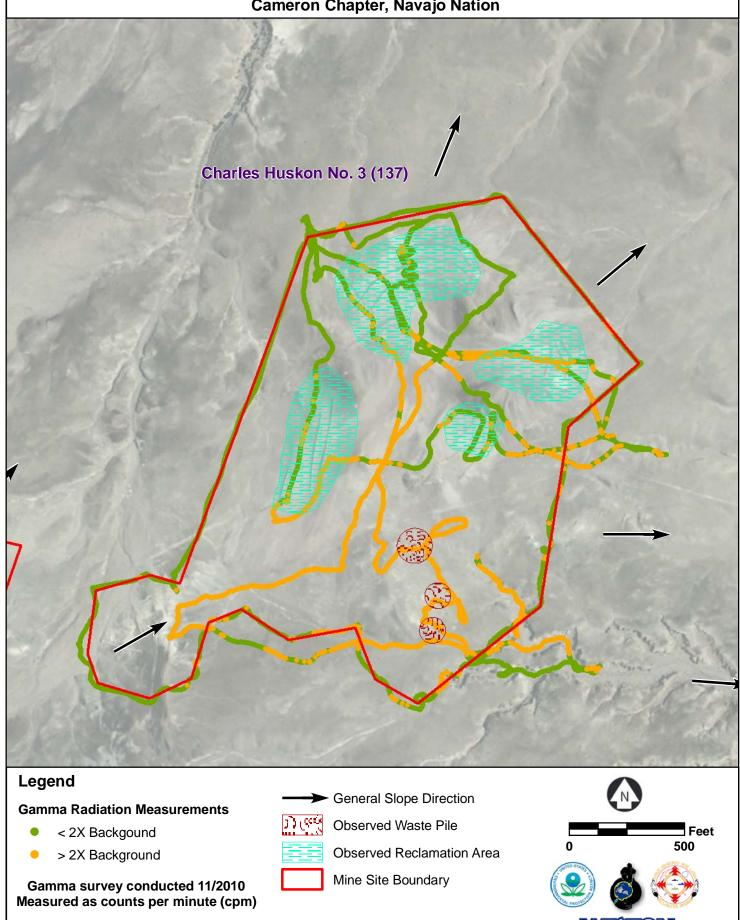
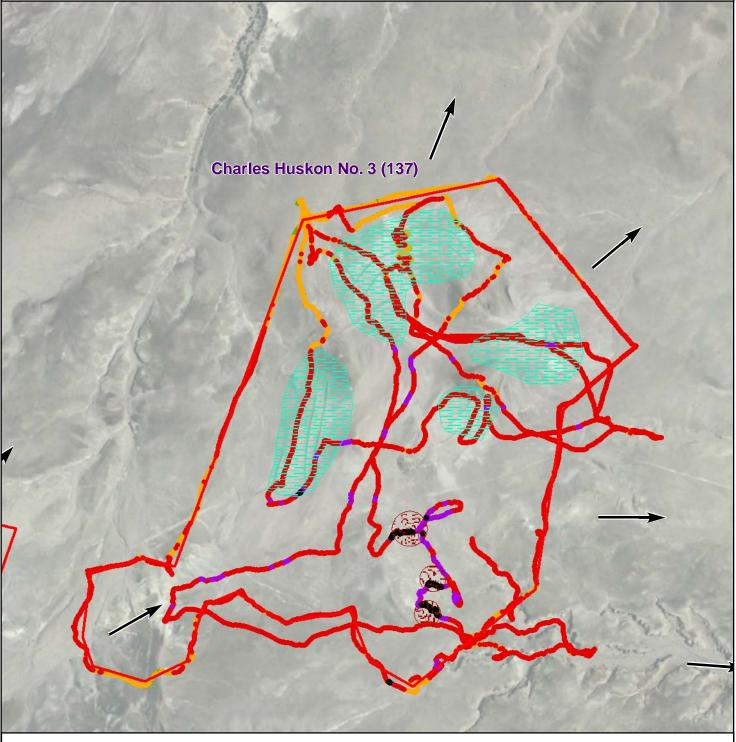
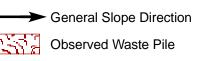


Figure 4 - Gamma Radiation Measurements Charles Huskon No. 3 (137) Cameron Chapter, Navajo Nation



Gamma Radiation Measurements

- 0 10,000
- 10,000 15,000
- 15,000 20,000
- 20,000 50,000
- 50,000 100,000
- > 100,000

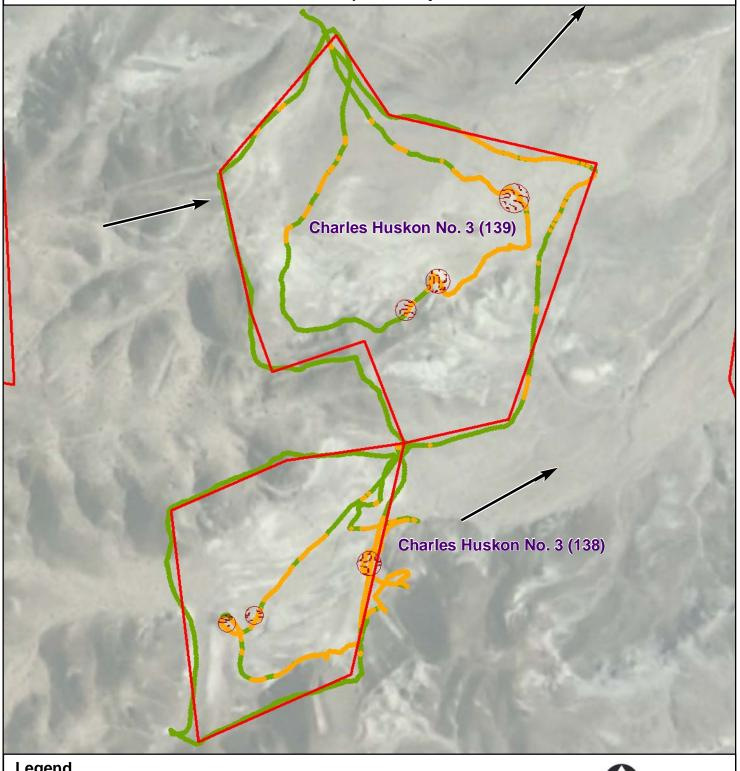




Gamma survey conducted 11/2010 Measured as counts per minute (cpm)



Figure 5 - Gamma Radiation Measurements, Above Two Times Background **Charles Huskon No. 3 (138, 139) Cameron Chapter, Navajo Nation**



Gamma Radiation Measurements

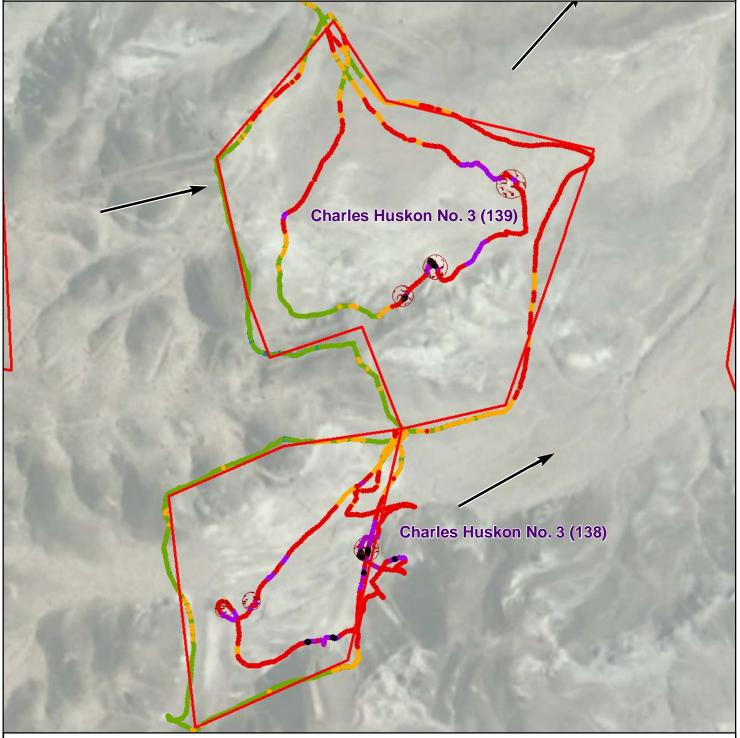
- < 2X Backgound
- > 2X Background

Gamma survey conducted 11/2010 Measured as counts per minute (cpm)



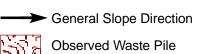


Figure 6 - Gamma Radiation Measurements Charles Huskon No. 3 (138, 139) Cameron Chapter, Navajo Nation



Gamma Radiation Measurements

- 0 10,000
- 10,000 15,000
- 15,000 20,000
- 20,000 50,000
- 50,000 100,000
- > 100,000





Observed Reclamation Area

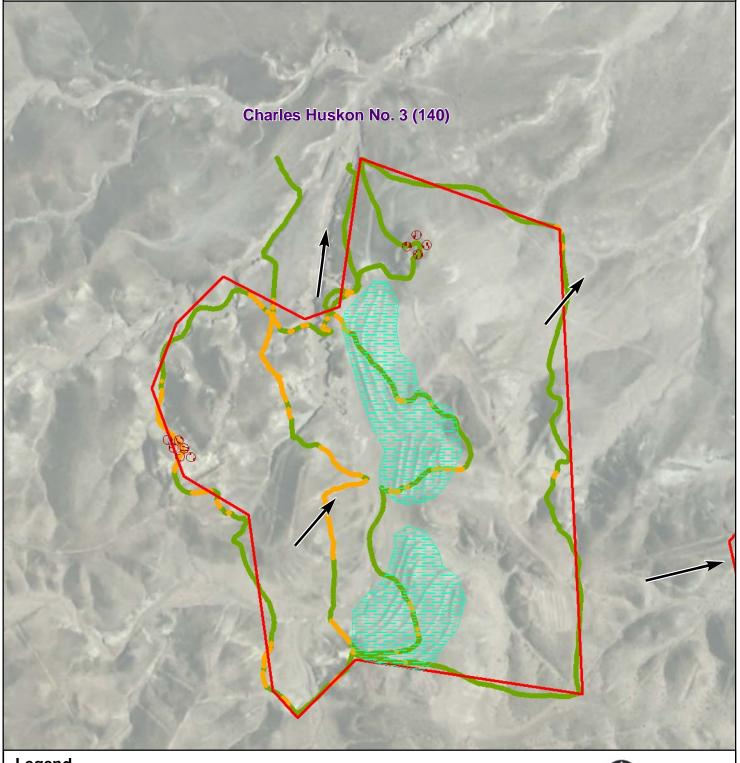


Mine Site Boundary

Gamma survey conducted 11/2010 Measured as counts per minute (cpm)



Figure 7 - Gamma Radiation Measurements, Above Two Times Background
Charles Huskon No. 3 (140)
Cameron Chapter, Navajo Nation



Gamma Radiation Measurements

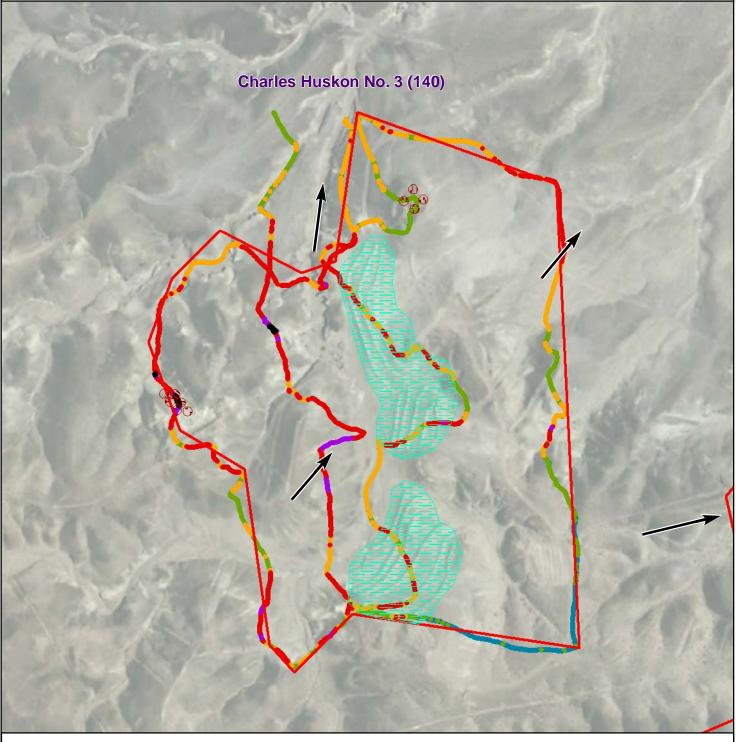
- < 2X Backgound</p>
- > 2X Background

Gamma survey conducted 11/2010 Measured as counts per minute (cpm)





Figure 8 - Gamma Radiation Measurements Charles Huskon No. 3 (140) Cameron Chapter, Navajo Nation



Gamma Radiation Measurements

- 0 10,000
- 10,000 15,000
- 15,000 20,000
- 20,000 50,000
- 50,000 100,000
- > 100,000





Observed Reclamation Area



Mine Site Boundary

Observed Waste Pile

Gamma survey conducted 11/2010 Measured as counts per minute (cpm)

