Navajo Abandoned Uranium Mine

Site Screen Report

This form is for use at the site of abandoned uranium mines (AUM) located on Navajo Nation lands. Applicable sites include all mine and mine features that have or have not undergone reclamation by the Navajo Abandoned Mine Lands Reclamation Program, including features, adits, pits and waste piles. Applicable sites also include all AUM sites listed in the USEPA CERCLIS database, all sites listed in the 2008 AUM GIS Report issued by USACOE and USEPA, all AUM sites on allotment lands associated with the Navajo Nation, and any and all AUM sites not listed in any database located on Navajo lands. Reconnaissance of any sites located on lands adjacent to Navajo lands that may be impacting Navajo lands will need to be coordinated with the authorities appropriate to those lands.

The purpose of the form is to ascertain the status and location of the identified AUM site, and record all immediate site information associated with the mine site. Decisions and recommendations on what additional steps are needed will be provided on a separate document.

Jackpot No. 5 AUM Site

Navajo AUM Western Region

Prepared by:

Weston Solutions, Inc.

Contract: W91238-06-F-0083

12767.063.599.1111

January 2011

Part I **Site Identification, Location and Status** Site Names and ID numbers as applicable Mine ID: 146 Map ID: W105 **CERCLIS:** NNN000909074 Navajo Abandoned Mine Land Reclamation Program: NA-0187 Local name / Aliases: Jackpot #5 **Chapter and local area:** Coalmine Mesa Chapter County: Coconino State: Arizona **Lat/Long:** 35.7168857256 N / -111.294395339 W **Nearby road and highway:** Indian Route 6730 Local Post Office: Cameron, AZ Surface Land Status: check one or more and provide ownership and contact information below **Tribal Trust Land Public lands Private Tribal Fee Land Bureau of Land Mgmt Allotment** State Fee land **Subsurface Mineral Rights:** No information on subsurface mineral rights ownership was found in the EPA/AUM Database. Claim and operator information: The mine site surface land status is classified as Tribal Trust Land. Historical documents showed the operator of the mine as Harbough and Chinn from 1956 to 1957. No additional ownership / lease information was identified in the EPA/AUM database. Number of residential structures within 200 feet of mine: None

Estimated volume of mine waste onsite: None

Part II Summary of radiological readings

Highest gamma radiation measurement:

14,503 counts per minute (cpm)

Describe any other radiological measurements:

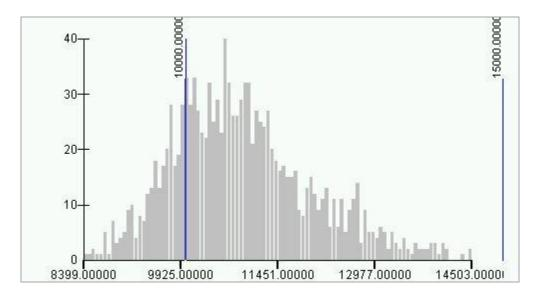
A total of 1,230 gamma radiation measurements were collected from the mine site, ranging from 8,399 cpm to 14,503 cpm. The measurements collected at the reclamation cap were found at a maximum level of approximately 15,000 cpm. The measurements are represented in Figures 1 and 2.

Background Readings: 9,980 cpm

Background Average: 9,980 cpm

Distribution Chart and Statistics:

The following chart and statistics were generated by ESRI ArcGIS 9.3.1, and show the general distribution of the site gamma radiation measurements. The horizontal X axis represents the gamma radiation reading levels in cpm (lowest levels to the left). The vertical Y axis represents the frequency of each gamma radiation level.



 Count:
 1230

 Minimum:
 8399,00000

 Maximum:
 14503,00000

 Sum:
 13390807,00000

 Mean:
 10886,83496

 Median:
 10754,50000

 Standard Deviation:
 1097,54136

Part III Status of Reclamation and Mine Waste

The following information was obtained from the Navajo Abandoned Mine Land Reclamation Program (NAMLRP) Point Features Database:

NAMLRP Status of the mine site: Reclaimed: Yes Waste Pile onsite: No

NAMLRP Project Number: NA-0187

NAMLRP Mine features: 1 Rim Strip / Pit

The following information was obtained from field observations collected during the 2010 site screening:

Provide description and status of all mine sites and features at site. Include all waste piles, adits, pits and other features, and indicate whether they are open, closed, covered, capped, buried or unreclaimed. Indicate approximate size, shape and extent, including description of any reclamation caps. Note condition of all caps.

Observed	recl	lamation	work	and	status:

Adits

None

Waste Piles

None

Pits

None

Shafts

None

Other Debris and Mine Features

Large reclamation cap beneath what appeared to be old workings, grey granular material, 450' x 200'

Part IV

Site observations and Environs

Observed Structures: list number of and describe human habitation status of structures at the following distances from mine:

0 to 200 feet: None

200 feet to 0.25 mile: None

Observed Public or commercial structure: list and describe all schools, clinics, Chapter Houses, places of business and any other structure used by members of the community at the following distances:

0 to 200 feet: None

200 feet to 0.25 mile: None

Levels measured around the perimeter(s) of the identified structure(s):

None

Observed water sources: list the number and type of wells and surface water sources that are potentially used for human consumption at the following distances from the mine:

0 to 0.25 miles: None

0.25 miles to 4 miles: Little Colorado River Basin approximately 1 mi W of the site.

Sensitive environments: note and describe all sensitive environments located within visible range of the mine site, including: wetlands, endangered species, habitats and approximate locations of sites that may be under protection of the government of the Navajo Nation.

None observed

Known Site History: include information from interviews with Chapter officials and residents. Note information on mine ownership, type of mining operation, period of operation, known amount of production, and any other information as provided.

Jackpot No. 5 mine consists of an area of 16,754.47 m². The mine was identified as being operational from 1956 to 1957. Historical documents showed the operator of the mine as Harbough and Chinn from 1956 to 1957. While operational, the mine had a total reported production volume of 77 tons. No other historical information or any additional ownership / lease information was identified in the EPA/AUM database.

Part V Response Action Summary

Summary of Evaluation Factors:

Accessibility:

Was the mine easily accessible to potential human activity? Yes

Radiological Measurements:

Were any gamma radiation measurements collected at the mine greater than two times the site-specific background levels?

No

Waste Piles:

Were any unreclaimed waste piles observed at the mine with gamma radiation measurements greater than two times the site-specific background levels? No

Structures:

Were any structures observed within 200 feet of the mine?

No

Potential Drinking Water Sources:

Were any potential drinking water sources observed within 4 miles of the mine? Yes

Reclamation:

Was the mine reported to be previously reclaimed, or did the mine appear to be reclaimed?

Yes (large reclamation cap)

Part VI Photos



Photo 1. Jackpot No. 5 mine site



Photo 2. Jackpot No. 5 mine site, reclamation cap area



Photo 3. Jackpot No. 5 mine site, discolored soil immediately N of the site

Part VII Contacts Reports and Information

Name: Stanley Edison (928) 871-6861

Eugene Esplain (928) 871-7331

Title or official role (if any): Navajo EPA Superfund Program

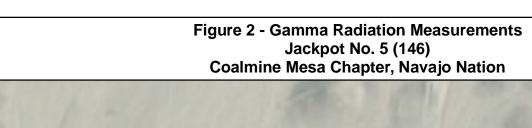
Address: PO Box 2946, Window Rock, AZ 86515

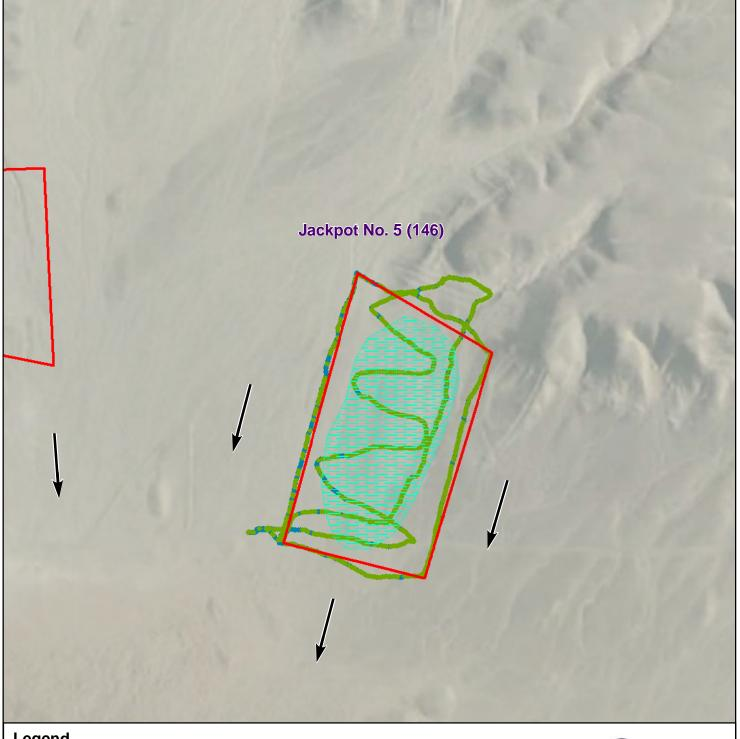
Information provided: Lead Regulatory Agency

Name:	-
Title or official role (if any):	
Address:	
Telephone number:	-
Information provided:	_
Name:	-
Title or official role (if any):	_
Telephone number:	-
Information provided:	
	-
Name:	_
Title or official role (if any):	_
Telephone number:	-
Information provided:	

Figure 1 - Gamma Radiation Measurements, Above Two Times Background **Jackpot No. 5 (146) Coalmine Mesa Chapter, Navajo Nation Jackpot No. 5 (146)** Legend General Slope Direction **Gamma Radiation Measurements** Observed Reclamation Area < 2X Backgound Feet Mine Site Boundary > 2X Background Gamma survey conducted 11/2010 Measured as counts per minute (cpm)

Average background 9,980 cpm

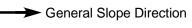




Legend

Gamma Radiation Measurements

- 0 10,000
- 10,000 15,000
- 15,000 20,000
- 20,000 50,000
- 50,000 100,000
- > 100,000





Mine Site Boundary

Gamma survey conducted 11/2010 Measured as counts per minute (cpm)

Average background 9,980 cpm

