# Navajo Abandoned Uranium Mine

# **Site Screen Report**

This form is for use at the site of abandoned uranium mines (AUM) located on Navajo Nation lands. Applicable sites include all mine and mine features that have or have not undergone reclamation by the Navajo Abandoned Mine Lands Reclamation Program, including features, adits, pits and waste piles. Applicable sites also include all AUM sites listed in the USEPA CERCLIS database, all sites listed in the 2008 AUM GIS Report issued by USACOE and USEPA, all AUM sites on allotment lands associated with the Navajo Nation, and any and all AUM sites not listed in any database located on Navajo lands. Reconnaissance of any sites located on lands adjacent to Navajo lands that may be impacting Navajo lands will need to be coordinated with the authorities appropriate to those lands.

The purpose of the form is to ascertain the status and location of the identified AUM site, and record all immediate site information associated with the mine site. Decisions and recommendations on what additional steps are needed will be provided on a separate document.

## A & B No. 2 AUM Site

Navajo AUM Western Region

Prepared by:

Weston Solutions, Inc.

Contract: W91238-06-F-0083

12767.063.599.1111

January 2011

## Part I **Site Identification, Location and Status** Site Names and ID numbers as applicable Mine ID: 175 Map ID: W56 **CERCLIS:** AZN000908814 Navajo Abandoned Mine Land Reclamation Program: NA-0108 Local name / Aliases: A & B #2 **Chapter and local area:** Cameron Chapter County: Coconino State: Arizona **Lat/Long:** 35.8393003282 N / -111.445669162 W Nearby road and highway: Highway 89 Local Post Office: Cameron, AZ Surface Land Status: check one or more and provide ownership and contact information below **Tribal Trust Land Public lands Private Tribal Fee Land Bureau of Land Mgmt Allotment** State Fee land **Subsurface Mineral Rights:** No information on subsurface mineral rights ownership was found in the EPA/AUM Database.

## Claim and operator information:

The mine site surface land status is classified as Tribal Trust Land. Historical documents showed the operator of the mine as the A & B Mining Corporation in 1954. No additional ownership / lease information was identified in the EPA/AUM database.

Number of residential structures within 200 feet of mine: None

**Estimated volume of mine waste onsite:** None

## Part II Summary of radiological readings

#### **Highest gamma radiation measurement:**

912,733 counts per minute (cpm)

#### Describe any other radiological measurements:

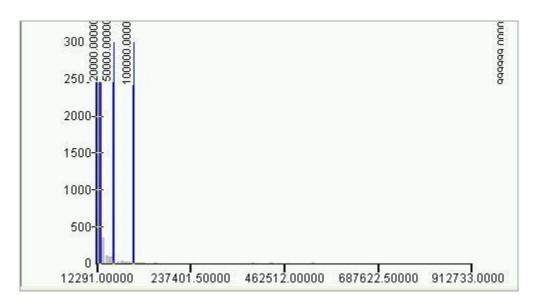
A total of 3,532 gamma radiation measurements were collected from the mine site, ranging from 12,291 cpm to 912,733 cpm. The measurements collected in the drainage channels were found at background levels, but along the sandstone bluff above the drainage at a maximum level of approximately 900,000 cpm. The measurements are represented in Figures 1 and 2.

**Background Readings:** 19,659 cpm; 17,715 cpm

Background Average: 18,687 cpm

#### **Distribution Chart and Statistics:**

The following chart and statistics were generated by ESRI ArcGIS 9.3.1, and show the general distribution of the site gamma radiation measurements. The horizontal X axis represents the gamma radiation reading levels in cpm (lowest levels to the left). The vertical Y axis represents the frequency of each gamma radiation level.



 Count:
 3532

 Minimum:
 12291.00000

 Maximum:
 912733.00000

 Sum:
 152209999.00000

 Mean:
 43094.56370

 Median:
 18824.00000

 Standard Deviation:
 99612.42726

#### Part III Status of Reclamation and Mine Waste

The following information was obtained from the Navajo Abandoned Mine Land Reclamation Program (NAMLRP) Point Features Database:

NAMLRP Status of the mine site: Reclaimed: Yes Waste Pile onsite: No

**NAMLRP Project Number:** NA-0108

**NAMLRP Mine features:** 1 Rim Strip / Pit

The following information was obtained from field observations collected during the 2010 site screening:

Provide description and status of all mine sites and features at site. Include all waste piles, adits, pits and other features, and indicate whether they are open, closed, covered, capped, buried or unreclaimed. Indicate approximate size, shape and extent, including description of any reclamation caps. Note condition of all caps.

Observed	reclamation	work and	ctatuc.
COUNCI VCU	i cciainauvii	wui K anu	Status.

#### **Adits**

None

#### **Waste Piles**

None

#### **Pits**

None

#### **Shafts**

None

## **Other Debris and Mine Features**

Channels/ravines drain majority of site to the west

#### **Part IV**

#### Site observations and Environs

Observed Structures: list number of and describe human habitation status of structures at the following distances from mine:

0 to 200 feet: None

200 feet to 0.25 mile:

Observed Public or commercial structure: list and describe all schools, clinics, Chapter Houses, places of business and any other structure used by members of the community at the following distances:

0 to 200 feet: None

200 feet to 0.25 mile: None

Levels measured around the perimeter(s) of the identified structure(s):

Not screened

Observed water sources: list the number and type of wells and surface water sources that are potentially used for human consumption at the following distances from the mine:

0 to 0.25 miles: None

**0.25 miles to 4 miles:** N Little Colorado River Basin approximately 3 mi N of the site

Sensitive environments: note and describe all sensitive environments located within visible range of the mine site, including: wetlands, endangered species, habitats and approximate locations of sites that may be under protection of the government of the Navajo Nation.

None observed

Known Site History: include information from interviews with Chapter officials and residents. Note information on mine ownership, type of mining operation, period of operation, known amount of production, and any other information as provided.

A & B No. 2 mine consists of an area of 101,498.83 m<sup>2</sup>. The mine was identified as being operational in 1954. Historical documents showed the operator of the mine as the A & B Mining Corporation in 1954. While operational, the mine had a total production volume of 122 tons. No other historical information or any additional ownership / lease information was identified in the EPA/AUM database.

## Part V Response Action Summary

## **Summary of Evaluation Factors:**

## Accessibility:

Was the mine easily accessible to potential human activity? Yes

## Radiological Measurements:

Were any gamma radiation measurements collected at the mine greater than two times the site-specific background levels?

Yes

#### Waste Piles:

Were any unreclaimed waste piles observed at the mine with gamma radiation measurements greater than two times the site-specific background levels? No

#### Structures:

Were any structures observed within 200 feet of the mine? No

## Potential Drinking Water Sources:

Were any potential drinking water sources observed within 4 miles of the mine? Yes

#### Reclamation:

Was the mine reported to be previously reclaimed, or did the mine appear to be reclaimed?

Yes

## Part VI Photos



Photo 1. A & B No. 2 mine site



Photo 2. A & B No. 2 mine site



Photo 3. A & B No. 2 mine site

Name:

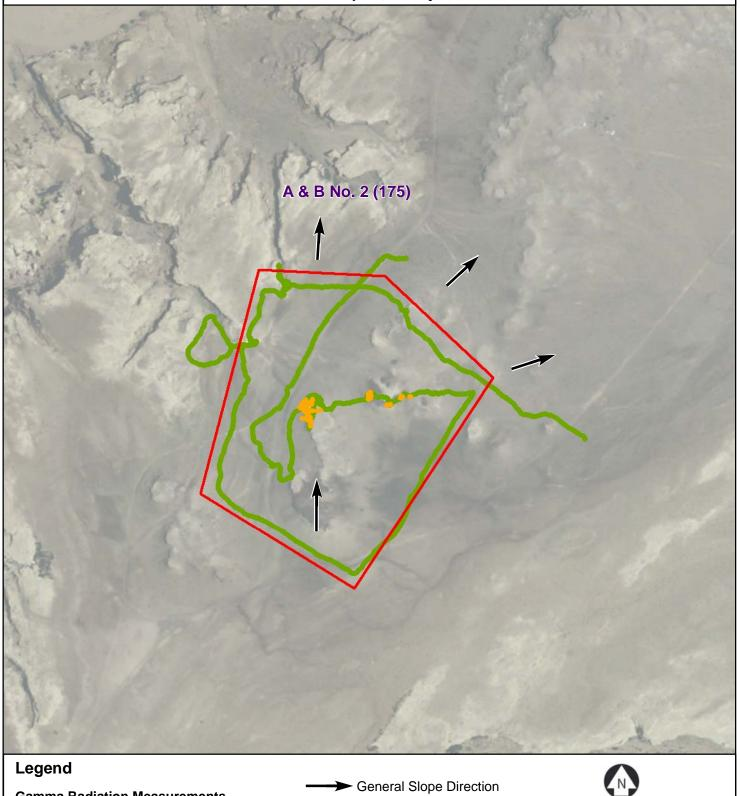
## Part VII Contacts Reports and Information

Stanley Edison (928) 871-6861

Eugene Esplain (928) 871-7331 Title or official role (if any) Navajo EPA Superfund Program Address\_\_\_PO Box 2946, Window Rock, AZ 86515 Information provided Lead Regulatory Agency Title or official role (if any) Address Telephone number\_\_\_\_\_ Information provided\_\_\_\_\_ Title or official role (if any) Telephone number\_\_\_\_\_ Information provided\_\_\_\_\_ Name Title or official role (if any) Telephone number

Information provided\_\_\_\_\_

Figure 1 - Gamma Radiation Measurements, Above Two Times Background A & B No. 2 (175) Cameron Chapter, Navajo Nation



**Gamma Radiation Measurements** 

- < 2X Backgound
- > 2X Background

Gamma survey conducted 11/2010 Measured as counts per minute (cpm)

Average background 18,687 cpm

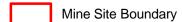
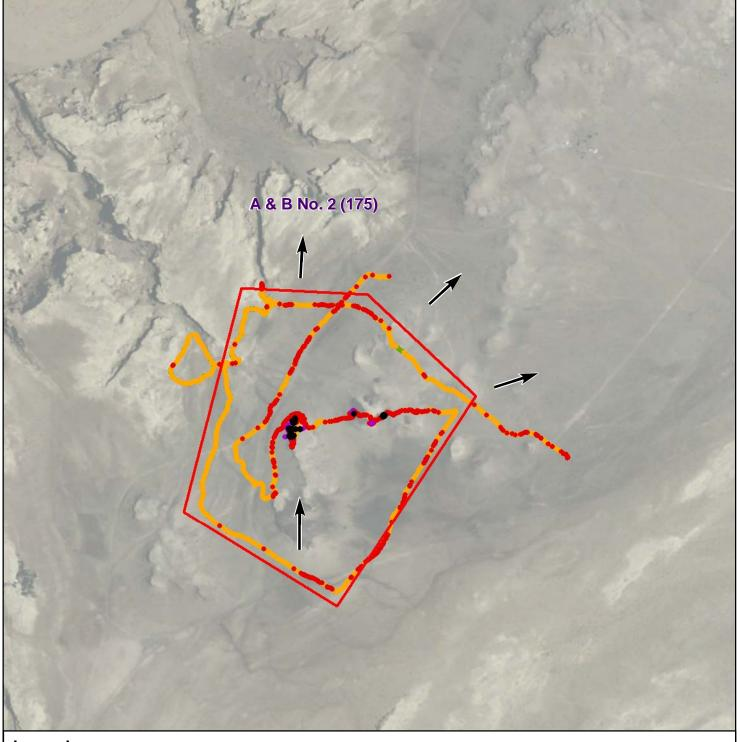




Figure 2 - Gamma Radiation Measurements A & B No. 2 (175) Cameron Chapter, Navajo Nation



## Legend

## **Gamma Radiation Measurements**

- 0 10,000
- 10,000 15,000
- 15,000 20,000
- 20,000 50,000
- 50,000 100,000
- > 100,000





Gamma survey conducted 11/2010 Measured as counts per minute (cpm)

Average background 18,687 cpm

