# Navajo Abandoned Uranium Mine

# Site Screen Report

This form is for use at the site of abandoned uranium mines (AUM) located on Navajo Nation lands. Applicable sites include all mine and mine features that have or have not undergone reclamation by the Navajo Abandoned Mine Lands Reclamation Program, including features, adits, pits and waste piles. Applicable sites also include all AUM sites listed in the USEPA CERCLIS database, all sites listed in the 2008 AUM GIS Report issued by USACOE and USEPA, all AUM sites on allotment lands associated with the Navajo Nation, and any and all AUM sites not listed in any database located on Navajo lands. Reconnaissance of any sites located on lands adjacent to Navajo lands that may be impacting Navajo lands will need to be coordinated with the authorities appropriate to those lands.

The purpose of the form is to ascertain the status and location of the identified AUM site, and record all immediate site information associated with the mine site. Decisions and recommendations on what additional steps are needed will be provided on a separate document.

Mine Name: **Earl Huskon No. 3**Mine ID: **177** 

Navajo AUM Western Region

Prepared by:

Weston Solutions, Inc.

Contract: W91238-06-F-0083

20074.063.017.0020

August 2011

## Part I **Site Identification, Location and Status** Site Names and ID numbers as applicable **Mine ID:** 177 Map ID: W9 **CERCLIS:** NNN000909227 Navajo Abandoned Mine Land Reclamation Program: NA-0103a **Local name / Aliases:** Earl Huskon #3 **Chapter and local area:** Bodaway / Gap **County:** Coconino **State:** Arizona Lat/Long: 36.1229292002 N / -111.424204214 W Nearby road and highway: US-89 **Local Post Office:** Tuba City, AZ Surface Land Status: check one or more and provide ownership and contact information below **Tribal Trust Land Public lands Private Tribal Fee Land Bureau of Land Mgmt Allotment** Fee land State **Subsurface Mineral Rights:** No information on subsurface mineral rights ownership was found in the EPA/AUM Database.

#### **Claim and operator information:**

The mine surface land status is classified as Tribal Trust Land. Historical documents identified the operator of the mine as A & B Mining Corporation from 1954 to 1955. No additional historical ownership / lease information was identified in the EPA / AUM database.

Number of residential structures within 200 feet of mine: None

#### Part II Summary of Radiological Readings

**Mine ID: 177** 

**Highest gamma radiation measurement:** 207,171 counts per minute (cpm)

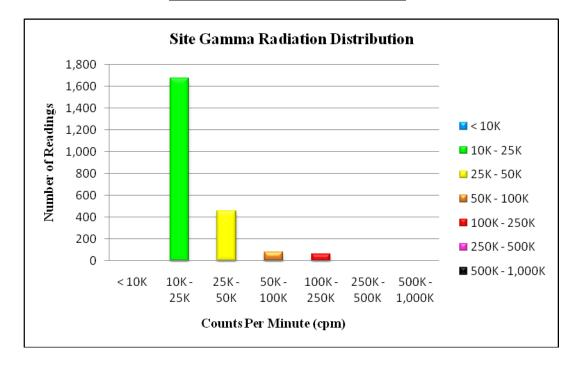
**Background Average:** 18,938 cpm **Two Times Background:** 37,876 cpm

### Describe any other radiological measurements:

A total of 2,277 gamma radiation measurements were collected from the mine site, ranging from 13,702 cpm to 207,171 cpm. Measurements collected in the vicinity of the workings were found at a maximum level of approximately 20,000 cpm. The measurements are represented in Figures 1 and 2.

#### **Distribution Chart and Statistics:**

<b>Site Gamma Radiation Statistics</b>	
Number of Readings	2,277
Minimum (cpm)	13,702
Maximum (cpm)	207,171
Mean (cpm)	27,854
Median (cpm)	20,485
Standard Deviation	25,603



#### Part III Status of Reclamation and Mine Waste

**Mine ID: 177** 

The following information was obtained from the Navajo Abandoned Mine Land Reclamation Program (NAMLRP) Point Features Database:

NAMLRP Status of the mine site: Reclaimed: Yes Waste Pile onsite: No

NAMLRP Project Number: NA-0103a

**NAMLRP Mine features:** None

The following information was obtained from field observations collected during the 2011 site screening:

Provide description and status of all mine sites and features at site. Include all waste piles, adits, pits and other features, and indicate whether they are open, closed, covered, capped, buried or unreclaimed. Indicate approximate size, shape and extent, including description of any reclamation caps. Note condition of all caps.

#### Observed reclamation work and status:

#### **Adits:**

None observed

#### **Waste Piles:**

None observed

#### Pits:

None observed

#### **Shafts:**

None observed

#### **Other Debris and Mine Features:**

Worked area consisting of parallel rows of disturbed subsurface rock

#### Part IV Site Observations and Environs

Observed Residential Structures (number and human habitation status of structures at the following distances from the mine site):

0 to 200 feet: None observed

**200 feet to 0.25 mile:** None observed

Observed Public or Commercial Structures (schools, clinics, Chapter Houses, places of business and any other structures used by members of the community at the following distances from the mine site):

0 to 200 feet: None observed

**200 feet to 0.25 mile:** None observed

Levels measured around the perimeter(s) of the identified structure(s):

None

Observed Water Sources (number and type of wells and surface water sources that are potentially used for human consumption at the following distances from the mine site):

0 to 0.25 miles: None observed

**0.25 miles to 4 miles:** None observed

Sensitive Environments (all sensitive environments located within visible range of the mine site, including: wetlands, endangered species, habitats and approximate locations of sites that may be under protection of the government of the Navajo Nation):

The site in located within a wash area which may contain seasonal tributaries to the Little Colorado River

Known Site History (information from interviews with Chapter officials and residents and database review, includes: mine ownership, type of mining operation, period of operation, known amount of production, and any other information provided):

The Earl Huskon No. 3 mine claim consists of an area of 48,647.41 m<sup>2</sup>. The mine was identified as being operational from 1954 to 1955. While operational, the mine had a total reported production volume of 1,835 tons. The mine surface land status is classified as Tribal Trust Land. Historical documents identified the operator of the mine as A & B Mining Corporation from 1954 to 1955. No additional historical ownership / lease information was identified in the EPA / AUM database.

#### Part V Response Action Summary

#### **Summary of Evaluation Factors:**

#### Accessibility:

Was the mine easily accessible to potential human activity?

Yes

#### Radiological Measurements:

Were any gamma radiation measurements collected at the mine greater than two times the site-specific background levels?

Yes

#### Waste Piles:

Were any unreclaimed waste piles observed at the mine with gamma radiation measurements greater than two times the site-specific background levels? No

#### Structures:

Were any structures observed within 200 feet of the mine?

No

#### Potential Drinking Water Sources:

Were any potential drinking water sources observed within 4 miles of the mine? No

#### Reclamation:

Was the mine reported to be previously reclaimed, or did the mine appear to be reclaimed?

Yes

### Part VI Photos



**Photo 1:** Mine Site #177; Possible workings



**Photo 2:** Mine Site #177; Possible workings



Photo 3: Mine Site #177; Road area

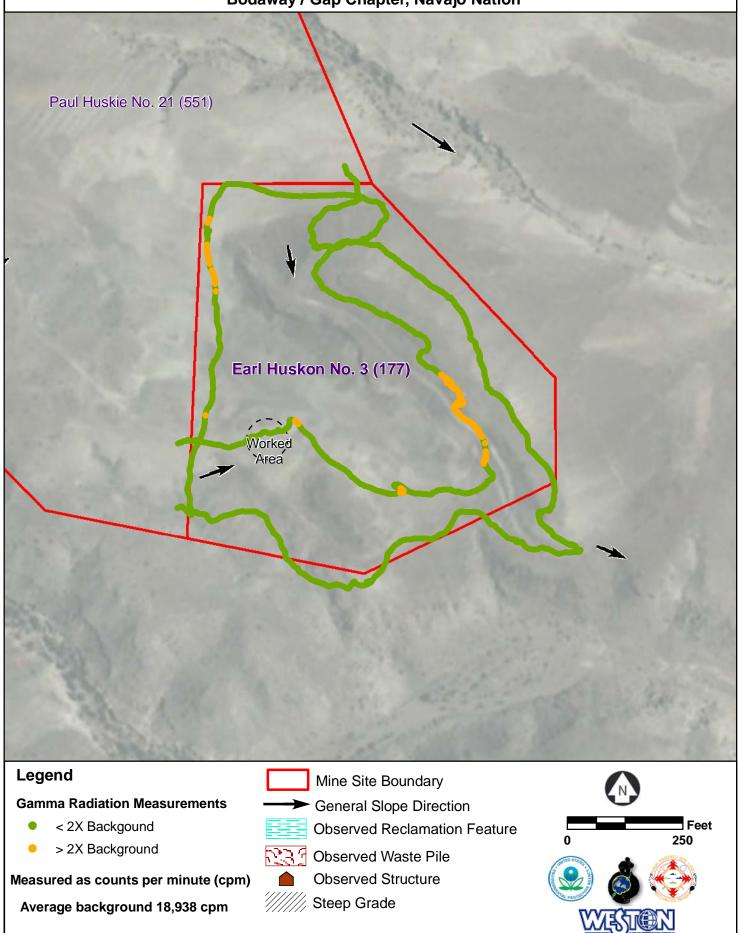


**Photo 4:** Mine Site #177; Road area

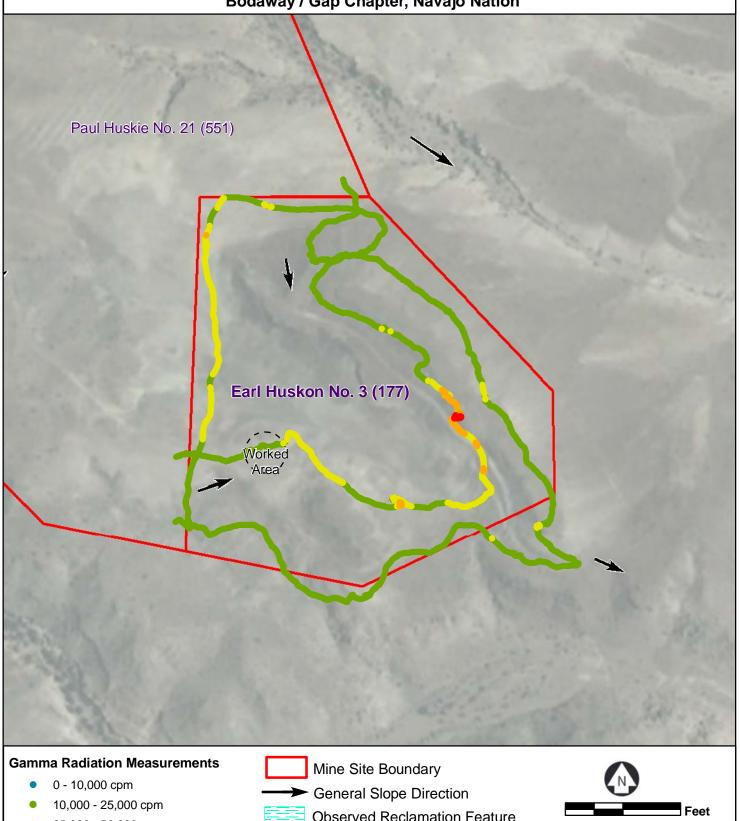
## Part VII Contacts Reports and Information

Name:	Eugene Esplain
Title or official role (if any):	Navajo EPA Superfund Program
Telephone number:	(928) 871-7331
Address:	PO Box 2946, Window Rock, AZ 86515
Information provided:	Lead Regulatory Agency
Name:	
Title or official role (if any):	
Telephone number:	
Address:	
Information provided:	
Name:	
Title or official role (if any):	
Telephone number:	
Address:	
Information provided:	

Figure 1 - Gamma Radiation Measurements, Above Two Times Background
Earl Huskon No. 3 (177)
Bodaway / Gap Chapter, Navajo Nation



**Figure 2 - Gamma Radiation Measurements** Earl Huskon No. 3 (177) **Bodaway / Gap Chapter, Navajo Nation** 



- 25,000 50,000 cpm
- 50,000 100,000 cpm
- 100,000 250,000 cpm
- 250,000 500,000 cpm
- 500,000 1,000,000 cpm

Observed Reclamation Feature

Observed Waste Pile

**Observed Structure** 

Steep Grade

Measured as counts per minute (cpm) Average background 18,938 cpm









