Navajo Abandoned Uranium Mine

Site Screen Report

This form is for use at the site of abandoned uranium mines (AUM) located on Navajo Nation lands. Applicable sites include all mine and mine features that have or have not undergone reclamation by the Navajo Abandoned Mine Lands Reclamation Program, including features, adits, pits and waste piles. Applicable sites also include all AUM sites listed in the USEPA CERCLIS database, all sites listed in the 2008 AUM GIS Report issued by USACOE and USEPA, all AUM sites on allotment lands associated with the Navajo Nation, and any and all AUM sites not listed in any database located on Navajo lands. Reconnaissance of any sites located on lands adjacent to Navajo lands that may be impacting Navajo lands will need to be coordinated with the authorities appropriate to those lands.

The purpose of the form is to ascertain the status and location of the identified AUM site, and record all immediate site information associated with the mine site. Decisions and recommendations on what additional steps are needed will be provided on a separate document.

NA-0424 AUM Site

Navajo AUM Northern Region

Prepared by:

Weston Solutions, Inc.

Contract: W91238-06-F-0083

12767.063.496.1111

August 2010

Part I **Site Identification, Location and Status** Site Names and ID numbers as applicable Mine ID: 277 Map ID: N65 **CERCLIS:** NNN000909003 Navajo Abandoned Mine Land Reclamation Program: NA-0424 Local name / Aliases: None **Chapter and local area:** Beclabito Chapter **County:** San Juan State: Utah **Lat/Long:** 36.840686315 N / -109.015042945 W **Nearby road and highway:** Highway 64 **Local Post Office:** Beclabito, AZ Surface Land Status: check one or more and provide ownership and contact information below **Tribal Trust Land Public lands Private Tribal Fee Land Bureau of Land Mgmt Allotment** State Fee land **Subsurface Mineral Rights:** No information on subsurface mineral rights ownership was found in the EPA/AUM Database. **Claim and operator information:** The mine site surface land status is classified as Tribal Trust Land. No other historical ownership / lease information was identified in the EPA/AUM database. Number of residential structures within 200 feet of mine: None

Estimated volume of mine waste onsite: None

Part II Summary of radiological readings

Highest gamma radiation measurement:

11,892 counts per minute (cpm)

Describe any other radiological measurements:

A total of 612 gamma radiation measurements were collected from the mine site, ranging from 6,916 cpm to 11,892 cpm. The measurements are represented in Figures 1 and 2.

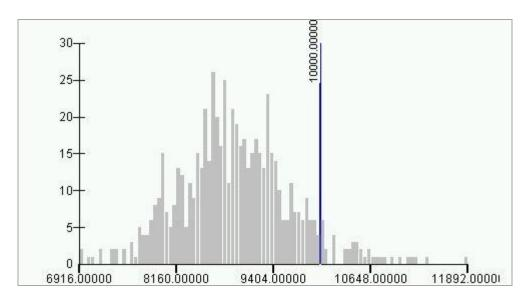
Background Locations

Average background = 9,861 cpm

#1 9,861 cpm

Distribution Chart and Statistics:

The following chart and statistics were generated by ESRI ArcGIS 9.3.1, and show the general distribution of the site gamma radiation measurements. The horizontal X axis represents the gamma radiation reading levels in cpm (lowest levels to the left). The vertical Y axis represents the frequency of each gamma radiation level.



 Count:
 612

 Minimum:
 6916,00000

 Maximum:
 11892,00000

 Sum:
 5453062,00000

 Mean:
 8910,23203

 Median:
 8873,50000

 Standard Deviation:
 719,78038

Part III Status of Reclamation and Mine Waste

The following information was obtained from the Navajo Abandoned Mine Land Reclamation Program (NAMLRP) Point Features Database:

NAMLRP Status of the mine site: Reclaimed: Yes Waste Pile onsite: No

NAMLRP Project Number: NA-0424

NAMLRP Mine features: 1 Prospect

The following information was obtained from field observations collected during the 2010 site screening:

Provide description and status of all mine sites and features at site. Include all waste piles, adits, pits and other features, and indicate whether they are open, closed, covered, capped, buried or unreclaimed. Indicate approximate size, shape and extent, including description of any reclamation caps. Note condition of all caps.

of any reciamation caps. Note condition of an caps.
Observed reclamation work and status:
Adits None
Waste Piles None
Pits None

Shafts

None

Other Debris and Mine Features

None

Part IV

Site observations and Environs

Observed Structures: list number of and describe human habitation status of structures at the following distances from mine:

0 to 200 feet: None

200 feet to 0.25 mile: None

Observed Public or commercial structure: list and describe all schools, clinics, Chapter Houses, places of business and any other structure used by members of the community at the following distances:

0 to 200 feet: None

200 feet to 0.25 mile: Beclabito Day School is located approximately 0.25 miles northeast of site

Levels measured around the perimeter(s) of the identified structure(s):

Consistent with background levels

Observed water sources: list the number and type of wells and surface water sources that are potentially used for human consumption at the following distances from the mine:

0 to 0.25 miles: None

0.25 miles to 4 miles: Large well located in wash beneath Beclabito Day School

Sensitive environments: note and describe all sensitive environments located within visible range of the mine site, including: wetlands, endangered species, habitats and approximate locations of sites that may be under protection of the government of the Navajo Nation.

Possible wetlands in the drainage area located between the site and Beclabito Day School

Known Site History: include information from interviews with Chapter officials and residents. Note information on mine ownership, type of mining operation, period of operation, known amount of production, and any other information as provided.

NA-0424 mine consists of an area of 2,627.7 m². According to Beclabito Chapter House personnel, the site likely functioned as a transfer station. Site may be mistaken for NA-0420 (ID# 276). The mine was not identified as ever being operational. No other historical information or any additional ownership / lease information was identified in the EPA/AUM database.

Part V Response Action Summary

Site Name(s): NA-0424 **Chapter:** Beclabito

Decision Criteria

Is there an unreclaimed waste pile at the site? No

At what distance from the waste pile is the nearest residential structure located? None

At what distances from the waste pile are there potential drinking water sources? None

Is there a reclamation cap or sealed adit in place at the site? No

Is the cap/seal functionally intact? No

Is the cap/seal sufficiently degraded to create a concern about releases? No

At what distance from the cap/seal is the nearest domestic structure located? None

At what distance from the cap/seal is the nearest domestic drinking water source? None

Summary of emergency response factors

None

Summary hazard ranking system factors

None

Summary of reclamation factors

None

Part VI Photos



Photo 1. NA-0424 site



Photo 2. NA-0424 site, drainage north of site (looking east)

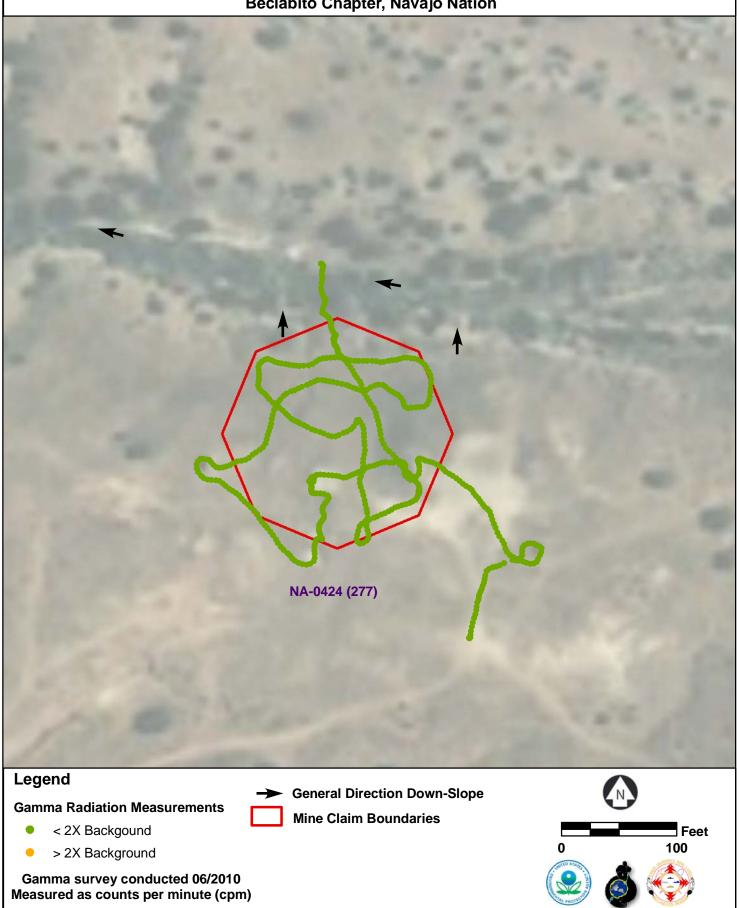


Photo 3. NA-0424 site, drainage north of site (looking west), towards Beclabito Day School

Part VII

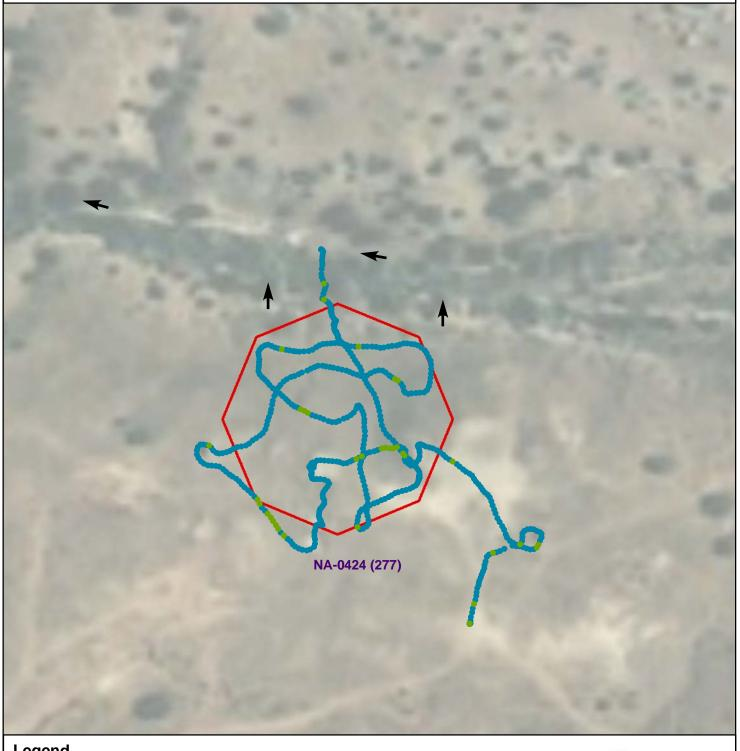
Contacts Reports and Information Name: Stanley Edison (928) 871-6861 Eugene Esplain (928) 871-7331 Title or official role (if any) Navajo EPA Superfund Program Address___PO Box 2946, Window Rock, AZ 86515 Information provided Lead Regulatory Agency Name: Albert Paul (928) 320-1142 (928) 656-3265 Title or official role (if any) Beclanito Chapter House Program Specialist Information provided Background information Name_____ Title or official role (if any) Telephone number_____ Information provided_____ Title or official role (if any) Telephone number Information provided_____

Figure 1 - Gamma Radiation Measurements, Above Two Times Background
NA-0424 (277)
Beclabito Chapter, Navajo Nation



Average background = 9,861 cpm

Figure 2 - Gamma Radiation Measurements NA-0424 (277) **Beclabito Chapter, Navajo Nation**



Legend

Gamma Radiation Measurements

- 0 10,000
- 10,000 15,000
- 15,000 20,000
- 20,000 50,000
- 50,000 100,000
- > 100,000

General Direction Down-Slope Mine Claim Boundaries

Gamma survey conducted 06/2010 Measured as counts per minute (cpm)

Average background 9,861 cpm

