# Navajo Abandoned Uranium Mine

## Site Screen Report

This form is for use at the site of abandoned uranium mines (AUM) located on Navajo Nation lands. Applicable sites include all mine and mine features that have or have not undergone reclamation by the Navajo Abandoned Mine Lands Reclamation Program, including features, adits, pits and waste piles. Applicable sites also include all AUM sites listed in the USEPA CERCLIS database, all sites listed in the 2008 AUM GIS Report issued by USACOE and USEPA, all AUM sites on allotment lands associated with the Navajo Nation, and any and all AUM sites not listed in any database located on Navajo lands. Reconnaissance of any sites located on lands adjacent to Navajo lands that may be impacting Navajo lands will need to be coordinated with the authorities appropriate to those lands.

The purpose of the form is to ascertain the status and location of the identified AUM site, and record all immediate site information associated with the mine site. Decisions and recommendations on what additional steps are needed will be provided on a separate document.

## NA-0238 AUM Site

Navajo AUM Northern Region

Prepared by:

Weston Solutions, Inc.

Contract: W91238-06-F-0083

12767.063.496.1111

August 2010

## Part I **Site Identification, Location and Status** Site Names and ID numbers as applicable Mine ID: 293 Map ID: N2 **CERCLIS:** NNN000909010 Navajo Abandoned Mine Land Reclamation Program: NA-0238 Local name / Aliases: None **Chapter and local area:** Red Mesa Chapter **County:** San Juan State: Utah **Lat/Long:** 37.244361661 N / -109.568891531 W Nearby road and highway: US Route 191 Local Post Office: Bluff, UT Surface Land Status: check one or more and provide ownership and contact information below **Tribal Trust Land Public lands Private Tribal Fee Land Bureau of Land Mgmt Allotment** State Fee land **Subsurface Mineral Rights:** No information on subsurface mineral rights ownership was found in the EPA/AUM Database. **Claim and operator information:** The mine site surface land status is classified as Tribal Trust Land. No other historical ownership / lease information was identified in the EPA/AUM database. Number of residential structures within 200 feet of mine: None

Estimated volume of mine waste onsite: None

#### Part II Summary of radiological readings

#### **Highest gamma radiation measurement:**

591,938 counts per minute (cpm)

#### Describe any other radiological measurements:

A total of 840 gamma radiation measurements were collected from the mine site, ranging from 4,841 cpm to 591,938 cpm. Measurements collected in the vicinity of the rockwall were found at levels up to approximately 25,000 cpm, and at an isolated hotspot at levels over 550,000 cpm. The measurements are represented in Figures 1 and 2.

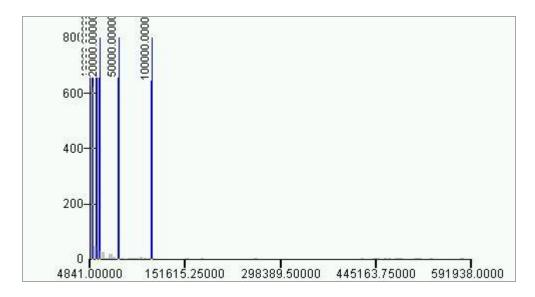
#### **Background Locations**

**Average background = 5,643** cpm

#1 5,643 cpm

#### **Distribution Chart and Statistics:**

The following chart and statistics were generated by ESRI ArcGIS 9.3.1, and show the general distribution of the site gamma radiation measurements. The horizontal X axis represents the gamma radiation reading levels in cpm (lowest levels to the left). The vertical Y axis represents the frequency of each gamma radiation level.



 Count:
 840

 Minimum:
 4841,00000

 Maximum:
 591938,00000

 Sum:
 32495618,00000

 Mean:
 38685,25952

 Median:
 7592,00000

 Standard Deviation:
 105603,06728

#### Part III Status of Reclamation and Mine Waste

The following information was obtained from the Navajo Abandoned Mine Land Reclamation Program (NAMLRP) Point Features Database:

NAMLRP Status of the mine site: Reclaimed: Yes Waste Pile onsite: No

**NAMLRP Project Number:** NA-0238

**NAMLRP Mine features:** 1 Rim Strip / Pit

The following information was obtained from field observations collected during the 2010 site screening:

Provide description and status of all mine sites and features at site. Include all waste piles, adits, pits and other features, and indicate whether they are open, closed, covered, capped, buried or unreclaimed. Indicate approximate size, shape and extent, including description of any reclamation caps. Note condition of all caps.

Observed reclamation work and status:
Adits None

Waste	Piles
None	

Pits
None

### Shafts None

#### **Other Debris and Mine Features**

Reclamation cap of fine, red clay with gamma radiation hot spot; yellow rock with elevated radiation levels onsite; rock wall consisting of dark rocks and elevated gamma radiation readings

#### Part IV

#### **Site observations and Environs**

Observed Structures: list number of and describe human habitation status of structures at the following distances from mine:

0 to 200 feet: None

200 feet to 0.25 mile: None

Observed Public or commercial structure: list and describe all schools, clinics, Chapter Houses, places of business and any other structure used by members of the community at the following distances:

0 to 200 feet: None

200 feet to 0.25 mile: None

Levels measured around the perimeter(s) of the identified structure(s):

None

Observed water sources: list the number and type of wells and surface water sources that are potentially used for human consumption at the following distances from the mine:

0 to 0.25 miles: None

**0.25 miles to 4 miles:** San Juan River approximately 1.5 miles N of site, windmill well approximately 2.5 miles E-NE of site

Sensitive environments: note and describe all sensitive environments located within visible range of the mine site, including: wetlands, endangered species, habitats and approximate locations of sites that may be under protection of the government of the Navajo Nation.

None observed

Known Site History: include information from interviews with Chapter officials and residents. Note information on mine ownership, type of mining operation, period of operation, known amount of production, and any other information as provided.

NA-0238 mine consists of an area of 5,452.21 m<sup>2</sup>. The mine was not identified as ever being operational. No other historical information or any additional ownership / lease information was identified in the EPA/AUM database.

### Part V Response Action Summary

Site Name(s): NA-0238 Chapter: Red Mesa

#### **Decision Criteria**

Is there an unreclaimed waste pile at the site? No

At what distance from the waste pile is the nearest residential structure located? None

At what distances from the waste pile are there potential drinking water sources? None

Is there a reclamation cap or sealed adit in place at the site? Yes

Is the cap/seal functionally intact? Yes

Is the cap/seal sufficiently degraded to create a concern about releases? No

At what distance from the cap/seal is the nearest domestic structure located? None

At what distance from the cap/seal is the nearest domestic drinking water source? 2.5 miles

#### **Summary of emergency response factors**

None

#### **Summary hazard ranking system factors**

None

#### **Summary of reclamation factors**

Reclamation cap of fine, red clay with gamma radiation hot spot

## Part VI Photos



Photo 1. NA-0238 site




Photo 2. NA-0238 site, rock wall and reclamation cap



Photo 4. Hot spot with exposed yellow rock

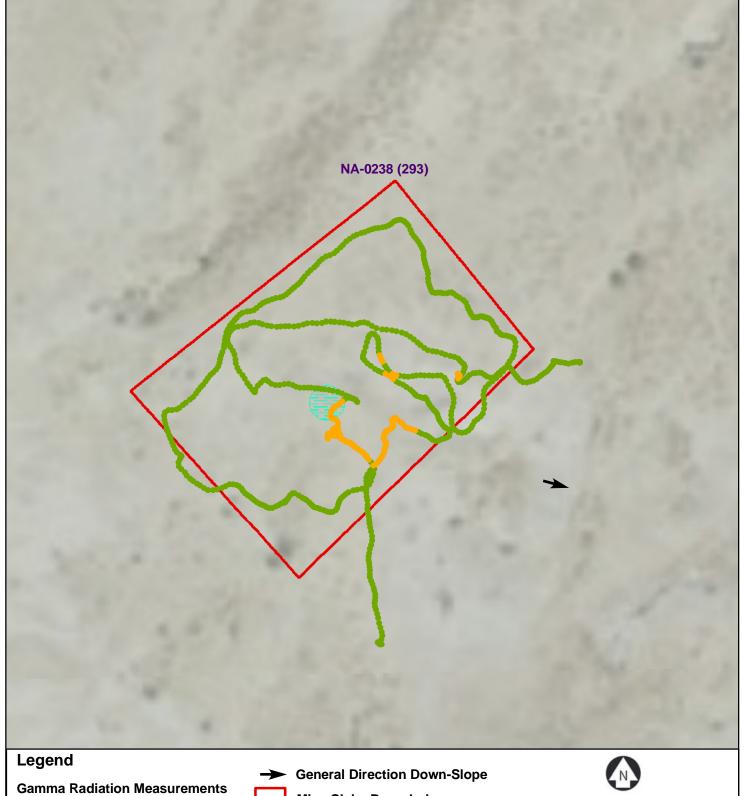
Name:

## Part VII Contacts Reports and Information

Stanley Edison (928) 871-6861

Eugene Esplain (928) 871-7331	
Title or official role (if any) Navajo EPA Superfund Program	
Address PO Box 2946, Window Rock, AZ 86515	
Information provided <u>Lead Regulatory Agency</u>	
Name	
Title or official role (if any)	
Address_	
Telephone number	
Information provided	
Name	
Title or official role (if any)	_
Telephone number	_
Information provided	
Name	
Title or official role (if any)	_
Telephone number	_
Information provided	

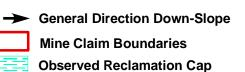
Figure 1 - Gamma Radiation Measurements, Above Two Times Background NA-0238 (293) Red Mesa Chapter, Navajo Nation



- < 2X Backgound
- > 2X Background

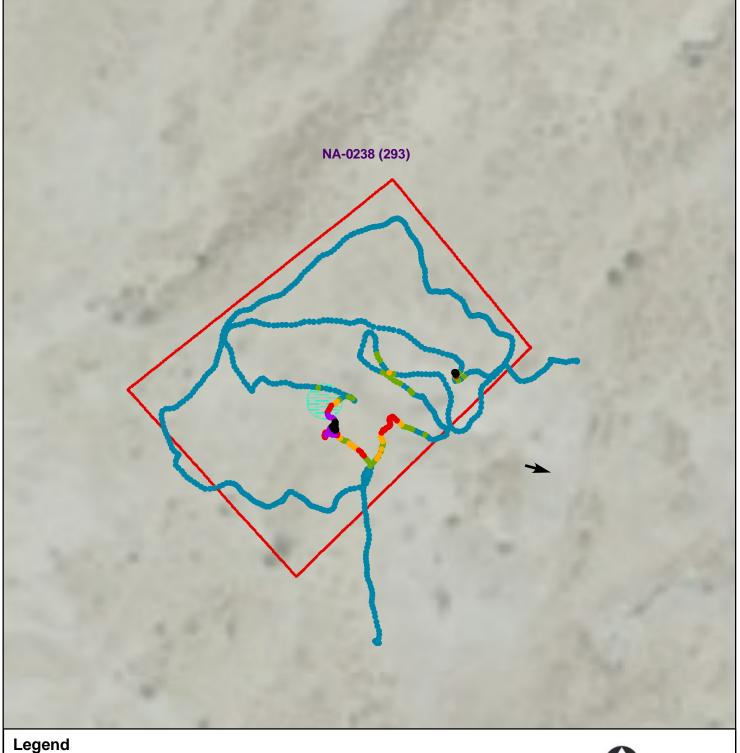
Gamma survey conducted 06/2010 Measured as counts per minute (cpm)

Average background = 5,643 cpm





**Figure 2 - Gamma Radiation Measurements** NA-0238 (293) Red Mesa Chapter, Navajo Nation



#### **Gamma Radiation Measurements**

- 0 10,000
- 10,000 15,000
- 15,000 20,000
- 20,000 50,000
- 50,000 100,000
- > 100,000



Gamma survey conducted 06/2010 Measured as counts per minute (cpm)

Average background 5,643 cpm

