Navajo Abandoned Uranium Mine

Site Screen Report

This form is for use at the site of abandoned uranium mines (AUM) located on Navajo Nation lands. Applicable sites include all mine and mine features that have or have not undergone reclamation by the Navajo Abandoned Mine Lands Reclamation Program, including features, adits, pits and waste piles. Applicable sites also include all AUM sites listed in the USEPA CERCLIS database, all sites listed in the 2008 AUM GIS Report issued by USACOE and USEPA, all AUM sites on allotment lands associated with the Navajo Nation, and any and all AUM sites not listed in any database located on Navajo lands. Reconnaissance of any sites located on lands adjacent to Navajo lands that may be impacting Navajo lands will need to be coordinated with the authorities appropriate to those lands.

The purpose of the form is to ascertain the status and location of the identified AUM site, and record all immediate site information associated with the mine site. Decisions and recommendations on what additional steps are needed will be provided on a separate document.

Mine Name: **Big Four No. 2**Mine ID: **519**

Navajo AUM North Central Region

Prepared by:

Weston Solutions, Inc.

Contract: W91238-06-F-0083

20074.063.039.0020

April 2012

Part I	Site Identification, Location and Status					
Site Names and ID numbers as applicable						
Mine ID:	519					
Map ID:	NC44					
CERCLIS:	NNN000909303					
Navajo Abandoned Mine Land Reclamation Program: NA-0219						
Local name / Aliases: Big Four Mine						
Chapter and local area: Oljato						
County: Nav	ajo	State:	AZ			
Lat/Long:	36.9364463636 N / -110.294425979 W					
Nearby road	and highway:	Indian Route 6	5420 Lo	cal Post Office:	Oljato, AZ	
Surface Land Status: check one or more and provide ownership and contact information below						
Tribal Trust Private Bureau of La State			Public lar Tribal Fe Allotment Fee land	e Land		
Subsurface Mineral Rights:						
No information on subsurface mineral rights ownership was found in the EPA/AUM Database.						

Claim and operator information:

Historical documents identified the operator of the mine in 1955 as Roy and Betty Gray, from 1956 to 1957 as Industrial Uranium Company, in 1962 as Betty Johnson Gray, and from 1962 to 1963 as Texas Zinc Minerals Corporation. No additional historical ownership / lease information was identified in the EPA / AUM database.

Number of residential structures within 200 feet of mine: None

Part II Summary of Radiological Readings

Mine ID: 519

Highest gamma radiation measurement: 150,653 counts per minute (cpm)

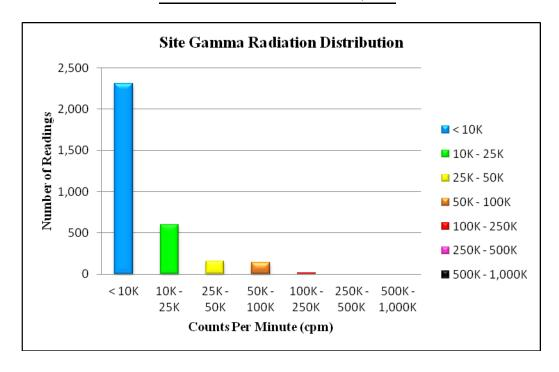
Background Average: 6,902 cpm **Two Times Background:** 13,804 cpm

Describe any other radiological measurements:

A total of 3,228 gamma radiation measurements were collected from the mine site, ranging from 5,386 cpm to 150,653 cpm. Maximum levels of approximately 150,000 cpm were found in the vicinity of the waste rock. The measurements are represented in Figures 1 and 2.

Distribution Chart and Statistics:

Site Gamma Radiation	Statistics
Number of Readings	3,228
Minimum (cpm)	5,386
Maximum (cpm)	150,653
Mean (cpm)	13,901
Median (cpm)	8,581
Standard Deviation	16,487



Part III Status of Reclamation and Mine Waste

Mine ID: 519

The following information was obtained from the Navajo Abandoned Mine Land Reclamation Program (NAMLRP) Point Features Database:

NAMLRP Status of the mine site: Reclaimed: Yes Waste Pile onsite: No

NAMLRP Project Number: NA-0219

NAMLRP Mine features: 1 Vertical; 1 Rim Strip / Pit

The following information was obtained from field observations collected during the 2011 site screening:

Provide description and status of all mine sites and features at site. Include all waste piles, adits, pits and other features, and indicate whether they are open, closed, covered, capped, buried or unreclaimed. Indicate approximate size, shape and extent, including description of any reclamation caps. Note condition of all caps.

Observed reclamation work and status:

Adits:

None Observed

Waste Piles:

2 waste piles, each approximately 50' x 20'

Pits:

None Observed

Shafts:

None Observed

Other Debris and Mine Features:

Standpipe in the northern part of the site; berm along the wash that has been cut by a meander

Part IV Site Observations and Environs

Observed Residential Structures (number and human habitation status of structures at the following distances from the mine site):

0 to 200 feet: None Observed

200 feet to 0.25 mile: None Observed

Observed Public or Commercial Structures (schools, clinics, Chapter Houses, places of business and any other structures used by members of the community at the following distances from the mine site):

0 to 200 feet: None observed

200 feet to 0.25 mile: None observed

Levels measured around the perimeter(s) of the identified structure(s):

None

Observed Water Sources (number and type of wells and surface water sources that are potentially used for human consumption at the following distances from the mine site):

0 to 0.25 miles: Onsite - Well (519)

0.25 miles to 4 miles: 0.75 mi N - Water Well 8K-433

Sensitive Environments (all sensitive environments located within visible range of the mine site, including: wetlands, endangered species, habitats and approximate locations of sites that may be under protection of the government of the Navajo Nation):

None observed

Known Site History (information from interviews with Chapter officials and residents and database review, includes: mine ownership, type of mining operation, period of operation, known amount of production, and any other information provided):

The Big Four No. 2 mine claim consists of an area of 26,369 m². The mine was identified as being operational in 1963. While operational, the mine had a total reported production volume of 3,930 tons. No additional historical ownership / lease information was identified in the EPA / AUM database.

Part V Response Action Summary

Summary of Evaluation Factors:

Accessibility:

Was the mine easily accessible to potential human activity?

Yes

Radiological Measurements:

Were any gamma radiation measurements collected at the mine greater than two times the site-specific background levels?

Yes

Waste Piles:

Were any unreclaimed waste piles observed at the mine with gamma radiation measurements greater than two times the site-specific background levels? Yes

Structures:

Were any structures observed within 200 feet of the mine?

No

Potential Drinking Water Sources:


Were any potential drinking water sources observed within 4 miles of the mine? $\ensuremath{\mathrm{Yes}}$

Reclamation:

Was the mine reported to be previously reclaimed, or did the mine appear to be reclaimed?


Yes


Part VI Photos









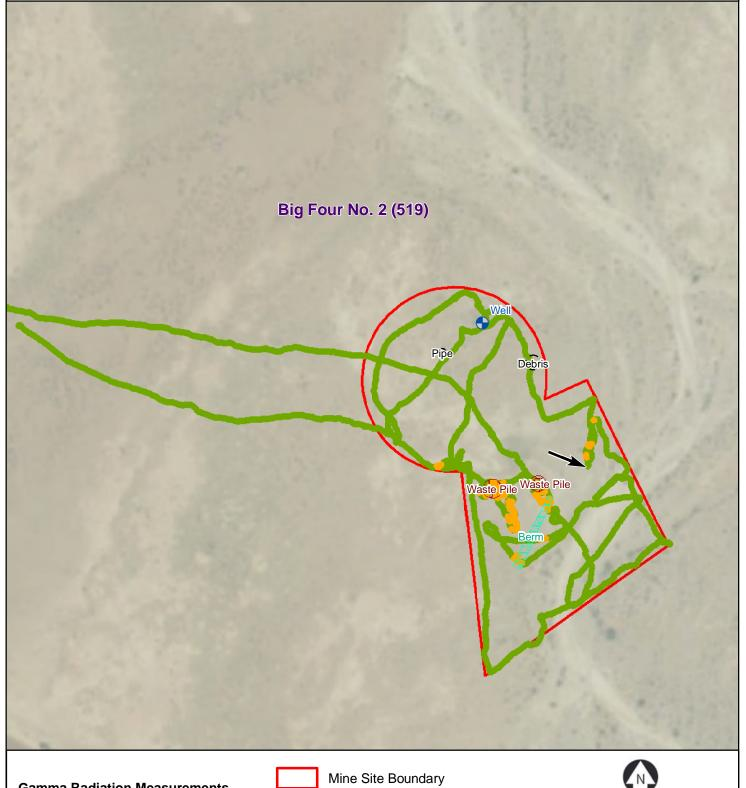




Part VII Contact Reports and Information

Name:	Eugene Esplain		
Title or official role (if any):	Navajo EPA Superfund Program		
Telephone number:	(928) 871-7331		
Address:	PO Box 2946, Window Rock, AZ 86515		
Information provided:	Lead Regulatory Agency		
Name:			
Title or official role (if any):			
Telephone number:			
Address:			
Information provided:			
Name:			
Title or official role (if any):			
Telephone number:			
Address:			
Information provided:			

Figure 1 - Gamma Radiation Measurements, Above Two Times Background Big Four No. 2 (519) Oljato Chapter, Navajo Nation

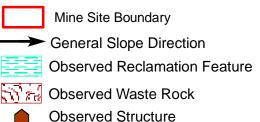


Gamma Radiation Measurements

- < 2X Backgound
- > 2X Background

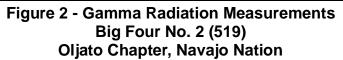
Measured as counts per minute (cpm)

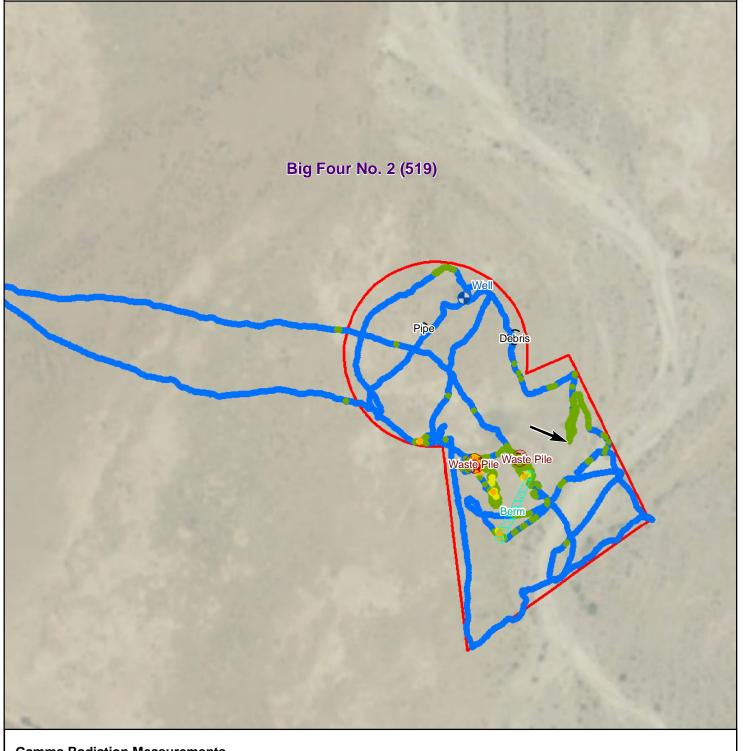
Average background 6,902 cpm



Observed Adit







Gamma Radiation Measurements

- 0 10,000 cpm
- 10,000 25,000 cpm
- 25,000 50,000 cpm
- 50,000 100,000 cpm
- 100,000 250,000 cpm
- 250,000 500,000 cpm
- 500,000 1,000,000 cpm Average background 6,902 cpm

Mine Site Boundary **General Slope Direction** Observed Reclamation Feature

Observed Waste Rock

Observed Structure

Observed Adit

Measured as counts per minute (cpm)

