# Navajo Abandoned Uranium Mine

# Site Screen Report

This form is for use at the site of abandoned uranium mines (AUM) located on Navajo Nation lands. Applicable sites include all mine and mine features that have or have not undergone reclamation by the Navajo Abandoned Mine Lands Reclamation Program, including features, adits, pits and waste piles. Applicable sites also include all AUM sites listed in the USEPA CERCLIS database, all sites listed in the 2008 AUM GIS Report issued by USACOE and USEPA, all AUM sites on allotment lands associated with the Navajo Nation, and any and all AUM sites not listed in any database located on Navajo lands. Reconnaissance of any sites located on lands adjacent to Navajo lands that may be impacting Navajo lands will need to be coordinated with the authorities appropriate to those lands.

The purpose of the form is to ascertain the status and location of the identified AUM site, and record all immediate site information associated with the mine site. Decisions and recommendations on what additional steps are needed will be provided on a separate document.

## Mesa IV, Mine No. 2 AUM Site

Navajo AUM Northern Region

Prepared by:

Weston Solutions, Inc.

Contract: W91238-06-F-0083

12767.063.496.1111

March 2010

Part I	Site Identification, Location and Status			
Site Names an	nd ID numbers as applicable			
Mine ID:	607			
Map ID:	N219			
CERCLIS:	NNN000908916			
Navajo Aban	doned Mine Land Reclamation Program: NA-0315			
Local name /	Aliases: Mesa 4 - Mine #2			
Chapter and	local area: Cove Chapter			
County: Apa	ache State: Arizona			
<b>Lat/Long:</b> 36.5325513018 N / -109.239651715 W				
Nearby road	and highway: Indian Route 33 Local Post Office: Cove, AZ			
Surface Land below	Status: check one or more and provide ownership and contact information			
Tribal Trust Private Bureau of La State	Tribal Fee Land			
Subsurface Mineral Rights:				
No informatio	on on subsurface mineral rights ownership was found in the EPA/AUM Database.			
Claim and op	perator information:			
the operator of	surface land status is classified as Tribal Trust Land. Historical documents showed fithe mine as F.A. Sitton from 1950 to 1951, and Kerr-McGee from 1953 to 1955. Orical ownership / lease information was identified in the EPA/AUM database.			
Number of re	esidential structures within 200 feet of mine:			
None				
Estimated vol	lume of mine waste onsite:			
$1,500 \text{ yd}^3$				

## Part II Summary of radiological readings

## **Highest gamma radiation measurement:**

100,376 counts per minute (cpm)

#### **Describe any other radiological measurements:**

A total of 1,287 gamma radiation measurements were collected from the mine site, ranging from 8,973 cpm to 100,376 cpm. Measurements in the vicinity of the waste debris were found at levels in up to 100,000 cpm. The measurements are represented in Figures 1 and 2.

#### **Background Locations**

**Average background** = 8,735 cpm

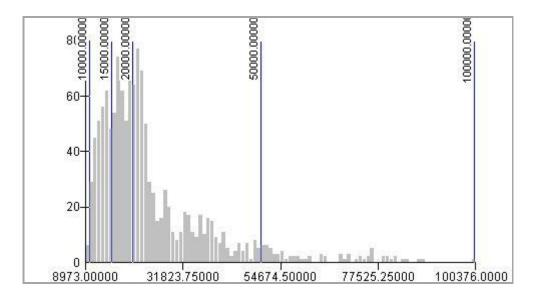
#1 8,612 cpm

#2 9,805 cpm

#3 7,788 cpm

#### **Distribution Chart and Statistics:**

The following chart and statistics were generated by ESRI ArcGIS 9.3.1, and show the general distribution of the site gamma radiation measurements. The horizontal X axis represents the gamma radiation reading levels in cpm (lowest levels to the left). The vertical Y axis represents the frequency of each gamma radiation level.



 Count:
 1287

 Minimum:
 8973,00000

 Maximum:
 100376,00000

 Sum:
 31107264,00000

 Mean:
 24170,36830

 Median:
 20372,00000

 Standard Deviation:
 13346,50641

#### Part III Status of Reclamation and Mine Waste

The following information was obtained from the Navajo Abandoned Mine Land Reclamation Program (NAMLRP) Point Features Database:

NAMLRP Status of the mine site: Reclaimed: Yes Waste Pile onsite: Yes

**NAMLRP Project Number:** NA-0315

**NAMLRP Mine features:** 5 Portals, 1 Prospect

The following information was obtained from field observations collected during the 2009 site screening:

Provide description and status of all mine sites and features at site. Include all waste piles, adits, pits and other features, and indicate whether they are open, closed, covered, capped, buried or unreclaimed. Indicate approximate size, shape and extent, including description of any reclamation caps. Note condition of all caps.

Observed reclamation work and status:
Adits
None
Waste Piles
Waste rock throughout east portion of site, with a total estimated volume of 1,500 yd <sup>3</sup>
Pits
None
Shafts
None
Other Debris and Mine Features

None

#### Part IV

#### **Site observations and Environs**

Observed Structures: list number of and describe human habitation status of structures at the following distances from mine:

**0 to 200 feet:** None

200 feet to 0.25 mile: None

Observed Public or commercial structure: list and describe all schools, clinics, Chapter Houses, places of business and any other structure used by members of the community at the following distances:

0 to 200 feet: None

200 feet to 0.25 mile: None

Levels measured around the perimeter(s) of the identified structure(s):

None

Observed water sources: list the number and type of wells and surface water sources that are potentially used for human consumption at the following distances from the mine:

0 to 0.25 miles: None

**0.25 miles to 4 miles:** None

Sensitive environments: note and describe all sensitive environments located within visible range of the mine site, including: wetlands, endangered species, habitats and approximate locations of sites that may be under protection of the government of the Navajo Nation.

None observed

Known Site History: include information from interviews with Chapter officials and residents. Note information on mine ownership, type of mining operation, period of operation, known amount of production, and any other information as provided.

Mesa IV, Mine No. 2 consists of an area of 82,266.99 m<sup>2</sup>. The mine was identified as being operational from 1950 to 1963. Historical documents showed the operator of the mine as F.A. Sitton from 1950 to 1951, and Kerr-McGee from 1953 to 1955. While operational, the mine had a total reported production volume of 3,711 tons. No other historical information or any additional ownership / lease information was identified in the EPA/AUM database.

## Part V Response Action Summary

**Site Name(s):** Mesa IV, Mine No. 2 **Chapter:** Cove

## **Decision Criteria**

Is there an unreclaimed waste pile at the site? Yes

At what distance from the waste pile is the nearest residential structure located? None

At what distances from the waste pile are there potential drinking water sources? None

Is there a reclamation cap or sealed adit in place at the site? No

Is the cap/seal functionally intact? None

Is the cap/seal sufficiently degraded to create a concern about releases? No

At what distance from the cap/seal is the nearest domestic structure located? None

At what distance from the cap/seal is the nearest domestic drinking water source? None

## **Summary of emergency response factors**

None

## **Summary hazard ranking system factors**

None

## **Summary of reclamation factors**

Unreclaimed waste pile

## Part VI Photos



Photo 1. Mine site



Photo 2. Slope area

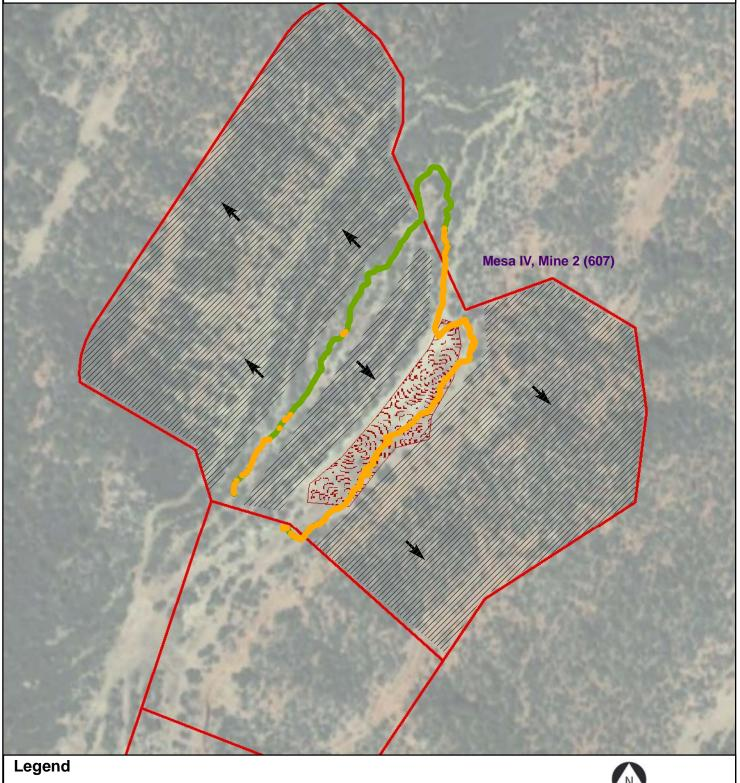


Photo 3. Slope area and waste debris

#### Part VII **Contacts Reports and Information**

Name:	<u>Stanley Edison</u> (928) 871-6861			
	Eugene Esplain (928) 871-7331			
Title or official role (if any) Navajo EPA Superfund Program				
Address	PO Box 2946, Window Rock, AZ 86515			
Information provided <u>Lead Regulatory Agency</u>				
Name				
Title or official role (if any)				
Address				
Telephone number				
Information provided				
Name				
Title or official role (if any)				
Telephone number				
Information provided				
Name				
Title or of	_			
Telephone number				
Informatio	on provided			

Figure 1 - Gamma Radiation Measurements, Above Two Times Background
Mesa IV, Mine 2 (607)
Cove Chapter, Navajo Nation, Arizona



# Gamma Radiation Measurements

- < 2X Backgound</p>
- > 2X Background

Gamma survey conducted 10/2009 Measured as counts per minute (cpm)

Average background = 8,535 cpm

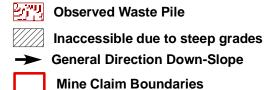
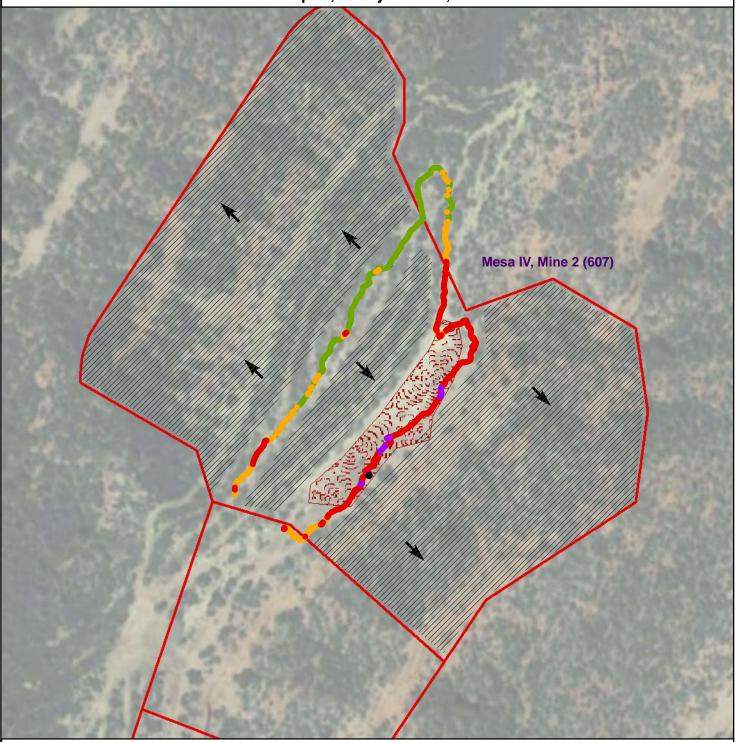




Figure 2 - Gamma Radiation Measurements Mesa IV, Mine 2 (607) Cove Chapter, Navajo Nation, Arizona



## Legend

## Gamma Radiation Measurements

- 0 10,000
- 10,000 15,000
- **15,000 20,000**
- **2**0,000 50,000
- 50,000 100,000
- > 100,000



**Observed Waste Pile** 

Inaccessible due to steep grades



Mine Claim Boundaries

Gamma survey conducted 10/2009 Measured as counts per minute (cpm)

Average background = 8,535 cpm

