# Navajo Abandoned Uranium Mine

# **Site Screen Report**

This form is for use at the site of abandoned uranium mines (AUM) located on Navajo Nation lands. Applicable sites include all mine and mine features that have or have not undergone reclamation by the Navajo Abandoned Mine Lands Reclamation Program, including features, adits, pits and waste piles. Applicable sites also include all AUM sites listed in the USEPA CERCLIS database, all sites listed in the 2008 AUM GIS Report issued by USACOE and USEPA, all AUM sites on allotment lands associated with the Navajo Nation, and any and all AUM sites not listed in any database located on Navajo lands. Reconnaissance of any sites located on lands adjacent to Navajo lands that may be impacting Navajo lands will need to be coordinated with the authorities appropriate to those lands.

The purpose of the form is to ascertain the status and location of the identified AUM site, and record all immediate site information associated with the mine site. Decisions and recommendations on what additional steps are needed will be provided on a separate document.

## **School Boy AUM Site**

Navajo AUM Northern Region

Prepared by:

Weston Solutions, Inc.

Contract: W91238-06-F-0083

12767.063.496.1111

August 2010

## Part I **Site Identification, Location and Status** Site Names and ID numbers as applicable Mine ID: 662 Map ID: N58 **CERCLIS:** NNN000909043 Navajo Abandoned Mine Land Reclamation Program: None Local name / Aliases: None **Chapter and local area:** Sweetwater Chapter **County:** Apache State: Arizona **Lat/Long:** 36.903246796 N / -109.285997851 W Nearby road and highway: Highway 160 Local Post Office: Teec Nos Pos Surface Land Status: check one or more and provide ownership and contact information below **Tribal Trust Land Public lands Private Tribal Fee Land Bureau of Land Mgmt Allotment** State Fee land **Subsurface Mineral Rights:** No information on subsurface mineral rights ownership was found in the EPA/AUM Database. Claim and operator information: The mine site surface land status is classified as Tribal Trust Land. Historical documents showed the operator of the mine as American Uranium Co. from 1955 to 1956. No other historical ownership / lease information was identified in the EPA/AUM database. Number of residential structures within 200 feet of mine: None

**Estimated volume of mine waste onsite:** 370 yd<sup>3</sup>

#### Part II Summary of radiological readings

#### **Highest gamma radiation measurement:**

334,754 counts per minute (cpm)

#### Describe any other radiological measurements:

A total of 2,089 gamma radiation measurements were collected from the mine site, ranging from 6,444 cpm to 334,754 cpm. Measurements collected in the vicinity of the waste debris were found at levels ranging from approximately 60,000 cpm to 330,000 cpm. The measurements are represented in Figures 1 and 2.

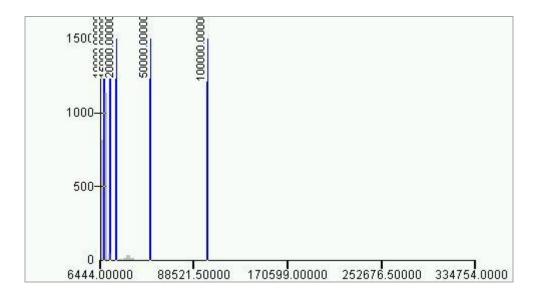
### **Background Locations**

**Average background =** 10,312 cpm

#1 10,312 cpm

#### **Distribution Chart and Statistics:**

The following chart and statistics were generated by ESRI ArcGIS 9.3.1, and show the general distribution of the site gamma radiation measurements. The horizontal X axis represents the gamma radiation reading levels in cpm (lowest levels to the left). The vertical Y axis represents the frequency of each gamma radiation level.



 Count:
 2089

 Minimum:
 6444,00000

 Maximum:
 334754,00000

 Sum:
 26852772,00000

 Mean:
 12854,36668

 Median:
 10074,00000

 Standard Deviation:
 21912,48540

#### Part III Status of Reclamation and Mine Waste

The following information was obtained from the Navajo Abandoned Mine Land Reclamation Program (NAMLRP) Point Features Database:

NAMLRP Status of the mine site: Reclaimed: No Waste Pile onsite: No

**NAMLRP Project Number:** None

**NAMLRP Mine features:** None

The following information was obtained from field observations collected during the 2010 site screening:

Provide description and status of all mine sites and features at site. Include all waste piles, adits, pits and other features, and indicate whether they are open, closed, covered, capped, buried or unreclaimed. Indicate approximate size, shape and extent, including description of any reclamation caps. Note condition of all caps.

Observed	reclamation	work and	ctatuc.
COUNCI VCU	i cciainauvii	wui K anu	Status.

#### **Adits**

None

#### **Waste Piles**

Possible waste pile 100' x 100' (more likely is wall erosion)

#### **Pits**

None

#### **Shafts**

None

#### **Other Debris and Mine Features**

Wall erosion (or possibly a waste pile onsite, 100' x 100')

#### Part IV

#### **Site observations and Environs**

Observed Structures: list number of and describe human habitation status of structures at the following distances from mine:

**0 to 200 feet:** None

200 feet to 0.25 mile: None

Observed Public or commercial structure: list and describe all schools, clinics, Chapter Houses, places of business and any other structure used by members of the community at the following distances:

0 to 200 feet: None

200 feet to 0.25 mile: None

Levels measured around the perimeter(s) of the identified structure(s):

None

Observed water sources: list the number and type of wells and surface water sources that are potentially used for human consumption at the following distances from the mine:

0 to 0.25 miles: None

**0.25 miles to 4 miles:** None

Sensitive environments: note and describe all sensitive environments located within visible range of the mine site, including: wetlands, endangered species, habitats and approximate locations of sites that may be under protection of the government of the Navajo Nation.

None

Known Site History: include information from interviews with Chapter officials and residents. Note information on mine ownership, type of mining operation, period of operation, known amount of production, and any other information as provided.

School Boy mine consists of an area of 7,995.88 m<sup>2</sup>. The mine was identified as being operational from 1955 to 1956. Historical documents showed the operator of the mine as American Uranium Co. from 1955 to 1956. While operational, the mine had a total reported production volume of 109 tons. No other historical information or any additional ownership / lease information was identified in the EPA/AUM database.

Part V Response Action Summary

**Site Name(s):** School Boy Chapter: Sweetwater

**Decision Criteria** 

Is there an unreclaimed waste pile at the site? Possible waste pile

At what distance from the waste pile is the nearest residential structure located? None

At what distances from the waste pile are there potential drinking water sources? None

Is there a reclamation cap or sealed adit in place at the site? No

Is the cap/seal functionally intact? None

Is the cap/seal sufficiently degraded to create a concern about releases? No

At what distance from the cap/seal is the nearest domestic structure located? None

At what distance from the cap/seal is the nearest domestic drinking water source? None

**Summary of emergency response factors** 

None

**Summary hazard ranking system factors** 

None

**Summary of reclamation factors** 

None

## Part VI Photos



Photo 1. School Boy site



Photo 2. School Boy site

Name:

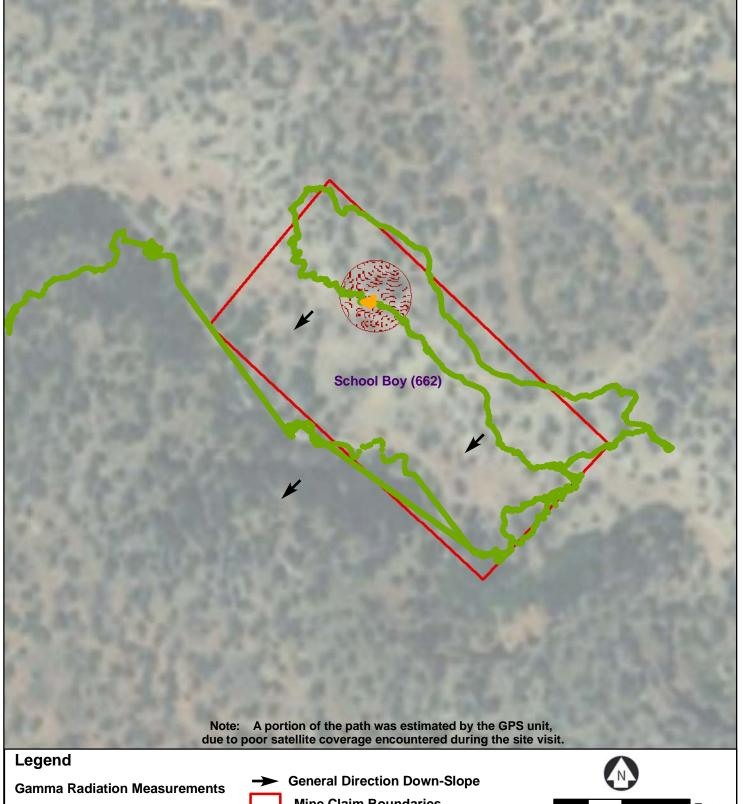
### Part VII Contacts Reports and Information

Stanley Edison (928) 871-6861

Eugene Esplain (928) 871-7331 Title or official role (if any) Navajo EPA Superfund Program Address\_\_\_PO Box 2946, Window Rock, AZ 86515 Information provided Lead Regulatory Agency Name\_\_\_\_\_ Title or official role (if any) Telephone number Information provided\_\_\_\_\_ Name\_\_\_\_\_ Title or official role (if any) Telephone number Information provided Name\_\_\_\_\_ Title or official role (if any) Telephone number

Information provided\_\_\_\_\_

Figure 1 - Gamma Radiation Measurements, Above Two Times Background School Boy (662) Sweetwater Chapter, Navajo Nation



- < 2X Backgound</p>
- > 2X Background

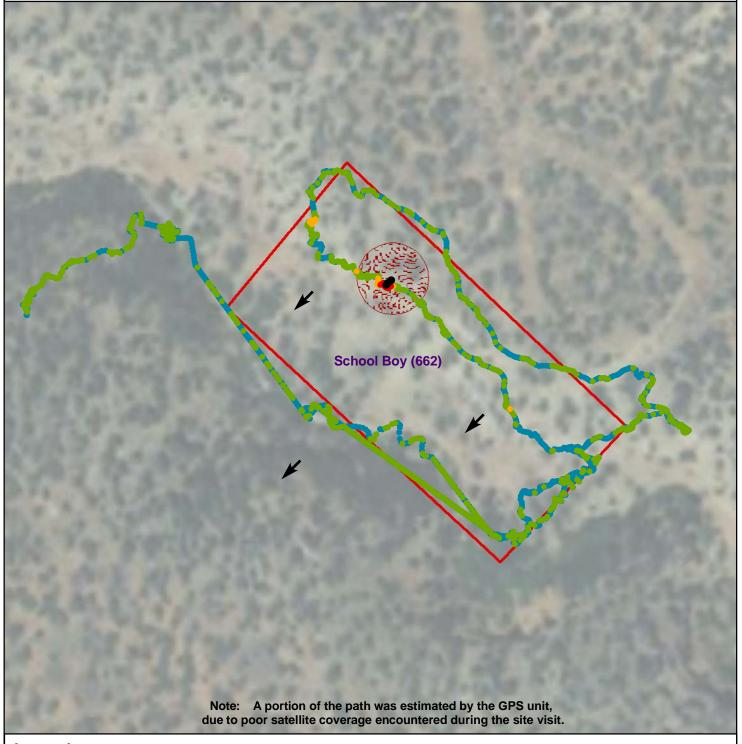
General Direction Down-SlopeMine Claim BoundariesObserved Waste Pile

Gamma survey conducted 06/2010 Measured as counts per minute (cpm)

Average background = 10,312 cpm



Figure 2 - Gamma Radiation Measurements School Boy (662) Sweetwater Chapter, Navajo Nation



#### Legend

#### **Gamma Radiation Measurements**

- 0 10,000
- 10,000 15,000
- 15,000 20,000
- 20,000 50,000
- 50,000 100,000
- > 100,000

General Direction Down-Slope
Mine Claim Boundaries

Mar.

**Observed Waste Pile** 

Gamma survey conducted 06/2010 Measured as counts per minute (cpm)

Average background 10,312 cpm

