

NPDES Permit Number: IDS-028215

Date: February 29, 2008
Public Comment Period Expiration Date: April 29, 2008

Public Comment Period Expiration Date: April 29, 2008
Technical Contact: Misha Vakoc

(206) 553-6650 or (800) 424-4372

vakoc.misha@epa.gov

The U.S. Environmental Protection Agency (EPA) Proposes to Issue a National Pollutant Discharge Elimination System (NPDES) Permit for Storm Water Discharges To:

City of Coeur d'Alene, Idaho

EPA Requests Public Comment on the Proposed Permit

EPA Region 10 proposes to issue a NPDES permit authorizing the discharge of storm water from all municipal separate storm sewer system (MS4) outfalls owned and operated by the City of Coeur d'Alene, Idaho (City). Permit requirements are based on Section 402(p) of the Clean Water Act, 33.U.S.C. § 1342(p), and EPA's "Phase II" regulations for MS4 discharges, published in the Federal Register on December 8, 1999, 64 Fed. Reg. 68722.

The draft NPDES permit requires the implementation of a municipal storm water management program (SWMP), and outlines the best management practices (BMPs) to be used by the City to control pollutants in storm water discharges to the maximum extent practicable. The permit establishes conditions, prohibitions, and management practices for discharges of storm water from the MS4 owned or operated by the City. Monitoring of both surface water and storm water discharges is also required. Annual reporting is required to provide information on the status of the SWMP implementation. Part III of the permit summarizes the activities and schedule for SWMP implementation.

This fact sheet includes:

- information on public comment, public hearing and appeal procedures;
- a description of the City's MS4; and
- a description of requirements for the local SWMP, a schedule of compliance, and other conditions.

EPA is requesting comments on all aspects of the proposed permit. Topics about which EPA is particularly interested in receiving public input are identified in this fact sheet using *bold italic* text.

The State of Idaho Certification.

EPA has requested that the Idaho Department of Environmental Quality (IDEQ) certify this NPDES permit pursuant to Section 401 of the Clean Water Act, 33 U.S.C. § 1341. EPA may not issue the NPDES permit until the state has granted, denied or waived certification. IDEQ has provided a draft certification for this permit (see Appendix C) and will accept public comment on this draft as indicated below through the end of the comment period indicated above. For more information about this review, please contact Ms. June Bergquist at (208) 769-1422.

Public Comment

EPA will consider all comments before issuing the final permit. Comments should include a name, address, phone number, the permit number of the draft permit (#IDS-028215), and a concise statement of the basis of the comment, as well as relevant facts upon which the comment is based. All written comments should be postmarked no later than the public comment period expiration date and addressed to the Manager, NPDES Permits Unit, U.S. EPA - Region 10, 1200 Sixth Avenue, Suite 900, OWW-130, Seattle, WA 98101; alternatively, comments can also be submitted by facsimile at (206) 553-0165; or submitted via e-mail to vakoc.misha@epa.gov.

Persons wishing to comment on the State Certification should submit written comments by the public notice expiration date indicated at the beginning of this fact sheet to the Regional Administrator, Idaho Department of Environmental Quality, Coeur d'Alene Regional Office, 2110 Ironwood Parkway, Coeur d'Alene, ID 83814.

Public Hearing

EPA has scheduled a public meeting and hearing regarding this draft permit on Wednesday, April 2, 2008, at the Lake City Senior Center, located at 1916 Lakewood Drive, Coeur d'Alene, Idaho, 83814. The meeting will begin at 6:00 pm. During the public hearing portion of the meeting, EPA will accept both written and oral testimony regarding the proposed permit.

After the public comment period expires and all significant comments have been considered, EPA's Director of the Office of Water and Watersheds will make a final decision regarding permit issuance. If no comments requesting a change in the draft permit are received, the tentative conditions in the draft permit become final, and the permit will become effective upon issuance. If comments are submitted, EPA will prepare a response to comments document and, if necessary, will make changes to the draft permit. After making any necessary changes, EPA will issue the permit with the response to comments, unless issuance of a new draft permit is warranted pursuant to 40 CFR § 122.14. The permit will become effective no earlier than thirty-three (33) days after the issuance date, unless the permit is appealed to the Environmental Appeals Board within 30 days pursuant to 40 CFR § 124.19.

Documents Are Available for Review

The draft NPDES permit and related documents can be reviewed or obtained by contacting EPA's Regional Office in Seattle between 8:30 a.m. and 4:00 p.m., Monday through Friday (see address below). The draft permit and fact sheet can also be found by visiting the Region 10 website at http://www.epa.gov/region10/stormwater.htm. Reference materials cited in the fact sheet are available in electronic format or in hard copy. To request copies and other information, please contact the NPDES Permits Unit at:

United States Environmental Protection Agency, Region 10 1200 Sixth Avenue, Suite 900, OWW-130 Seattle, Washington 98101 (206) 553-6650 or 1-800-424-4372, x 6650 (toll free in Alaska, Idaho, Oregon, and Washington)

The draft permit and fact sheet are also available at:

U.S. EPA Idaho Operations Office 1435 North Orchard Boise, Idaho 83706 (208) 378-5746

Idaho Department of Environmental Quality Coeur d'Alene Regional Office 2110 Ironwood Parkway Coeur d'Alene, ID 83814

For technical questions regarding the draft permit or fact sheet, contact Misha Vakoc at the phone number or e-mail address at the beginning of this fact sheet. Those with impaired hearing or speech may contact a TDD operator at 1-800-833-6384 (ask to be connected to Misha Vakoc at the above phone number). Additional services can be made available to a person with disabilities by contacting Misha Vakoc.

Table of Contents

I.	Introduction	5
II.	Permit Area and Applicant	5
III.	Description of the Municipal Separate Storm Sewer System and Discharge Locations	6
IV.	Average Annual Precipitation	6
V.	Receiving Waters	7
VI.	Basis for Permit Conditions	9
	A. General Information	
	B. Discharges Authorized by this Permit	11
	C. Permittee Responsibilties	
	D. Storm Water Management Program Requirements	12
	E. Schedule for SWMP Implementation and Compliance	22
	F. Monitoring, Recordkeeping and Reporting Requirements	23
	G. Standard Conditions	
VII.	Other Legal Requirements	25
	A. Endangered Species Act	
	B. Essential Fish Habitat	25
	C. National Historic Preservation Act	26
	D. State Certification of the Draft Permit	26
Refe	erences	27
	pendix A - Statutory and Regulatory Background	
	pendix B - Coeur d'Alene Urbanized Area Map	
	pendix C - Draft CWA § 401 Certification from Idaho DEQ	
	pendix D - List of Industrial Facilities as listed in 40 CFR 122.26 (b)(i-ix and xi)	
	pendix E - Suggested Annual Report Format	

I. Introduction

Storm water is the surface runoff that results from rain and snow melt. Urban development alters the land's natural infiltration, and human activity generates a host of pollutants that can accumulate on paved surfaces. Uncontrolled storm water discharges from urban areas can negatively impact water quality.

The National Pollutant Discharge Elimination System (NPDES) storm water regulations establish permit requirements for discharges from publicly owned ditches, pipes and other conveyances in urban areas. This fact sheet describes the municipal separate storm sewer systems (MS4s) owned and operated by the City of Coeur d'Alene, Idaho (City), and explains the rationale for the proposed NPDES permit conditions. Appendix A of this fact sheet details the regulatory background for the MS4 permit program, and the types of pollutants typically found in urban runoff.

The terms "municipal separate storm sewer" and "small municipal separate storm sewer system" are defined at 40 CFR §122.26(b)(8) and (b)(16), respectively. MS4s include any publicly-owned conveyance or system of conveyances used for collecting and conveying storm water and which discharges to waters of the United States. MS4s are designed for conveying storm water only, and are not part of a combined sewer system, nor part of a publicly owned treatment works. Such a system may include roads with drainage systems, municipal streets, catch basins, curbs, gutters, ditches, man-made channels, or storm drains.

The City of Coeur d'Alene owns and operates a regulated small MS4 within the Coeur d'Alene Urbanized Area. A *regulated small MS4* is defined as any MS4 located in an "urbanized area" as defined by the Bureau of the Census from the Year 2000 Census; the term may also describe small MS4s located outside of an urbanized area that are designated as regulated by the NPDES permitting authority. See 40 CFR §122.32(a). A regulated small MS4 includes storm drain conveyance systems owned or operated by a state, city, or federal entity, a town, or other public entity where storm water discharges directly to waters of the U.S. The regulated MS4 may drain into another MS4 before ultimately discharging to waters of the United States.

II. Permit Area and Applicant

In accordance with Section 402(p) of the Clean Water Act (CWA), 33 USC § 1342(p), and federal regulations at 40 CFR §122.32, the draft permit is being proposed on a system-wide basis for the following MS4 operator:

City of Coeur d'Alene 710 Mullan Avenue Coeur d'Alene, Idaho 83814

The MS4 owned or operated by the City is located within the boundaries of the Coeur d'Alene Urbanized Area defined by the Year 2000 Decennial Census. See Appendix B for a map of the Coeur d'Alene Urbanized Area. The U.S. Environmental Protection Agency (EPA) received

from the City an application for NPDES permit coverage dated March 2003, a progress report dated February 2005, and a application amendment in November 2007 describing a Storm Water Management Program (SWMP) designed to reduce pollutants in discharges from the MS4 to the maximum extent practicable (MEP).

EPA has concurrently proposed similar NPDES permits for other regulated MS4s in the Coeur d'Alene Urbanized Area in an effort to establish consistent, area wide expectations for the management of municipal storm water. Other regulated MS4s for which EPA has proposed NPDES permits include the City of Post Falls (Permit #IDS-028231), Lakes Highway District (Permit #IDS-028207), Post Falls Highway District(Permit #IDS-028193) and Idaho Transportation Department District #1(Permit #IDS-028223). As described in greater detail below, EPA encourages these operators to work together to adequately control storm water discharges from their respective MS4s.

EPA requests public comment on whether other municipal entities within the Coeur d'Alene Urbanized Area own or operate regulated MS4s subject to the federal storm water permitting requirements. In 2003, Kootenai County and the cities of Hayden, Hayden Lake, Huetter, Dalton Gardens and Fernan Lake each submitted information to EPA asserting their organizations do not own or operate MS4s; EPA requests any updated information regarding the owner/operator status of other MS4s within the Coeur d'Alene Urbanized Area.

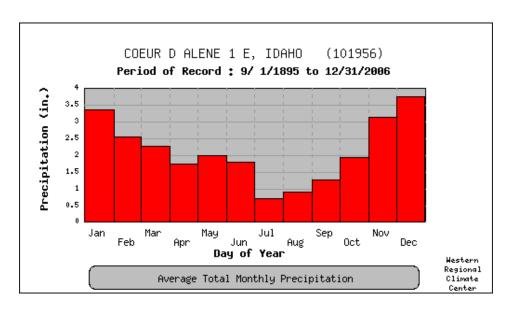
III. Description of the MS4 and Discharge Locations

The City owns and/or operates a MS4 within the Coeur d'Alene Urbanized Area located in Kootenai County, Idaho. The MS4 serves a population of approximately 42,000 residents within the City limits covering approximately 13.79 square miles. The City directly abuts the northern shore of Lake Coeur d'Alene.

The City submitted an updated MS4 map in October 2007, which identifies the location of 11 outfalls that discharge to the Spokane River, Lake Coeur d'Alene, Fernan Creek and Fernan Lake. Soils allow infiltration of rain and snowmelt in much of the greater Coeur d'Alene area; however, the City's MS4 also discharges to waters of the U.S. during wet weather. Part II.B.3.d of the draft permit requires the City to maintain and update as necessary a detailed system assessment and map during the permit term. The map must fully define the extent of the MS4 and verify the location of all outfalls and interconnections with the MS4s of adjacent jurisdictions which ultimately discharge to waters of the U.S.

IV. Average Annual Precipitation in Coeur d'Alene

The National Oceanic and Atmospheric Administration's Western Regional Climate Center maintains historical climate information for various weather stations throughout the western United States. The Coeur d'Alene Urbanized Area has an annual average precipitation of approximately 25 inches per year and an annual average snowfall of 50 inches per year.



V. Receiving Waters

A. General Information

EPA proposes to authorize storm water discharges from the MS4 owned or operated by the City within the Coeur d'Alene Urbanized Area to waters of the United States. The receiving waters include Lake Coeur d'Alene and the Spokane River. All discharges to waters of the U.S. located within the permit coverage area must comply with the permit which includes any limitations imposed by the State as part of its water quality certification of the NPDES permit pursuant to CWA Section 401, 33 U.S.C. § 1341.

The Idaho Department of Environmental Quality (IDEQ) has classified the following water bodies as fresh water with the following designated uses (see IDAPA 58.01.02.110):

Coeur d'Alene Lake: cold water aquatic life, salmonid spawning, primary contact

recreation, domestic water supply and special resource water.

Spokane River: cold water aquatic life, salmonid spawning, primary contact

recreation and domestic water supply

Federal regulations at 40 CFR 122.4(d) require that NPDES permits include conditions necessary to ensure compliance with the water quality requirements of all affected States. The City of Coeur d'Alene and other regulated MS4s in the Coeur d'Alene Urbanized Area discharge to the Spokane River and its tributaries approximately 15 miles upstream from the Idaho/Washington state border.

The Washington Department of Ecology has classified the section of the Spokane River between the Nine Mile Bridge (river mile 58.0) and the Washington-Idaho state line (river mile 96.0) as a "Class A" waterbody, with a site-specific temperature criterion of 20°C. (See the Washington Administrative Code 173-201A-130, as approved by EPA dated November 18, 1997). Lake Spokane, a reservoir formed by the Long Lake Dam on the Spokane River, is a

"Lake Class" waterbody. As Class A and Lake Class water bodies in the State of Washington, designated uses include, but are not limited to:

- domestic, industrial and agricultural water supply;
- stock watering;
- migration, rearing, spawning and harvesting of salmonids and other fish;
- wildlife habitat:
- recreation including primary contact recreation, sport fishing, boating, and aesthetic enjoyment; and
- commerce and navigation

B. Water Quality Standards and Total Maximum Daily Loads

Any water body that does not and/or is not expected to meet the applicable water quality standards is described as "impaired" or as a "water quality-limited segment." Section 303(d) of the CWA, 33 U.S.C. § 1313(d), requires States to identify impaired water bodies in the State and develop Total Maximum Daily Load (TMDL) management plans for those impaired water bodies. TMDLs define both waste load allocations (WLAs) and load allocations (LAs) that specify how much of a particular pollutant can be discharged from both regulated and unregulated sources, respectively, such that the waterbody will again meet State water quality standards. In a water body where EPA has approved a TMDL, any NPDES permit conditions must be consistent with the assumptions and requirements of available WLAs. See 40 C.F.R. § 122.44(d)(1)(vii)(B).

Idaho TMDLs

IDEQ's 2002 Integrated CWA Section 303(d)/Section 305(b) Report (2002 Integrated Report) contains the list of impaired water bodies within the State. This report lists portions of the Spokane River and Lake Coeur d'Alene as water quality-impaired (i.e., meaning the water body does not meet water quality standards.) Specifically, Lake Coeur d'Alene is impaired due to metals; certain small tributaries to the Lake are listed as impaired due to nutrients and sediment; and, the Spokane River is listed as impaired due to metals, nutrients and temperature. According to the City's NPDES permit application, the City's MS4 directly discharges to Lake Coeur d'Alene, its tributaries and to the Spokane River.

At this time, TMDLs have not been established for these water bodies. It should be noted, however, that there was a TMDL for the Coeur d'Alene River Basin. Specifically, in August of 2000, EPA approved a TMDL submitted by the State of Idaho for metals in the Coeur D'Alene River Basin. The TMDL included the segment of the Spokane River where the City's MS4 outfalls are located. In 2003, the Idaho Supreme Court determined that this TMDL was void because it was not promulgated according to the rulemaking requirements of Idaho's Administrative Procedures Act. Since the State court invalidated the Coeur d'Alene River Basin TMDL under State law, there is no longer an EPA approved TMDL for the relevant section of the Spokane River. Accordingly, EPA is not required by 40 CFR

122.44(d)(1)(vii)(B) to establish permit requirements that are consistent with the assumptions and requirements of the invalidated TMDL's wasteload allocations. However, the City's MS4 discharges into impaired water bodies, and there is no existing water quality data representing the storm water discharges from the MS4. Therefore, EPA is requiring the City to develop and implement both a SWMP to control the pollutants of concern for the Spokane River and other impaired waters, and a stormwater monitoring program to assess the specific pollutants of concern, namely: zinc, lead, sediment, phosphorus, nitrogen, and temperature. See Section VI.F, below for a more detailed monitoring and reporting discussion.

Washington TMDLs

As mentioned in the previous section, EPA regulations at 40 CFR 122.4(d) prohibits the issuance of permits "when the imposition of conditions cannot ensure compliance with the applicable water quality requirements of all affected states."

The Washington Department of Ecology's 2004 Water Quality Assessment Report lists the Spokane River as not meeting the water quality standards for dissolved oxygen, metals, phosphorus, polychlorinated biphenyls (PCBs) and temperature.

The *Spokane River Dissolved Metals Total Maximum Daily Load* was approved by EPA on August 25, 1999. The TMDL does not contain any waste load allocation or stormwater management requirements for municipal storm water discharges contained.

The City's MS4 discharges into the Spokane River and potentially impacts the attainment of water quality standards within the State of Washington. There is no existing data representing storm water discharges from the City's MS4. To assess the contribution of stormwater as a source of pollution to the Spokane River, EPA is also requiring the City to target their SWMP and to monitor their storm water discharges to the Spokane River for PCBs. See Section VI.F, below.

In the event that EPA approves other TMDLs for waters within the Coeur d'Alene Urbanized Area prior to the expiration date of this permit, or approves other TMDLs applicable to the Spokane River, and waste load allocations are assigned to the City's MS4, EPA may elect to modify this permit. Part VI.A of the permit addresses such a permit modification, consistent with the regulations at 40 CFR §§122.62, 122.64 and 124.5.

VI. Basis for Permit Conditions

A. General Information

The conditions established in this permit are based on Section 402(p)(3)(B) of the CWA, 33 U.S.C. § 1342(p)(3)(B), which requires any NPDES permit for MS4 discharges to effectively prohibit non-precipitation related flows from entering the MS4. In addition, the NPDES permit must require controls necessary to reduce pollutants in municipal storm water discharges to the MEP, including management practices, control techniques, and system design and engineering methods, and/or other such provisions determined by the NPDES permitting

authority to be appropriate. Appendix A of this fact sheet discusses the regulatory background for the municipal storm water program.

NPDES permits for regulated small MS4s must, at a minimum, require the operator to develop, implement, and enforce a SWMP designed to reduce the discharge of pollutants from the small MS4 to the MEP, to protect water quality, and to satisfy the appropriate water quality requirements under the CWA. See 40 CFR § 122.34(a). The SWMP must include six minimum control measures that are set forth in the federal regulations. See 40 CFR § 122.34(b). These six minimum control measures are discussed in more detail below. Absent evidence to the contrary, it is presumed that a permit for a small MS4 operator who implements a SWMP that covers the six minimum measures does not require more stringent limitations to meet water quality standards. See 64 Fed. Reg. at 68753 (Dec. 8, 1999).

In the preamble to the Phase II regulations, EPA has stated that it "considers narrative effluent limitations requiring implementation of Best Management Practices (BMPs) to be the most appropriate form of effluent limitations for MS4s." 64 Fed. Reg. at 68753 (Dec. 8, 1999). EPA's 1996 interim permitting policy recommends the use of BMPs in the first 5-year permit round, and use of expanded or better tailored BMPs in subsequent permits, to provide for the attainment of water quality standards. See "Interim Permitting Approach for Water Quality-Based Effluent Limitations in Storm Water Permits," 61 Fed Reg. 43761 (August 26, 1996).

EPA considered the program information submitted by the City in the NPDES permit application, as well as input from IDEQ, in developing the requirements in the proposed permit. The permit application and other documents are included in the administrative record supporting this permitting decision. After reviewing all of this information, EPA has determined that BMPs, implemented and enforced through a comprehensive SWMP, are the most effective means for reducing the discharge of pollutants to the MEP and for complying with the water quality provisions of the CWA. Thus, the draft permit proposes the use of BMPs, implemented through the actions and activities required in the SWMP, as the primary means to control sources of pollution in urban storm water discharges.

EPA is including analytical monitoring requirements to assess the contribution of the City's MS4 discharges to the known water quality impairment of the Spokane River and Lake Coeur d'Alene. EPA is requiring the City to specifically target the pollutants of concern through its SWMP activities and practices, and to evaluate the effectiveness of those practices during the five year permit term.

Numeric effluent limitations are not proposed at this time. Numeric limitations may be included in the final permit if required by the State of Idaho as a condition for certification of the permit pursuant to Section 401 of the CWA, 33 U.S.C. § 1341. At this time, IDEQ's draft certification of the permit does not include numeric effluent limitations as a condition of certification (see Appendix C). After permit issuance, EPA may add numeric limitations to the permit through a permit modification process, if EPA determines that the designated beneficial uses of receiving waters are not being met due to the contributions of contaminants by the City's storm water discharges, and such permit modifications are reasonable to ensure the attainment of water quality standards. See 40 C.F.R. § 122.62.

B. Discharges Authorized By This Permit

The draft permit authorizes all existing storm water discharges to waters of the United States from the portions of the MS4s owned or operated by the City within the Coeur d'Alene Urbanized Area. In Part I.C, the permit limits the authorization to discharge municipal storm water in the following manner:

- Storm water runoff commingled with process wastewater, non-process wastewater, storm water associated with industrial or construction activity (as defined in 40 CFR §122.26(b)(14) and (15)) and/or other discharge flows are allowed, provided the commingled flows are already authorized by a separate individual or general NPDES permit.
- Certain types of runoff that are unrelated to precipitation events (referred to as "non-storm water") and which may be listed in 40 CFR §122.26(d)(2)(iv)(B)(1) are also allowed to enter the MS4, provided these discharges are not considered to be sources of pollution to the waters of the United States in the Coeur d'Alene Urbanized Area. Sources of pollution are defined by the permit in Part I.C.1.c.ii using terminology from the Idaho water quality standards in consultation with IDEQ. Part II.B.3 of the permit complements this limitation, by requiring the City to prohibit, through ordinance or other enforceable means, all other types of non-storm water discharges into the MS4. The City is responsible for the quality of all combined discharges through its MS4 outfalls, and therefore has an interest in locating any uncontrolled and/or un-permitted discharges to its MS4.
- Discharges from the MS4 must not cause violations of federally approved State water quality standards, nor violate the State anti-degradation policy for water quality standards.
- Snow disposal directly into waters of the United States, or directly to the MS4, is prohibited, due to concerns that the accumulated snow and melt water from urban environments may contain elevated levels of pollutants. Discharges of melt water from snow disposal sites and snow management activities are authorized by this permit, if the permittee identifies and implements prudent and appropriate BMPs as required by Section II.B.6 of the permit to control pollutants in the discharges to the MEP. Examples of such practices include: locating snow piles in upland areas; designating different disposal requirements for "clean" or "dirty" snow; providing an storage area with vegetated buffers or filtration through vegetated swales to settle out and recover solid materials, (such as traction material, pet waste, trash, etc.) for disposal.

C. Permittee Responsibilities

EPA regulations at 40 CFR §122.41 require the permittee to comply with all terms and conditions of a NPDES permit. See Part V.A of the permit.

EPA regulations allow that one or more of the SWMP measures may be implemented by an entity other than the permittee (*e.g.*, an organization which is not a regulated MS4 may implement a street sweeping program for a given permittee). See 40 CFR § 122.35(a). As such, Part II.A.4 of the permit allows the City to delegate the responsibility of implementing some or all of a required minimum control measure to another entity if: 1) the other entity in fact implements the control measure; 2) the particular control measure is at least as stringent as the corresponding permit requirement; and 3) the other entity agrees to implement the control measure on the permittee's behalf. Formal agreements are recommended in the regulation, however, this permit requires that the permittee enter into binding agreements with such outside parties to minimize any uncertainty about compliance with the permit. The City remains responsible for compliance with the permit obligations in the event the other entity fails to implement the control measure (or any component thereof).

EPA has concurrently proposed NPDES permits for storm water discharges from the other regulated MS4s owned and operated in the Coeur d'Alene Urbanized Area as listed below, and expects to issue all of these permits in the near future:

- Idaho Transportation Department District #1 (Permit #IDS-028223),
- City of Post Falls (Permit #IDS-028231),
- Lakes Highway District (Permit #IDS-028207) and
- Post Falls Highway District (Permit #IDS-028193).

To encourage partnerships and consistency among the regulated MS4s in the area, EPA has used its discretion to require similar minimum control requirements and implementation schedules for all regulated MS4s in the area. EPA acknowledges that since submitting the initial permit application, an MS4 operator may already be implementing one or more of the required control activities. Alternatively, in some situations EPA has proposed an activity and implementation schedule that defines a minimum SWMP action, but that goes beyond what the MS4 operator may have defined through their NPDES permit application. Through these permits for regulated MS4s in the Coeur d'Alene Urbanized Area, EPA has defined the minimum BMPs to control pollutants in storm water discharges to the MEP. EPA encourages all of the MS4 operators to work together to manage storm water discharges in a comprehensive and consistent fashion throughout the Coeur d'Alene Urbanized Area.

D. SWMP Requirements

The permit requires the City to develop, implement, and enforce a comprehensive SWMP designed to reduce pollutants to the MEP and to protect water quality. Regulations at 40 CFR §122.34 require the following six minimum pollution control measures to be included in a SWMP:

- Public Education and Outreach on Storm Water Impacts;
- Public Involvement and Participation;
- Illicit Discharge Detection and Elimination;
- Construction Site Storm Water Runoff Control;

- Post Construction Storm Water Management in New Development and Redevelopment; and
- Pollution Prevention/Good Housekeeping for Municipal Operations.

For each measure, the regulations specify certain required activities that must be implemented, and provide guidance on other BMPs to include in an adequate SWMP. EPA has also developed separate guidance documents to assist MS4 operators in developing their SWMP activities and determining appropriate measurable goals to be included in the SWMP.

The City's permit application, submitted in March 2003, and amended in February 2005 and November 2007, contains the various elements of the City's initial SWMP and identifies specific BMPs to accomplish each of the six minimum measures. Part II of the permit incorporates the required minimum actions, and also includes the specific activities set forth by the City in their permit application.

Milestones and compliance dates are identified in Part II.B and are summarized in tabular form in Part III of the permit. Dates by which the activities must be accomplished are derived directly from the City's application; however, in the interest of proposing permit requirements consistent with the other regulated MS4 permits for the area, EPA has used its discretion to identify compliance dates.

Part II.C of the permit requires the City to monitor and to target their SWMP activities to address the pollutants of concern in Lake Coeur d'Alene and Spokane River. The City may update its SWMP as described in Part II.D. EPA and IDEQ may jointly review and approve any plans or plan modifications submitted by the City. Part II.E of the permit specifies that areas annexed by the City during the permit term must be included in the SWMP within one year of annexation. Part II.F requires that sufficient resources be available to implement the activities of the SWMP. Part IV of the permit requires the City to conduct water quality and storm water discharge monitoring to characterize pollutant loading from the MS4 and submit annual reports to document program accomplishments. (See 40 CFR §122.34 (g)).

The following sections discuss the SWMP requirements in detail:

1. Public Education and Outreach (40 CFR §122.34(b)(1))

The City must implement a public education program to distribute educational materials to the community or conduct equivalent outreach activities about the impacts of storm water discharges on water bodies and steps the public can take to reduce pollutants in storm water runoff.

Since there is greater support for the SWMP as the public gains a better understanding of the reasons why the SWMP is necessary and important, an informed and knowledgeable community is crucial to the success of a SWMP. Public support is particularly beneficial when operators of small MS4s attempt to institute new funding initiatives for the program or seek volunteers to help implement aspects of the program. Education can lead to greater compliance with the local programs, as the public becomes aware of the personal responsibilities expected of them and others in the

community, including individual actions they can take to protect or improve the quality of area waters.

The City identified a schedule for conducting their public education activities in its permit application amendment. The City currently maintains a storm water information webpage, posted at http://www.cdaid.org/ which describes the City's efforts to improve and maintain drainage and to safeguard storm water quality.

EPA has proposed the minimum expectations for the public education program consistent with the proposed permit conditions for the other regulated MS4s in the area.

EPA encourages the City to work with the other regulated MS4 operators to accomplish these education activities. EPA believes that mutual cooperation and coordination will benefit both the permittees and the Coeur d'Alene area-audiences.

EPA requests comment on the breadth, scope and adequacy of the public education activities contained in Part II.B.1 of the permit, in light of the other actions required by the permit.

2. Public Involvement and Participation (40 CFR §122.34(b)(2))

The draft permit requires that all public participation efforts comply with the applicable requirements of state and local law. If given the opportunity to participate, members of the public generally will become more supportive of a program. EPA encourages MS4 operators to provide more opportunities for public participation, and to attempt to engage all groups serviced by the MS4.

EPA believes that the public can provide valuable input and assistance in the development of a successful SWMP. As such, the public should be given opportunities to play an active role in both the development and implementation of the SWMP. Broad public support is crucial to the success of a SWMP because citizens who participate in the development and decision making process may be less likely to raise legal challenges to the SWMP and are more likely to take an active role in its implementation. In addition, the community is a valuable intellectual resource that can provide a broader base of expertise and economic benefit. Citizens involved in the SWMP development process provide important cross-connections and relationships with other community and government programs that can be particularly valuable when trying to implement a SWMP on a watershed basis.

The City identified the following public involvement activities in its application amendment:

- Create and maintain a telephone hotline for citizen complaints
- Conduct at least one annual forum or open house to obtain input from the public:
- Sponsor community clean up activities; and

• Conduct a storm drain stenciling program.

The permit includes an additional requirement that all documents relevant to the City's SWMP and all Annual Reports be posted on a website sponsored by the City. This will ensure that the City continues to provide reasonable public access to storm water information.

EPA encourages the City to work cooperatively with other MS4 operators to coordinate efforts to engage citizens in the discussion of effective storm water management in the Coeur d'Alene Urbanized Area.

EPA requests comment on the breadth, scope and adequacy of the public involvement activities of Part II.B.2 of the permit, in light of the other actions required by the permit.

3. Illicit Discharge Detection and Elimination (40 CFR §122.34(b)(3))

This minimum measure requires the MS4 operator to detect and eliminate illicit discharges from their system. An illicit discharge is any discharge to a MS4 that is not composed entirely of storm water. There are some exceptions to this definition, such as fire fighting activities and discharges already authorized by another NPDES permit. Part I.C. of the draft permit lists the types of allowable non-precipitation, or "non-storm water" drainage, which can be discharged to the MS4, provided that the discharges are not significant contributors of pollutants to the MS4.

Discharges from MS4s often include wastes and wastewater from non-storm water sources. For example, a 1987 study conducted in Sacramento, California found that almost one-half of the water discharged from a local MS4 was not directly attributable to precipitation runoff. A significant portion of these dry weather flows were from illicit and/or inappropriate discharges and connections to the MS4.

Illicit discharges enter the system through either direct connections (*e.g.*, wastewater piping either mistakenly or deliberately connected to the storm drains) or indirect connections (*e.g.*, infiltration into the MS4 from cracked sanitary systems, spills collected by drain inlets, or paint or used oil dumped directly into a drain). Examples of other sources include, but are not limited to: sanitary waste water effluent from septic tanks; car wash waste waters; radiator flushing disposal; laundry waste waters; and improper disposal of auto and household toxic waste. The result can be untreated discharges that contribute high levels of pollutants, including heavy metals, toxics, oil and grease, solvents, nutrients, viruses, and bacteria to receiving water bodies. EPA studies have shown that pollutant levels from these illicit discharges can be high enough to significantly degrade receiving water quality and threaten aquatic, wildlife, and human health.

The regulations at 40 CFR §122.34(b)(3) contain four required components to this control measure. The MS4 operator must:

- a. Develop a map of the MS4 that shows the location of all outfalls and names of the receiving waters;
- b. Effectively prohibit discharges of non-storm water to the MS4 through the use of an ordinance or other regulatory mechanism, and provide for enforcement procedures and actions. EPA recognizes that some MS4 operators may not have the legal authority to pass an ordinance; therefore, the MS4 operators may evaluate their existing policies and procedures and use those policies and procedures in developing a regulatory mechanism;
- c. Develop and implement a plan to detect and address non-storm water discharges. EPA recommends that this plan contain procedures to identify the problem areas in the community, conduct screening of outfalls during dry weather, determine the source of the problem(s), remove the source if one is identified, and document the actions taken; and
- d. Inform public employees, businesses, and the general public of the hazards associated with illegal discharges and improper disposal of waste.

Guidance, including model ordinances, is available from EPA and other organizations to assist in the implementation of an illicit discharge detection and elimination program.

In its updated application, the City identified a schedule for implementing each of the activities listed above.

EPA has outlined the expected scope of the illicit discharge program to be conducted by the City including these activities in Part II.B.3 of the permit. EPA has elected to include a requirement for dry weather screening of storm water outfalls, consistent with the regulations at 40 CFR 122.34(b)(2)(iv). The permit allows the City to review its existing program and update the program over time to comply with this permit.

EPA is also proposing an additional requirement for the City to inventory all industrial facilities in their jurisdiction that discharge runoff to either the MS4s or directly to waters of the United States. The types of industrial facilities to be inventoried are those facility types listed in 40 CFR § 122.26(b)(14), and are summarized in Appendix D of this fact sheet. The inventory must consist of the facility name, facility location, outfall location, and NPDES permit status (*i.e.*, whether the facility has been permitted by EPA's NPDES Multi-Sector General Permit for Storm Water Discharges Associated with Industrial Activity, # IDR05-0000 (MSGP); an individual NPDES permit, or does not have NPDES permit coverage.) EPA intends this inventory activity to be mandatory for all regulated MS4 operators in Idaho. Information gathered by this activity will be used by EPA to contact and educate those facility operators who may be unaware of the federal permitting requirements for discharges of industrial storm water. In addition, this information can be used by the City to identify sources that may be contributing pollutants to the MS4.

EPA requests comment on the breadth, scope and adequacy of these illicit discharge detection and elimination activities, in light of the other actions required by the permit.

4. Construction Site Storm Water Runoff Control (40 CFR §122.34(b)(4))

MS4 operators are required to develop, implement and enforce a program to reduce pollutants in storm water runoff from construction activities that result in a land disturbance of greater than or equal to one acre. This program must also include controlling runoff from construction activity disturbing less than one acre if the construction is part of a larger common plan of development of sale that would disturb one acre or more.

Polluted storm water runoff from construction sites often flows to MS4s and ultimately is discharged into local rivers and streams. Sediment is usually the main pollutant of concern, as it has been demonstrated that sediment runoff rates from construction sites are typically 10 to 20 times greater than those of agricultural lands, and 1,000 to 2,000 times greater than those of forest lands. (64 FR 68728-68730, December 8, 1999). During a short period of time, construction sites can contribute more sediment to streams than can be deposited naturally during several decades. The resulting siltation, and the contribution of other pollutants from construction sites, can cause physical, chemical, and biological harm to nearby waters. For example, excess sediment can quickly fill rivers and lakes, requiring dredging and destroying aquatic habitats.

Although discharges from all construction sites disturbing more than one acre in Idaho are independently subject to the NPDES General Permit for Storm Water Discharges from Construction Activity, #IDR10-0000 (Construction General Permit or CGP) issued by EPA, this minimum program measure is necessary to enable the local MS4 operator to effectively and directly control construction site discharges into their MS4s. The regulations at 40 CFR §122.34(b)(4) contain four required program components. All regulated MS4 operators must incorporate the following elements into their local programs:

- a. An ordinance or other regulatory mechanism requiring proper sediment and erosion control, and proper waste management controls, at construction sites;
- b. Procedures for site plan review that considers potential water quality impacts;
- c. Procedures for site inspection and enforcement; and
- d. Procedures for the receipt and consideration of information submitted by the public.

In their permit application, the City identified the following activities:

- Adopt an enforceable ordinance for construction site runoff control;
- Initiate a construction site plan review and inspection process; and,
- Develop educational material for contractors and train city plan reviewers on erosion control practices.

In Part II.B.4 of the permit, EPA has outlined the scope of the required construction site runoff control program to comply with the minimum requirements of 40 CFR § 122.34(b)(4) and has incorporated the actions outlined by the City.

The City should modify existing ordinance or develop a new local ordinance (or other requirements) to ensure that local requirements are substantially similar to EPA's Construction General Permit. To further encourage consistent implementation of federal and local construction site runoff requirements, this permit requires the City to provide information regarding the EPA Construction General Permit to representatives of proposed new development and redevelopment. This information sharing can be accomplished by distributing EPA's existing brochures and directing construction site operators to EPA's web-based information regarding the CGP requirements. (This CGP information can be found online at http://www.epa.gov/npdes/stormwater/cgp.) Alternatively, the City may develop other appropriate means of providing such information to operators of new development or redevelopment sites. The City must also ensure that its own construction projects comply with the CGP.

EPA recommends that the City optimize coordination between different municipal offices and departments. For example, proposed site plans may be reviewed by a local planning board or other office, but that review may not currently include an evaluation of water quality concerns. The City should enhance communication and information sharing between the various municipal offices to ensure efficiency. Timely inspection and appropriate enforcement of pollution controls at construction sites are also crucial to minimizing the discharge of pollutants from active construction sites. The City may determine how construction site plan review and inspection oversight is best accomplished within its organization(s).

EPA encourages the City to work with the other MS4 operators to require consistent local requirements for construction projects throughout the area. For example, the City is currently a contributing member to the Panhandle Stormwater and Erosion Education Program (Panhandle SEEP). This program provides education and training on appropriate erosion and pollution control techniques to the construction industry and local governments in the five North Idaho counties. EPA encourages the City continue its support in the Panhandle SEEP to accomplish the goals of their SWMP.

EPA requests comment on the breadth, scope and adequacy of these construction site runoff control activities, in light of the other actions required by the permit.

5. Post Construction Storm Water Management in New and Redevelopment (40 CFR §122.34(b)(5))

Post-construction storm water management controls are necessary because runoff from newly developed land can significantly affect receiving water quality. Specifically, as runoff flows over areas altered by development, it can pick up sediment and chemicals such as oil and grease, pesticides, heavy metals, and nutrients (*i.e.*, nitrogen and phosphorus). These pollutants often become suspended in runoff and are carried to receiving waters, such as lakes, ponds, and streams.

Post-construction storm water runoff also increases the quantity of water delivered to the receiving waters during storms. Increased impervious surfaces interrupt the natural cycle of gradual percolation of water through vegetation and soil. Instead, water is collected from surfaces such as asphalt and concrete, and routed to drainage systems where large volumes of runoff quickly flow to the nearest receiving water. The effects of this process include stream bank scouring and downstream flooding, which often lead to a loss of aquatic life and damage to property.

This control measure applies in areas undergoing new development or redevelopment and that disturb more than one acre of land, including projects that are less than one acre that are part of a larger common plan of development or sale that disturbs more than one acre. The term "redevelopment" refers to alterations of a property that change the "footprint" of a site or building in such a way that results in the disturbance of one or more acres. (64 Fed. Reg. at 68760, December 8, 1999.) Many studies indicate that prior planning and design to minimize pollutants in post-construction storm water discharges is the most cost-effective storm water management approach.

The MS4 operator must implement and enforce a program to reduce pollutants to the MEP in post-construction runoff from areas of new development and redevelopment. This measure applies, at a minimum, to newly developed project areas greater than or equal to one acre in size. The permittee must:

- a. Develop and implement locally appropriate strategies that include a
 combination of structural and/or nonstructural BMPs requirements.
 Non-structural requirements include, but are not limited to, planning,
 zoning, and other local requirements such as buffer zones. Structural
 controls include, but are not limited to, the use of storage, infiltration
 basins, or vegetative practices such as rain gardens or artificial wetlands;
- b. Adopt an ordinance or other regulatory mechanism to address postconstruction discharges; and
- c. Ensure adequate long-term operation and maintenance of these BMPs.

The City's NPDES permit application outlines a schedule for implementing the required actions. The City of Coeur d'Alene currently enforces a storm water management ordinance (City Code, Chapter 13.30) to require the use of storm water management techniques based upon natural on-site treatment and recycling of storm water.

EPA encourages the City to consider using a variety of low impact development (LID) practices and green infrastructure for controlling storm water runoff volume and reducing pollutant loadings to receiving waters. In general, LID measures are more cost effective and require less maintenance than conventional, structural storm water controls. Information on LID can be found through the internet, in particular through the EPA website at http://www.epa.gov/nps/lid/index.html. Green infrastructure approaches infiltrate, evapotranspirate or reuse stormwater, with significant utilization of soils and vegetations versus traditional conveyance and storage structures. Green infrastructure includes, but is not limited to, green roofs, rain gardens, vegetated swales, pocket wetlands, etc. *See* Memorandum to EPA Regional Administrators from Benjamin Grumbles, Assistant Administrator, re: Using Green Infrastructure to Protect Water Quality in Stormwater, CSO, Nonpoint Source, and other Water Programs, dated March 5, 2007. Information on green infrastructure can be found on EPA's website at http://www.epa.gov/npdes/greeninfrastructure.

Proper installation and maintenance of such permanent storm water controls are vital to reducing pollutant loading to receiving waters. The permit requires that the City develop the means to ensure effective installation and operation of such techniques.

EPA requests comment on the breadth, scope and adequacy of the post construction requirements and activities of Part II.B.5 of the permit, in light of the other actions required by the permit.

6. Pollution Prevention and Good Housekeeping (40 CFR §122.34(b)(6))

This control measure requires operators to implement an operation and maintenance program to prevent or reduce pollutant runoff from activities conducted by the municipality. The MS4 operator must examine and subsequently alter their own actions to reduce the amount and type of pollution that: (1) collects on streets, parking lots, open spaces, storage and vehicle maintenance areas, that may be discharged into local waterways; and (2) results from actions such as environmentally damaging land development and flood management practices or poor maintenance of storm sewer systems. Activities associated with maintenance of parks and open spaces, as well as fleet and building maintenance, must also be considered for possible water quality impacts. While this measure is meant primarily to improve or protect receiving water quality by improving municipal or facility operations, it can also result in a cost savings for the MS4 operator, since proper and timely maintenance of MS4s can help avoid repair costs from damage caused by age and neglect.

As part of this control measure, the City must evaluate existing maintenance activities, schedules, and inspection procedures for appropriate controls to reduce floating debris and other pollutants. Using this evaluation, the City must improve operations as necessary to reduce or eliminate polluted discharges from areas under their control, including, for example, from public roads, municipal parking lots, maintenance and storage yards, waste transfer stations, and salt/sand storage locations.

The permit does not specify particular housekeeping BMPs, nor does it specify a frequency for any BMPs. It is expected that the City will determine the appropriate housekeeping BMPs that are necessary to protect water quality, and will train their employees on proper techniques to ensure such activities are accomplished.

EPA has proposed in Part II.B.6 that the City review and update their operations and maintenance programs to optimize continued water quality protection, and to provide annual training for appropriate employees regarding these optimum practices.

EPA has also proposed that the City develop site-specific storm water pollution prevention plans for the City maintenance/street department and the wastewater treatment plant. Storm water discharges from such industrial activities conducted by the City must be permitted, as these activities meet the definition of "stormwater associated with industrial activity" found at 40 CFR 122.26(b)(14); see Appendix D. EPA is proposing to authorize discharges from these City owned facilities under this permit. As an alternative, storm water discharges from the the City's operation of the maintenance facility and wastewater treatment plant can be authorized separately through EPA's Multi-Sector General Permit.

EPA requests comment on the breadth, scope and adequacy of the operation and maintenance/good housekeeping requirements and activities of Part II.B.6 of the permit, in light of the other actions required by the permit.

7. Discharges to Water Quality-Impaired Receiving Waters

All NPDES permits must include requirements necessary to achieve state water quality standards. (See 40 CFR 122.44(d)). This permit contains narrative limits to achieve the Idaho water quality standards to the maximum extent practicable. Based on the water quality impairment in the Lake Coeur d'Alene and the Spokane River, EPA has proposed in Parts II.C and IV.A of the permit that the City begin a monitoring program to estimate and quantify pollutant loading from the City's MS4. The City must also identify in the first Annual Report how the actions taken through the SWMP will be targeted to prevent the discharge of the pollutants of concern to receiving waters. The pollutants of concern for the receiving waters in the Coeur d'Alene Urbanized Area are metals, sediment, nutrients, dissolved oxygen, PCBs, and temperature. Further discussion of the monitoring requirement is contained in Section V.F of this fact sheet.

8. Reviewing and Updating the SWMP

The SWMP is the set of structural and nonstructural actions and activities used by the permittee to reduce the discharge of pollutants from the MS4 to the MEP and to protect water quality. Minor changes and adjustments to the various SWMP elements are expected and may be necessary to more successfully adhere to these goals and the requirements of this permit. EPA has determined that minor changes to the SWMP shall not constitute the need for permit modifications as defined in the regulations at 40 CFR § 122.62. Part II.D of the permit describes procedures to be used to perform additions and minor changes to the SWMP. The permit does not allow the City to remove elements in the SWMP that are required through permit conditions or regulatory requirements. Both EPA and IDEQ will review any changes to the SWMP requested by the City. If the requested changes are found to be major modifications to the permit, as defined in 40 CFR § 122.62(a), then EPA will notify the City and comply with permit modification procedures, including public notice procedures.

9. Transfer of Ownership, Operational Authority or Responsibility for SWMP Implementation

Through Part II.E of the permit, EPA does not intend to mandate a permit modification should the City annex additional lands or accept the transfer of operational authority over portions of the MS4. Implementation of appropriate SWMP elements for these additions (annexed land or transferred authority) is required. The City must notify EPA of any such additions or transfers in the Annual Report(s). EPA may require a modification to the permit based on such new information pursuant to 40 CFR §§ 122.61 and 122.62.

10. SWMP Resources

Part II.F of the permit requires the City to provide adequate support to implement SWMP activities. Compliance with Part II.F will be demonstrated by the City's ability to fully implement the SWMP and other permit requirements as scheduled. In 2002, the City adopted Ordinance No. 3177 creating a storm water utility which provides funding for drainage improvements, maintenance, and monitoring. The permit does not require specific funding or staffing levels, thus providing the City the ability and incentive to adopt the most efficient and cost effective methods to comply with permit requirements.

E. Schedule for SWMP Implementation and Compliance

Part III of the permit summarizes the schedule for SWMP implementation and compliance.

F. Monitoring, Recordkeeping and Reporting Requirements

40 CFR §122.34(g) requires MS4 operators to evaluate program compliance, the appropriateness of BMPs in their SWMPs, and progress towards meeting their SWMP goals. These requirements have been included in Part IV of the permit.

Although EPA's Phase II storm water regulations do not explicitly require MS4s to conduct analytical monitoring, EPA acknowledges that such water quality monitoring may be necessary in order to support documentation of compliance with permit conditions and/or water quality standards. EPA expects that such monitoring will be done in identified locations for relatively few pollutants of concern. (See 64 FR 68769, December 8, 1999). In addition, where TMDLs have been established, NPDES permits must contain BMPs to accomplish the applicable WLAs, as well as monitoring to measure whether those BMPs are sufficient to meet the required WLA. See "Establishing Total Maximum Daily Load Wasteload Allocations for Storm Water Sources and NPDES Permit Requirements Based on Those WLAs," EPA Memorandum, dated November 22, 2002.

Although there are no approved TMDLs establishing WLAs for the City's MS4 discharges, EPA has determined that monitoring of municipal storm water discharges is appropriate for those MS4s discharging to the Spokane River, Lake Coeur d'Alene, and associated tributaries. According to the City's permit application, storm water is discharged from the MS4 outfalls to these water bodies. As previously discussed, these water bodies are listed in Idaho as water quality impaired for the following pollutants: metals, nutrients, sediment and temperature. The Spokane River is also listed in Washington for dissolved oxygen, and PCBs. There is currently no existing information concerning the quality of the MS4 discharges to these impaired water bodies.

Furthermore, IDEQ and various stakeholders are developing a Coeur d'Alene Lake Management Plan to address nutrient loading to Coeur d'Alene Lake. Current research and information on Lake Coeur d'Alene indicate that maintaining an oxygenated condition in the bottom waters minimizes the release of dissolved metals from the sediments to the overlying waters. IDEQ is therefore interested in monitoring discharges to the Lake and Spokane River for both nutrients and metals to better define pollutant loading from various sources.

Given the impairment listings for the water bodies receiving the City's MS4 discharges, IDEQ's interest in monitoring for discharges to the Lake and Spokane River, and the current lack of information regarding the quality and quantity of the MS4 discharges, EPA has proposed an analytical monitoring program to estimate pollutant loading from the City's MS4. This proposal is consistent with permit requirements proposed by EPA for MS4 discharges from the City of Post Falls and Idaho Transportation Department District #1 (See NPDES Permits # IDS-028231 and #IDS028233).

The purpose of the monitoring program is to characterize the quality of the City's MS4 discharges. This information will be used to establish a baseline from which EPA can evaluate the effectiveness of controls required in the permit and may provide a basis for revised management measures in the future. Combined with flow measurements, approximate

pollutant loading from the MS4 can be estimated, which will be used by IDEQ to refine the TMDL assessments and by EPA to help determine whether state standards are being met.

EPA has identified monitoring objectives and specific minimum parameters and frequency to be monitored based on the pollutants of concern for waters within the Coeur d'Alene area as identified by IDEQ and Washington Department of Ecology in their respective water bodsy assessment reports. EPA's NPDES Storm Water Sampling Guidance Document (EPA 833-B-92-001) provides detailed guidance for the basic elements of storm water monitoring program design.

The City must develop a quality assurance plan that is consistent with the 2007 Quality Assurance Plan developed for the Coeur d'Alene Lake Management Plan. (This plan can be found at the following website:

http://www.deq.idaho.gov/water/data_reports/surface_water/water_bodies/cda_lake_mgmt_pl_an.cfm) The City may identify specific locations for outfall and receiving water sampling provided the program meets the minimum specifications as outlined in the permit. EPA encourages the City of Coeur d'Alene to work with the other regulated MS4s and other partners where possible to accomplish this storm water outfall and water quality monitoring.

EPA requests public comment on the scope and breadth of the monitoring program proposed in Part IV of the permit in light of other requirements of the permit. EPA requests comment on the manner and type of analytical monitoring that the City should be required to conduct to define pollutant loading from MS4 discharges originating within the City's jurisdiction.

Part IV.B requires the permittee to keep all required records required by this permit for a period of at least five years. Records must be submitted only when requested by EPA. The City's SWMP materials must also be available to the public; MS4 operators may charge a reasonable fee for copies, and may require a member of the public to provide advance notice of their request.

Part IV.C of the permit describes the expected content of the Annual Reports, as required by 40 CFR §122.34(g)(3). EPA is requiring these reports to be submitted to both EPA and IDEQ at the addresses listed in Part IV.D. The Annual Reports must contain an evaluation of the SWMP for compliance with the terms of the permit, an evaluation of the effectiveness of the practices used by the City, and progress towards achieving the pollutant reductions to the MEP. The Annual Report must also contain a detailed summary of activities conducted over the previous 12 month period and any information that has been collected and analyzed, including any and all types of data and discharge monitoring reports, copies of written policies, ordinances, education materials or other materials developed as part of the SWMP. The City must indicate what activities are planned for the next reporting cycle, and discuss any changes to either BMPs or measurable goals, and if necessary must indicate if any minimum control measure or measurable goal is the responsibility of another entity.

Appendix E of this fact sheet contains a suggested format for the Annual Report. To conserve resources, EPA will accept the Annual Report document in a readily accessible electronic format, such as Adobe Acrobat or other commonly available word processing

program, and the documents may be sent to EPA on CD-ROM. The City must post the materials on an accessible website as required in Part II.B.2. The City should note that the signed certification statement required for all reports submitted to EPA must be printed and submitted in hard copy. Any documents comprising the Annual Report may accompany the signed certification statement and be submitted electronically on CD-ROM.

EPA requests public comment on all aspects of the monitoring and reporting requirements as proposed in the permit in light of the other actions required by this permit.

G. Standard Permit Conditions

Parts V and VI of the permit contain standard regulatory language that must be included in all NPDES permits, consistent with 40 CFR § 122.41. Because they are regulations, they cannot be challenged in the context of an NPDES permit action. This standard regulatory language covers requirements such as monitoring, recording, reporting requirements, compliance responsibilities, and other general requirements.

VII. Other Legal Requirements

A. Endangered Species Act

The Endangered Species Act requires federal agencies to consult with the National Oceanic and Atmospheric Administration – National Marine Fisheries Service (NOAA-Fisheries) and the U.S. Fish and Wildlife Service (USFWS) if their actions could beneficially or adversely affect any threatened or endangered species.

EPA is currently evaluating the potential effects of the storm water discharges from the City of Coeur d'Alene and other regulated MS4s on listed endangered and threatened species in the vicinity of the Coeur d'Alene Urbanized Area; EPA has not yet completed its Biological Evaluation and determination whether issuance of this permit is likely to adversely affect any threatened or endangered species. EPA expects to complete its evaluation in the near future and will consult with NOAA-Fisheries and USFWS as required by the Endangered Species Act.

B. Essential Fish Habitat

Essential fish habitat (EFH) is the waters and substrate (sediments, etc.) necessary for fish to spawn, breed, feed, or grow to maturity. The Magnuson-Stevens Fishery Conservation and Management Act (January 21, 1999) requires EPA to consult with the NOAA-Fisheries when a proposed discharge has the potential to adversely affect (reduce quality and/or quantity of) EFH. Because of the location of these municipal storm water discharges, EPA has tentatively determined that the issuance of these permits will not affect any EFH species in the vicinity of the discharges, therefore consultation is not required for this action.

C. National Historic Preservation Act

With regard to the National Historic Preservation Act, EPA believes that the reduction of pollutants in runoff from the MS4 will not result in the disturbance of any site listed or eligible for listing in the National Historic Register. Therefore, EPA believes that the actions associated with this permit are in compliance with the terms and conditions of the National Historic Preservation Act. If the City of Coeur d'Alene engages in any activity which meets all of the following criteria, the City must consult with and obtain approval from the State Historic Preservation Office prior to initiating the activity:

- 1) the permitted entity is conducting the activity in order to facilitate compliance with this permit;
- 2) the activity includes excavation and/or construction; and
- 3) the activity disturbs previously undisturbed land.

Some examples of activities subject to this permit condition and the above criteria include, but are not limited to: retention/detention basin construction; storm drain line construction; infiltration basin construction; dredging; and stabilization projects (*e.g.*, retaining walls, gabions). The requirement to submit information on plans for future earth disturbing is not intended for activities such as maintenance and private development construction projects.

D. State Certification of the Draft Permit

Concurrent with the public notice of today's draft permit, EPA is formally requesting state certification of the permit, as required by Section 401(a)(1) of the CWA 33 USC § 1341 (a)(1), and 40 CFR §124.53. IDEQ has provided a draft certification, which is included in Appendix C of this fact sheet. Persons wishing to comment on the draft State Certification should submit written comments by the public notice expiration date indicated at the beginning of this fact sheet to: Regional Administrator, Idaho Department of Environmental Quality, Coeur d'Alene Regional Office, 2110 Ironwood Parkway, Coeur d'Alene, ID 83814.

References Used in this Permitting Decision

National Oceanic and Atmospheric Administration's Western Regional Climate Center http://www.wrcc.dri.edu/

U.S. EPA, 2006. *National Management Measures to Control Nonpoint Source Pollution from Urban Areas*, EPA-841-B-05-004, Office of Water.

U.S. EPA, 2004. *The Use of Best Management Practices in Urban Watersheds*, EPA-600-R-04-184, Office of Research and Development.

U.S. EPA, 2002. Memorandum: <u>Establishing Total Maximum Daily Load Wasteload Allocations for Storm Water Sources and NPDES Permit Requirements Based on Those WLAs, Office of Water, November 2002.</u>

U.S. EPA, October 2000. *National Menu of BMPs for Storm Water Phase II* http://cfpub.epa.gov/npdes/stormwater/menuofbmps/menu.cfm

U.S. EPA, October 2001. *Measurable Goals Guidance for Phase II Small MS4s*. http://cfpub.epa.gov/npdes/stormwater/measurablegoals/index.cfm

U.S. EPA, Regulations for Revision of the Water Pollution Control Program Addressing Storm Water Discharges (e.g, Phase II Storm Water Regulations), 64 Fed. Reg. 68722 -68851, December 8, 1999

- Discussion of the impacts of urban runoff on waters of the United States: 64 FR 68725-27
- Discussion of Construction site impacts: 64 Fed. Reg. at 68728-68730
- Summary of findings from the Nationwide Urban Runoff Program: 64 FR 68726
- Discussion of narrative effluent limitations: 64 Fed. Reg. 68753
- Discussion of Maximum Extent Practicable standard for MS4s: 64 FR 68754
- Effects of construction activities on water quality: 64 FR 68728 68731
- Post-Construction Storm Water Management: 64 FR 68725-68728 and 68759

40 CFR Part 122, specifically 40 CFR §§ 122.30-35.

U.S. EPA 1983. Results of the Nationwide Urban Runoff Program, Executive Summary, Office of Water, Washington D.C.

U.S. EPA 1992. NPDES Stormwater Sampling Guidance Document, Office of Water, Washington D.C. EPA 833-B-92-001

U.S. EPA, 1999. *Report to Congress on the Phase II Storm Water Regulations*, Office of Water, Washington D.C. EPA-833-R-99-001

State of Idaho's Water Quality Standards:

Idaho Department of Environmental Quality Website:

http://www.deq.state.id.us/water/data reports/surface water/monitoring/standards.cfm

IDAPA 58.01.02: http://adm.idaho.gov/adminrules/rules/idapa58/0102.pdf

- Idaho's 2002 Integrated Report [CWA §§ 303(d) and 305(b)]: http://www.deq.state.id.us/water/data_reports/surface_water/monitoring/integrated_report.cfm
- Idaho's Catalog of Stormwater Best Management Practices for Idaho Cities and Counties http://www.deq.state.id.us/water/data_reports/storm_water/catalog/
- Hipsey M.R., R. Alexander, and C.J. Dallimore. 2007. Simulation model to evaluate Coeur d'Alene Lake's response to watershed remediation: Volume 2: water quality modeling using ELCOM-CAEDYM. Centre for Water Research University of Western Australia, final report for EPA CWA grant.
- Kuwabara, J.S., J.L. Carter, B.R. Topping, S.V. Fend, P.F. Woods, W.M. Berelson, and L.S. Balistrieri. 2003. Importance of sediment-water interactions in Coeur d'Alene Lake, Idaho, USA: management implications. Environmental Management, Vol. 32, No. 3, pp. 348-359.
- Kuwabara, J.S., B.R. Topping, P.F. Woods, J.L. Carter, and S.W. Hager. 2006. Interactive effects of dissolved zinc and orthophosphate on phytoplankton from Lake Coeur d'Alene, Idaho. U.S. Geological Survey, Scientific Investigations Report 2006-5091, Menlo Park, CA. 26 p.
- Toevs G.R., M.J. Morra, M.L. Polizzotto, D.G. Strawn, B.C. Bostick, and S. Fendorf. 2006. Metal(loid) diagenesis in mine-impacted sediments of Lake Coeur d'Alene, Idaho. Environmental Science & Technology, Vol. 40, No. 8, pp. 2537-2543.

Washington Department of Ecology's website:

Water Quality Standards - Washington Administrative Code 173-201A-130:

http://www.ecy.wa.gov/pubs/0610091.pdf

2004 Water Quality Assessment:

http://www.ecy.wa.gov/programs/wq/303d/2002/2002-index.html

Cleland, B. 2007. TMDL Development from the "Bottom Up" – Part IV: Connecting to Stormwater Management Programs. National TMDL Science and Policy 2007. WEF Speciality Conference. Bellevue, WA.

Pitt, R., M. Lalor, R. Field, D.D. Adrian and D. Barbe. 1993. *Investigation of Inappropriate Pollutant Entries into Storm Drainage Systems: A User's Guide*. US EPA Office of Research and Development, EPA/600/R-92/238

New England Interstate Water Pollution Control Commission, 2003. *Illicit Discharge Detection and Elimination Manual: A Handbook for Municipalities*.

Center for Watershed Protection, and Pitt, R.M., October 2004. *Illicit Discharge Detection and Elimination – A Guidance Manual for Program Development and Technical Assessments*.

Low Impact Development Information: http://www.epa.gov/owow/nps/lid/lid.pdf

U.S. EPA, 2007. Reducing Stormwater Costs through Low Impact Development (LID) Strategies and Practices, EPA 841-F-07-006, http://www.epa.gov/owow/nps/lid/costs07/

Panhandle Stormwater and Erosion Education Program: http://plrcd.org/SEEP/index.htm

Appendix A - Statutory and Regulatory Background

Storm water is the surface runoff that results from precipitation events and snow melt. Storm water flowing across land surfaces may contain or mobilize high levels of contaminants. Under most natural conditions, storm water runoff is slowed and filtered as it flows through vegetation and wetlands. These flows soak into the ground, gradually recharging groundwater, and eventually seep into receiving waters.

Urban development has significantly altered the natural infiltration capability of the land, and often generates a host of pollutants that are associated with the activities of dense populations. This developed area in turn causes an increase in storm water runoff volumes and pollutant loadings in the storm water discharged to receiving waters. Urban development increases the amount of impervious surface in a watershed, as naturally vegetated areas are replaced with parking lots, roadways, and commercial, industrial, and residential structures. These surfaces inhibit rainfall infiltration into the soil and reduce evaporation and transpiration, thereby increasing the amount of precipitation which is converted to runoff. Storm water and snow melt runoff washes over impervious surfaces, picking up pollutants while gaining speed and volume because of the inability to disperse and filter into the ground.¹

Uncontrolled storm water discharges from areas of urban development can negatively impact receiving waters by changing the physical, biological and chemical composition of the water, resulting in an unhealthy environment for aquatic organisms, wildlife and humans. The Nationwide Urban Runoff Program (NURP), conducted by EPA between 1978 through 1983, demonstrated that storm water runoff is a significant source of pollutants. The study indicated that discharges from separate storm sewer systems draining from residential, commercial and light industrial areas carried more than 10 times the annual loadings of total suspended solids (TSS) than discharges from municipal sewage treatment plants providing secondary treatment. The study also identified a variety of other contaminants, such as oil and grease, copper, lead, and zinc, that were detected frequently at levels of concern. Numerous other studies and reports have confirmed the average pollutant concentration data collected in the NURP study.²

EPA's report entitled "National Water Quality Inventory, 1998 Report to Congress" concludes that storm water related discharges from both non-point and point sources remain the leading causes of existing water quality impairments.

More information and copies of documents with additional information on environmental impacts of storm water discharges are available via EPA's storm water web page, http://www.epa.gov/npdes/stormwater.

In 1987, Congress amended the Clean Water Act (CWA) and added Section 402(p). This section requires a comprehensive program for addressing storm water discharges through the National Pollutant Discharge Elimination System (NPDES) program. Specifically, CWA §402(p)(1) and (2) require NPDES discharge permits for the following five categories of storm water discharges:

- 1. Discharges permitted prior to February 4, 1987;
- 2. Discharges associated with industrial activity;
- 3. Discharges from large Municipal Separate Storm Sewer Systems (MS4s) serving a population of 250,000 or more;

¹ 64 Fed. Reg. 68725-27 (December 8, 1999)

² U.S. EPA 1983. *Results of the Nationwide Urban Runoff Program, Executive Summary*, Office of Water, Washington D.C.; and 64 FR 68726 (December 8, 1999).

- 4. Discharges from medium MS4s serving a population of 100,000 but less than 250,000; and
- 5. Discharges judged by the NPDES permitting authority to be significant contributor of pollutants or which contribute to a violation of a water quality standard.

CWA §402(p)(3) requires that industrial storm water discharges meet technology-based requirements and any more stringent requirements necessary to meet water quality standards. Municipal storm water discharges, however, are held to different standards. This section also specifies a new technology-related level of control for pollutants in the municipal discharges, namely, control to the maximum extent practicable (MEP). Permits for MS4 discharges may be issued on a system or jurisdiction-wide basis, and must effectively prohibit non-storm water discharges into the sewer system. Such permits must also require controls to reduce pollutant discharges to the maximum extent practicable including best management practices (BMPs), and other provisions as the EPA determines to be appropriate for the control of such pollutants. Currently, EPA believes that water quality-based controls, implemented with BMPs through an iterative process, are appropriate for the control of pollutants for storm water discharges from municipalities.

CWA §402 (p)(5) required EPA to conduct additional studies on the impacts of storm water and submit a report to Congress. The purpose of the report was to identify unregulated sources of storm water discharges, determine the nature and extent of pollutants in the discharges, and establish procedures and methods to mitigate the impacts of those discharges on water quality. EPA published this report on December 8, 1999,³ and recommended the following:

- a. Establish a phased compliance with water quality standards approach for discharges from municipal separate storm sewer systems, with priority on controlling discharges from municipal growth and development areas;
- b. Clarify that the MEP standard should be applied in a site-specific, flexible manner, taking into account cost considerations as well as water quality effects;
- c. Provide an exemption from the NPDES program for storm water discharges from industrial facilities where there are no activities where significant material is exposed to storm water;
- d. Provide extensions to the statutory deadline to complete implementation of the NPDES program for the storm water program;
- e. Target urbanized areas for the requirements in the NPDES program for storm water; and
- f. Provide control of discharges from inactive and abandoned mines located on federal lands.

CWA §402(p)(6) requires that EPA provide a comprehensive program that designates and controls additional sources of storm water discharges to protect water quality. EPA regulations promulgated under the authority of section 402(p)(6) are commonly referred to as the "Phase II storm water regulations" and were published by EPA on December 8, 1999 (64 Fed. Reg. 68722-68851). ⁴ Additional sources regulated during this second phase of the storm water program include municipal storm water discharges from urbanized areas defined by the

³ Report to Congress on the Phase II Storm Water Regulations, EPA-833-R-99-001.

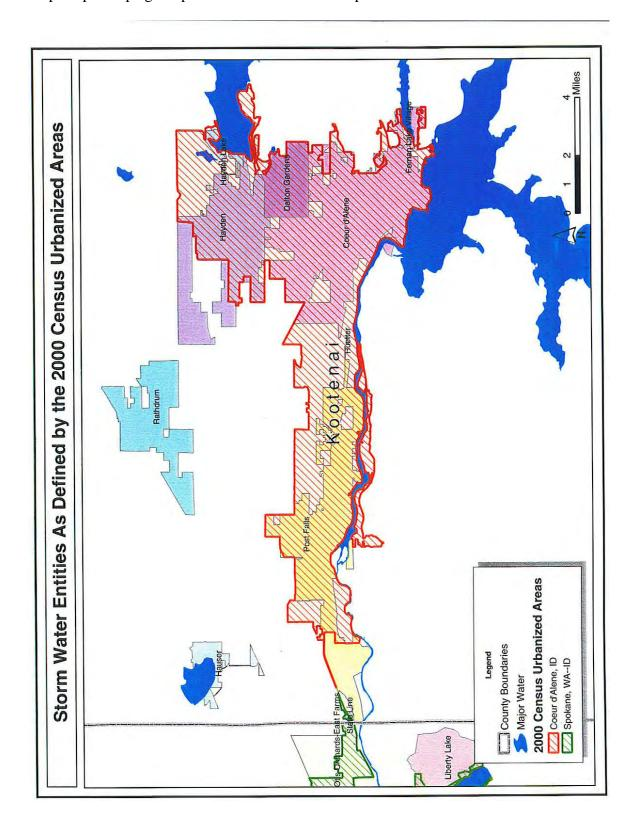
⁴ 40 CFR §§ 122.30-35.

Decennial Census, and discharges from construction activities with land disturbances greater than or equal to one acre and less than five. (Requirements for construction-related discharges are addressed through other NPDES permits issued by EPA Region 10; more information on requirements for storm water from construction sites can be found at http://www.epa.gov/npdes/stormwater/cgp.)

The draft permit associated with this fact sheet implements the requirements of the Phase II storm water program for small municipal separate storm sewer systems in urbanized areas, and requires the permittee to initiate a comprehensive storm water quality management program. As provided under 40 CFR §122.34(a), the permit allows up to five years during this first permit term for the permittee to fully develop and implement the storm water management program.

Appendix B - Coeur d'Alene Urbanized Area Map

Detailed maps of the Coeur d'Alene Urbanized Area can be viewed on-line at http://cfpub1.epa.gov/npdes/storm Water/urbanmapresult.cfm?state=ID



Appendix C – Draft Clean Water Act § 401 Certification from Idaho DEQ





2110 Ironwood Parkway • Coeur d'Alene, Idaho 83814 • (208) 769-1422

C.L. "Butch" Otter, Governor Toni Hardesty, Director

January 30, 2008

Mr. Michael Lidgard U.S. Environmental Protection Agency Region 10 1200 6th Avenue, OW-130 Seattle, WA 98101

RE: Draft 401 Water Quality Certification for the City of Coeur d'Alene Municipal Separate Storm Sewer System (MS4) NPDES Permit # IDS-028215.

Dear Mr. Lidgard,

The State of Idaho Department of Environmental Quality (Department) has reviewed the proposed MS4 permit for the City of Coeur d'Alene. This letter will serve as the Department's draft Water Quality Certification.

DRAFT WATER QUALITY CERTIFICATION

Based on the Department's review of the referenced permit, the Department certifies, pursuant to the provisions of Section 401 of the Federal Water Pollution Control Act (Clean Water Act) as amended, 33USC Section 1341, and Idaho Code Sections 39-101 et. seq., and 39-3601 et. seq., that if the permittee complies with the terms and conditions as written in Permit #IDS 028215, then there is a reasonable assurance that the authorized discharges of storm water will comply with applicable requirements of Sections 301, 302, 306 and 307 of the Clean Water Act.

This §401 Certification decision may be appealed pursuant to the Idaho Environmental Protection and Health Act, Idaho Code § 39-107(5) and the Idaho Administrative Procedure Act. Such an appeal is a prerequisite to any district court action and must be initiated by filing a petition for a contested case in accordance with the Rules of Administrative Procedure before the Department of Environmental Quality Board

Mr. Michael Lidgard January 30, 2008 Page 2

(IDAPA 58.01.23) within thirty-five (35) days of the date of the Department's decision regarding the 401 certification.

Questions regarding this certification can be directed to June Bergquist at 208/666-4605 or e-mail to: june.bergquist@deq.idaho.gov.

Sincerely,

Dan Redline, Acting Regional Administrator

Coeur d'Alene Regional Office

Barry Burnell, DEQ Doug Conde, DEQ

Appendix D– Sectors of Industrial Activity That Require NPDES Permit Coverage for Storm Water Discharges

The term "Storm Water Discharges Associated with Industrial Activity," defined in federal regulations at 40 CFR §122.26(b)(14)(i)-(xi), indicates which industrial facilities are potentially subject to the storm water permit program. Definitions of the 11 industrial categories use either SIC (Standard Industrial Classification) codes or narrative descriptions to characterize the activities. Table D-1 is a summary list of industrial activities listed in the regulations, provided for informational purposes only. Table D-2 contains a decision tree for determining which facilities must have NPDES permit coverage. More information can be obtained through EPA's website at http://www.epa.gov/npdes/stormwater/msgp or by contacting EPA Region 10 directly.

Category (i)

Facilities subject to a storm water effluent limitation guideline, new source performance standards, or toxic pollutant effluent standards under 40 CFR subchapter N (except facilities with toxic pollutant effluent standards which are exempted under category (xi)). These types of facilities include the following:

40 CFR Subchapter N

- 405 Dairy products processing
- 406 Grain mills
- 407 Canned & preserved fruits & vegetable*
- 408 Canned & preserved seafood processing
- 409 Beet, crystalline & liquid cane sugar
- 410 Textile mills
- 411 Cement manufacturing
- 412 Feedlots
- 414 Org. Chem plastics & synthetic fibers
- 415 Inorganic chemical manufacturing *
- 417 Soap and detergent manufacturing
- 418 Fertilizer manufacturing
- 419 Petroleum refining
- 420 Iron and steel manufacturing
- 421 Nonferrous metal manufacturing
- 422 Phosphate manufacturing *
- 423 Steam electric power
- 424 Ferroalloy manufacturing *
- 425 Leather tanning and finishing
- 426 Glass manufacturing *
- 427 Asbestos manufacturing
- 428 Rubber manufacturing
- 429 Timber products processing
- 430 Pulp, paper, and paperboard*
- 431 Builder's paper and board mills
- 432 Meat products
- 433 Metal finishing
- 434 Coal Mining *
- 436 Mineral mining & processing *
- 439 Pharmaceutical manufacturing *
- 440 Ore mining & dressing *
- 443 Paving and roofing materials
- 446 Paint formulating
- 447 Ink formulating
- 455 Pesticide Chemicals *
- 458 Carbon Black manufacturing
- 461 Battery manufacturing
- 463 Plastics molding and forming

- 464 Metal molding and casting
- 465 Coil coating
- 466 Porcelain enameling
- 467 Aluminum forming
- 468 Copper forming *
- 469 Electrical & electronic component
- Nonferrous metal forming & powders

Category (ii)

Facilities classified by the following SIC codes:

- lumber and wood products (except 2434 wood kitchen cabinets, see (xi))
- paper & allied products (except 265 paperboard containers, 267 converted paper, see (xi))
- 28 chemicals & allied products (except 283 drugs, see (xi))
- 29 petroleum & coal products
- 311 leather tanning & finishing
- 32 stone, clay & glass production (except
- products of purchased glass, see (xi))
- primary metal industry
- 3441 fabricated structural metal
- ship and boat building and repair

Category (iii) Mineral Industry

Facilities classified as SIC codes 10-14 including active or inactive mining operations, and oil and gas exploration, production, processing, or treatment operations, or transmission facilities that discharge storm water contaminated by contact with or that has come into contact with, any overburden, raw material, intermediate products, finished products, byproducts or waste products located on the site of such operations (inactive mining operations are mining sites that are not being actively mined, but which have an identifiable owner/operator; inactive mining sites do not include sites where mining claims are being maintained prior to disturbances associated with the extraction, benefication, or processing of mined materials, nor sites where minimal activities are undertaken for the sole purpose of maintaining a mining claim).

SIC Code

- metal mining (metallic mineral/ores)
- 12 coal mining
- oil and gas extraction
- 14 non-metallic minerals except fuels

Category (iv) Hazardous Waste

Hazardous waste treatment, storage, or disposal facilities, including those that are operating under interim status or a permit under Subtitle C of the Resource Conservation and Recovery Act (RCRA).

Category (v) Landfills

Landfills, land application sites, and open dumps that receive or have received any industrial waste (waste that is received from any of the facilities described under categories (i) - (xi)) including those that are subject to regulations under Subtitle D of RCRA.

Category (vi)

Facilities involved in the recycling of materials, including metal scrap yards, battery reclaimers, salvage yards, and automobile junkyards, including but limited to those classified as SIC 5015 (used motor vehicle parts) and 5093 (scrap and waste materials).

Category (vii) Steam Electric Plants

Steam electric power generating facilities, including coal handling sites.

Category (viii) Transportation

^{*} some facilities in group do not have limits or standards, see 40 CFR subchapter N to verify

Transportation facilities classified by the SIC codes listed below which have vehicle maintenance shops, equipment cleaning operations, or airport deicing operations. Only those portions of the facility that are either involved in vehicle maintenance (including vehicle rehabilitation, mechanical repairs, painting, fueling, and lubrication), equipment cleaning operations, airport deicing operations, or which are otherwise identified under categories (i)-(vii) or (ix)-(xi) are associated with industrial activity, and need permit coverage.

SIC Code

- 40 railroad transportation
- 41 local and interurban passenger transit
- 42 trucking & warehousing (except 4221-25, see (xi))
- 43 US postal service
- 44 water transportation
- 45 transportation by air
- 5171 petroleum bulk stations and terminals

Category (ix) Treatment Works

Treatment works treating domestic sewage or any other sewage sludge or wastewater treatment device or system, used in the storage, treatment, recycling, and reclamation of municipal or domestic sewage, including land dedicated to the disposal of sewage sludge that are located within the confines of the facility, with a design flow of 1.0 mgd or more, or required to have an approved pretreatment program under 40 CFR 403. Not included are farm lands, domestic gardens or lands used for sludge management where

sludge is beneficially reused and which are not physically located in the confines of the facility, or areas that are in compliance with section 405 of the Clean Water Act.

Category (x) Construction

Note: Construction activity in Idaho is permitted through the EPA Construction General Permit, and is not listed here as an industrial activity to be tracked by the MS4 operator(s).

Category (xi) Light industry

Facilities classified by the following SIC codes:

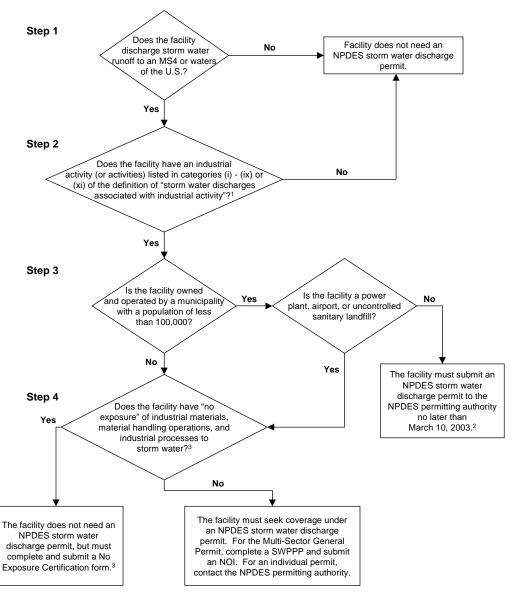
SIC Code

- 20 food and kindred product
- 21 tobacco products
- 22 textile mill products
- apparel and other textile product
- 2434 wood kitchen cabinets
- 25 furniture and fixtures
- paperboard containers and boxes
- 267 miscellaneous converted paper products
- 27 printing and publishing
- 283 drugs
- paints and allied products
- 30 rubber and miscellaneous plastic
- 31 leather and products (except 311)
- 323 products of purchased glass
- fabricated metal products (except 3441)
- industrial machinery and equipment
- 36 electronic and other electric equipment
- transportation equipment (except 373)instruments and related products
- 39 miscellaneous manufacturing
- 4221 farm product storage
- 4222 refrigerated storage
- 4225 general warehouse and storage

(and which are not otherwise included in categories (ii) - (x)) with storm water discharges from all areas (except access roads and rail lines) where material handling equipment, or activities, raw materials, immediate products,

final products, waste materials, by-products, or industrial machinery are exposed to storm water. Material handling activities include the storage, loading and unloading, transportation, or conveyance of any raw material, intermediate produce, finished product, by-product, or waste product.

Table D-2
Industrial Facilities Storm Water Program Permitting Decision Tree



- 1. See 40 CFR 122.26(b)(14)(i)-(ix), (xi).
- 2. See new 122.26(e)(1)(ii). A permit is required unless there is a condition of no exposure as defined at new 122.26(g).
- 3. See new 122.26(g) for the definition of "no exposure" and the certification requirements.

NOTE: For information about industrial Storm Water Pollution Prevention Plans (SWPPPs), Notices of Intent (NOI), industrial No Exposure Certification, etc. can contact the EPA Region 10 Storm Water Program at (800) 424-4372, extension 6650 or visit the website http://www.epa.gov/npdes/stormwater/msgp.

Appendix E - Suggested Annual Report Format

EPA provides the following format as a possible means of submitting the Annual Report information required under Part IV.C.of this permit. The Annual Report information may be submitted to EPA and IDEQ in electronic format on CD-ROM(s) using universally available document formats, such as Microsoft Word, Adobe Acrobat PDF or other available means. However, please note that while the Annual Report text can be submitted in electronic format, the required certification statement must be signed and dated in hard copy by the permittee as directed in Part VI.E. of this permit. *Other guidance on the required elements of the Annual Report is provided in italics below*.

A. PERMITTEE INFORMATION

	Permit Number:			
	Permittee:			
	Mailing Address:			
	City, State and Zip Code:			
	Phone Number:			
	Have any areas been added to the MS4 due to annexation or other legal (If yes, include updated map.)	means?	YES	NO
В.	REPORTING PERIOD to			

C. STATUS OF STORM WATER MANAGEMENT PROGRAM

For each of the six minimum control measures in Part II.B. regarding public education, public participation/involvement, illicit discharge detection and elimination, construction runoff control, post-construction runoff control, and good housekeeping for municipal operations) address each of the following items. The status of each program area must be addressed, even if the program area was completed and fully implemented in a previous reporting year or has not yet been implemented yet. (Depending on the size of the municipality and the complexity of the programs, the attachments for this section will likely comprise 1 to 5 pages per control measure.)

- a. General summary of accomplishments to date.
- b. An evaluation of compliance with the requirements of this permit, the appropriateness of identified BMPs, and progress toward achieving identified measurable goals of the SWMP for each minimum control measure.
- c. Results of any information collected and analyzed during the previous 12-month reporting period, including storm water discharge data, surface water monitoring data, and any other information used to assess the success of the program at

reducing the discharge of pollutants to the maximum extent practicable. Examples of data sources other than monitoring data include survey/polling results, miles of riverbank cleaned up, number of illicit discharge complaints addressed; number of hits on a website before and after a public education campaign, etc.

- d. A summary of the number and nature of inspections and formal enforcement actions performed.
- e. A general summary of the activities the permittee will undertake during the next reporting cycle (including an implementation schedule) for each minimum control measure. *Provide a short summary based on the Storm Water Management Program implementation schedule*.
- f. Proposed changes to the SWMP, including changes to any BMPs or any identified measurable goals for any minimum control measures since previous report or permit application. Significant changes that involve replacing or deleting an ineffective or unfeasible BMP may require permit modification as outlined in Part II.D.
- g. Notice if the permittee is relying on another entity to satisfy some of the permit obligations, if applicable. Another entity may be relied on to perform requirements of your MS4 permit. However, as the permittee, the MS4 operator remains liable for compliance with the terms of the permit if the requirements are not fulfilled. The permittee must complete this Annual Report for the geographic areas covered under its permit, for all program areas, even if one or more program elements is being performed by another entity.

D. OTHER REQUIRED DOCUMENTS AND REPORTS

Include documents such as the Structural Control Plan, monitoring reports, etc.

E. CERTIFICATION

"I certify under penalty of law that this document and all attachments were prepared under my direction or supervision in accordance with a system designed to assure that qualified personnel properly gathered and evaluated the information submitted. Based on my inquiry of the person or persons who manage the system, or those persons directly responsible for gathering the information, the information submitted is, to the best of my knowledge and belief, true, accurate, and complete. I am aware that there are significant penalties for submitting false information, including the possibility of fine and imprisonment for knowing violations."

Signature of Permittee (legally responsible person)
Date Signed
Name & Title (printed)

Note: Collection of Annual Report information required under 40 CFR §122.34(g)(3) is covered under Paperwork Reduction Act Information Collection Request #1820.03, OMB NO.: 2040-0211, Expiration Date: 06/30/2006.