## Appendix III: Maps of the Reservation and Trust Land Surface Waters

APPROVAL OF
THE SOUTHERN UTE INDIAN TRIBE'S
APPLICATION FOR TREATMENT IN A SIMILAR MANNER
AS A STATE FOR THE CLEAN WATER ACT SECTIONS
303(c) WATER QUALITY STANDARDS AND 401
CERTIFICATION PROGRAMS

### A. Introduction

The Southern Ute Indian Tribe of the Southern Ute Indian Reservation (Reservation) in Colorado applied for program eligibility, or Treatment in a similar manner As a State (TAS), to administer the Clean Water Act Sections 303(c) water quality standards and 401 water quality certification programs. The Tribe's application asserts authority over the surface water resources located on lands that are held in trust by the United States for the benefit of the Tribe. The locations and boundaries of those currently held trust lands are depicted in the maps included in the Tribe's application. This approval action includes all trust lands within the Southern Ute Indian Reservation boundaries as well as those off-Reservation trust lands identified in the Tribe's application.

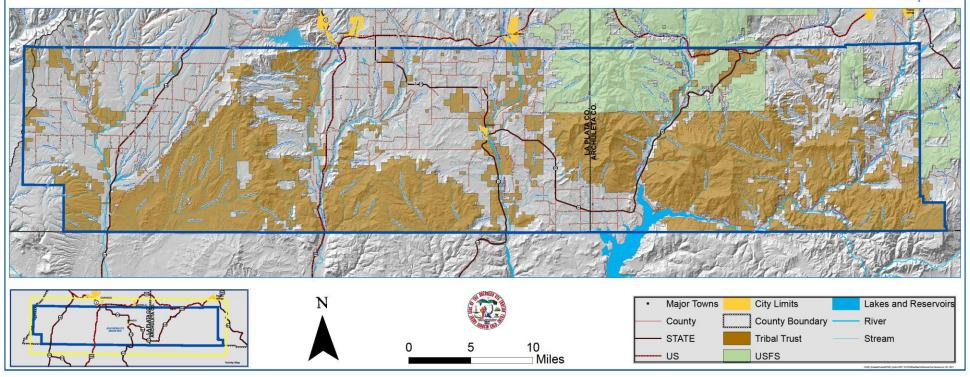
### B. Maps of the Reservation and Trust Lands

The Southern Ute Indian Reservation surface water resources are depicted in a series of 6 maps. Map 1 is a general map of the entire Reservation, while Maps 2 through 6 show the trust lands and surface waters in individual watersheds. The tribal trust lands are shown in brown.

### **Southern Ute Indian Reservation**

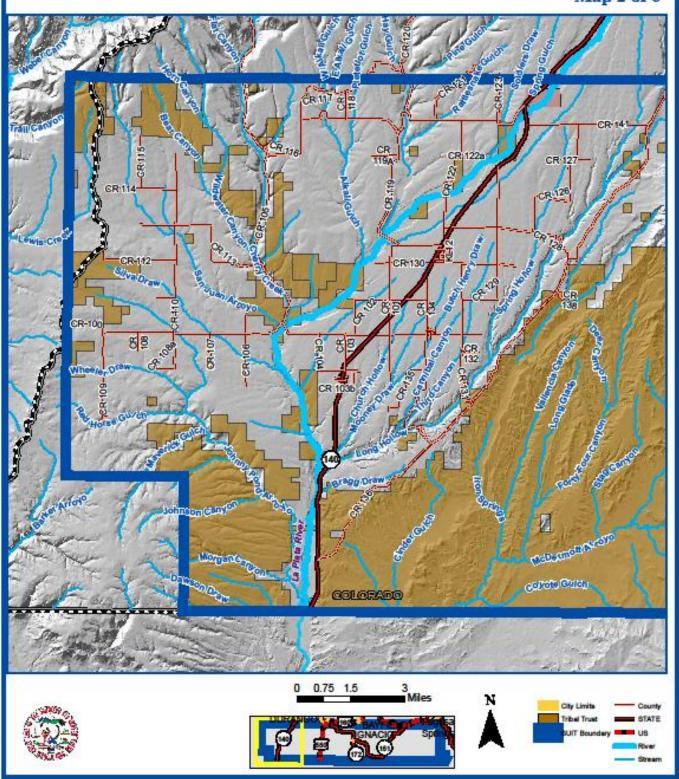
Trust Land Status for SUIT TAS Application 2015

Map 1 of 6



## Southern Ute Indian Reservation Trust Land Status for SUIT TAS Application 2015

Map 2 of 6



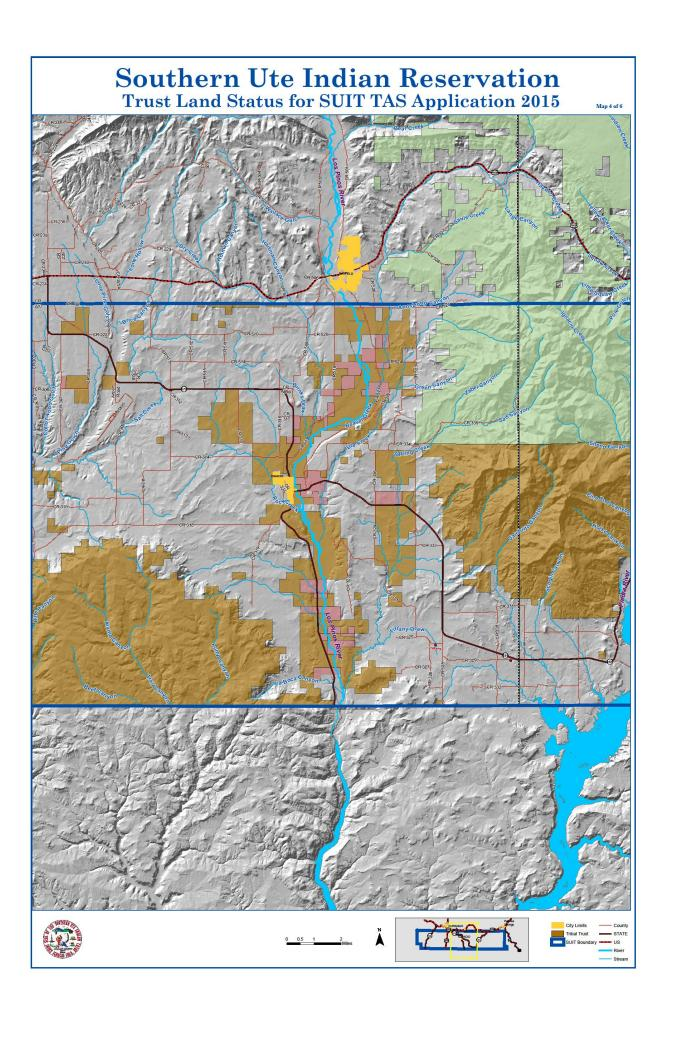
## Southern Ute Indian Reservation Trust Land Status for SUIT TAS Application 2015











# Southern Ute Indian Reservation Trust Land Status for SUIT TAS Application 2015

