










EPA Excess Food Opportunities Map

Using the Data

Melissa Pennington
U.S. EPA Region 3
Philadelphia, PA
July 12, 2018

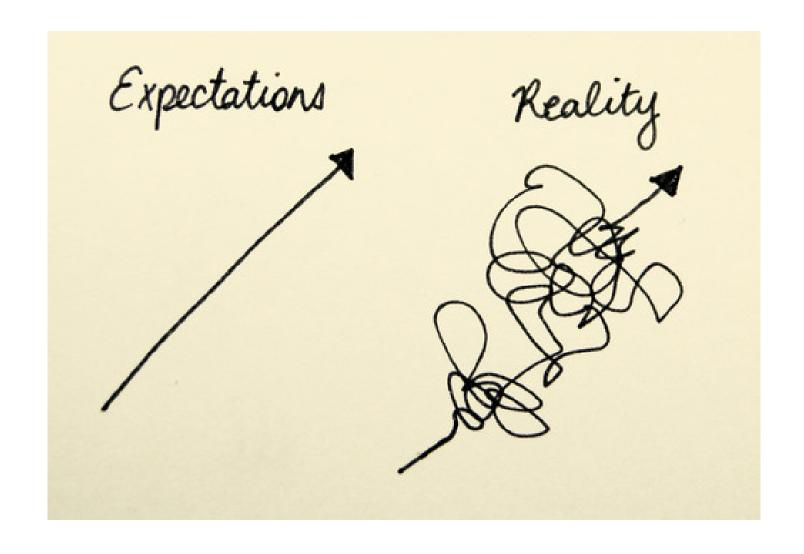


EFOM Applications





Data Limitations





Excess Food Estimates





Development of Workshop Model





Workshop Model

- Partner with local organizations working on various food waste issues
- Identify key individuals to participate in workshop (subject matter experts)
- Present Excess food estimates by sector
- Break-out sessions to analyze the data
- Workshop Synopsis



Break-Out Sessions

- Groups to focus on:
 - Processing, Manufacturing and Farming
 - Wholesale/Retail
 - Consumers (residential, restaurants and institutions)
- Brainstorm ideas and develop strategies to implement food waste diversion activities







Data Sources:
EPA's Excess Food Opportunities Map and R3 Library Research



Surplus Food Estimates: Easton, PA			
Type of Data			
Supermarkets and Grocery Stores: Includes Supermarkets, grocery stores and distributors, and some convenience stores 53 stores 1,844 tons of surplus food per year Wholesale Centers: Food and beverage wholesale markets, distributors and specialty stores 61 stores 191 tons of surplus food per year	Data Sources: EPA's Excess Food Opportunities Map and R3 Library Research		
	Supermarkets and Grocery Stores: Includes Supermarkets, grocery stores and distributors, and some convenience stores 1,844 tons of surplus food per year Wholesale Centers: Food and beverage wholesale markets, distributors and specialty stores 61 stores 191 tons of surplus food per year Big Box Retail: Warehouse clubs and supercenters (Sam's Club, etc.) Department stores that sell food (Target, Walmart, etc.)		



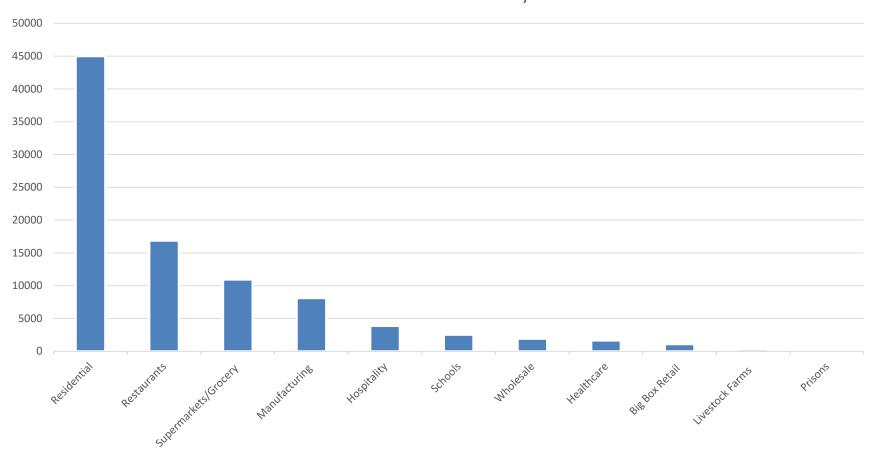
Surplus Food Estimates: Easton, PA				
	Data Sources:			
Wholesale/Retail	Supermarkets and Grocery Stores: Includes Supermarkets, grocery stores and distributors, and some convenience stores 53 stores 1,844 tons of surplus food per year Wholesale Centers: Food and beverage wholesale markets, distributors and specialty stores 61 stores 191 tons of surplus food per year Big Box Retail: Warehouse clubs and supercenters (Sam's Club, etc.) Department stores that sell food (Target, Walmart, etc.) 3 stores 425 tons of surplus food per year	EPA's Excess Food Opportunities Map and R3 Library Research		



Surplus Food Estimates: Easton, PA				
	Data Sources:			
Wholesale/Retail	Supermarkets and Grocery Stores: Includes Supermarkets, grocery stores and distributors, and some convenience stores 1,844 tons of surplus food per year Wholesale Centers: Food and beverage wholesale markets, distributors and specialty stores 61 stores 191 tons of surplus food per year Big Box Retail: Warehouse clubs and supercenters (Sam's Club, etc.) Department stores that sell food (Target, Walmart, etc.) 3 stores 425 tons of surplus food per year	EPA's Excess Food Opportunities Map and R3 Library Research		


Excess Food Waste Sources







Granular Data

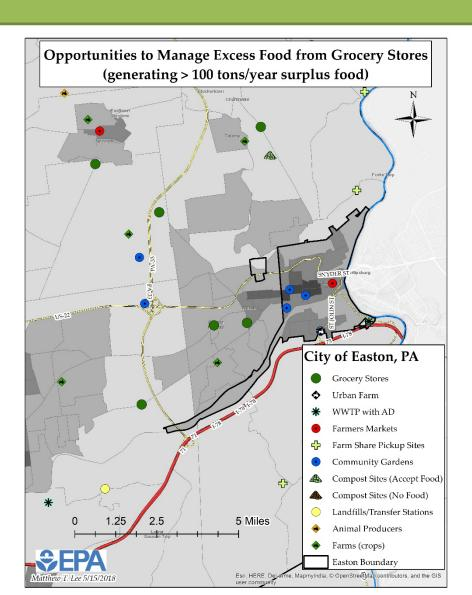




GROCERY STORES (EASTON)								
					Surplus Food			
			City		Estimate			
Name	NAICS Code Description	Street Address	Name	ZIP CODE	(Ton/Year)			
	Supermarkets and							
Store #1	Other Grocery Stores	Nazareth Highway	Easton	18045	450			
	Supermarkets and							
Store #2	Other Grocery Stores	Freemansburg Ave	Easton	18045	275			
31016 #2	Other Glocery Stores	Treemansburg Ave	Laston	18043	2/3			
	Supermarkets and							
Store #3	Other Grocery Stores	25th Street	Easton	18045	173			
	Supermarkets and							
Store #4	Other Grocery Stores	Nazareth Pike	Nazareth	18064	171			
	Supermarkets and							
Store #5	Other Grocery Stores	William Penn Hwy	Easton	18045	150			
	Supermarkets and							
Store #6	Other Grocery Stores	Sullivan Trail	Easton	18040	131			



Visual Analysis





Other Potential Uses





RESOURCES

- Public map & resources
 - Technical methodology
 - FAQs
 - User Guide
 - Data available for download
- For questions and feedback, email SMMFood@epa.gov



https://www.epa.gov/sustainable-management-food/excess-food-opportunities-map