

EPA Tools and Resources Webinar: Health Impacts of Near Roadway Air Pollution and Mitigation Strategies

July 27, 2016

Jan Dye, EPA ORD National Health and Environmental Effects Research Laboratory Rich Baldauf, EPA ORD National Risk Management Research Laboratory





Different types of roadways

Commuter Traffic

-automobiles

Goods Movements

- -trucks
- Mixed



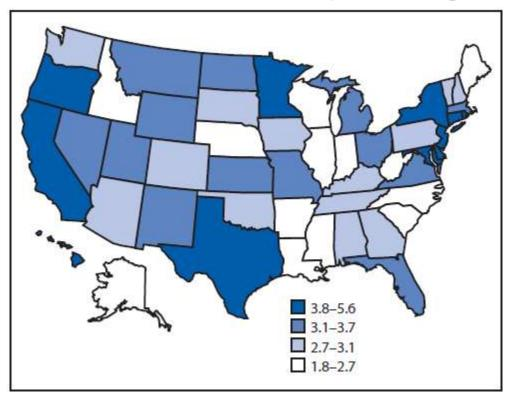
Evening commute in Raleigh, NC







Percentage of population living within 150 meters of a major highway by state



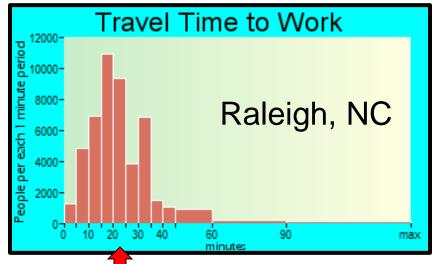
- The percentage of the U.S. population living within 150 meters of a major highway (2010).
- Divide the total population within 150 meters of a major highway by the total population per state x100.
- Blue by quartiles.

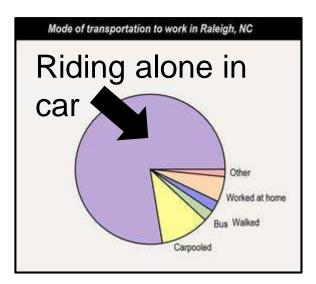
MMWR. Residential Proximity to Major Highways — United States, 2010 Supplements November 22, 2013



Near Roadway Air Pollution

- > 45 million⁺ people in the U.S. live, work or go to school within 100 meters of a major road or transportation facility (airport or railroad) (Census AHS '09)
- Approximately 2 million school children attend classes within 200 meters of a large highway
- Americans spend (25 min x 2) ~1 hour per day traveling





EPA Office of Research and Development

3



Who lives, works or plays in the near roadway environment?

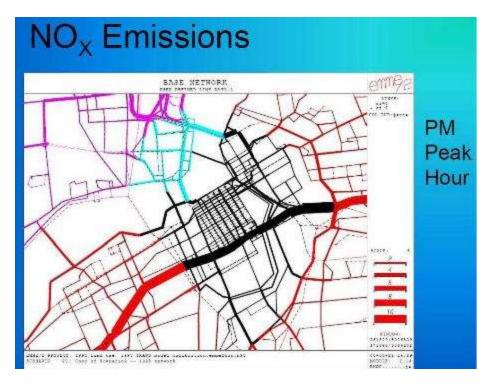






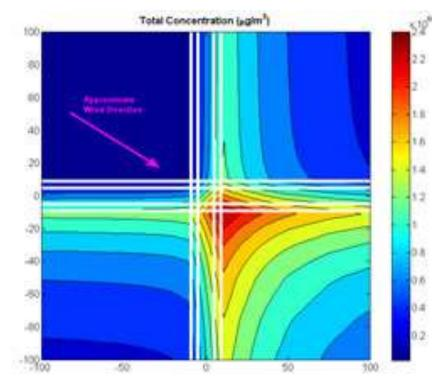


Roadway Emission Gradients



Hot spots

Prevailing wind





Approaches for Air Pollution Studies

- Epidemiology
- Experimental
- Mechanistic

https://www.epa.gov/airresearch/research-near-roadway-andother-near-source-air-pollution





Multi-stage high volume ambient air sampler



Essential Health Questions

•What?

... in the near-road environment is problematic?

• Who?

... is at-risk for exposure to traffic-based emissions? ... is *most* at-risk ?

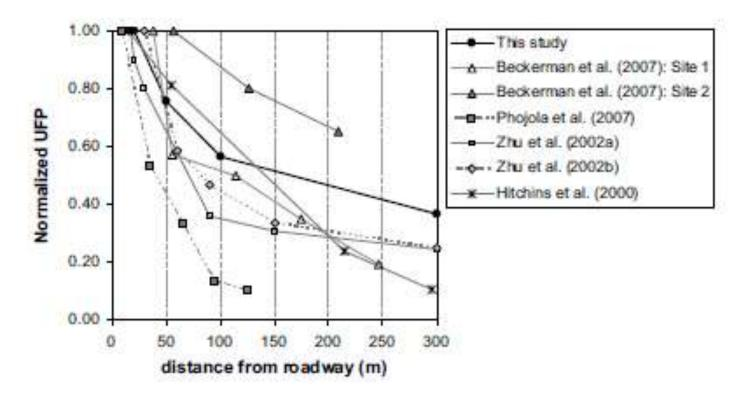
• Why?

... do certain populations appear to be disproportionately affected by traffic-related emissions?



What is in the Near Road Environment?

 Hagler et al shows consistency of gradients for ultrafine particles (UFP) across multiple studies in the U.S.





Near Roadway Air Pollutant Gradients and Fall Off

	Pane	1				Par	nel 2				Par	nel 3	3
1.2 -	EC	C (32) C (49)	50 m		100 Less rapio	200 d or gra	- NO2	zene (33) (125)		Î.	No tre	nd	1
1.2 - 1.0 - 0.8 - 0.6 - 0.4 - 0.2 - 0.0 -		D (67) D _x (30) 1 Particl 2 Particl DC1 (80)	e no. (76) e no. (93)	1			PM ₂	5 (61)	22				
0.4 -											PM	e particle ₁₀ (57) C2 (32)	no. (19)
0.0 -	0 100 200	300	400	1	1	1	T	Ē	0	100	200	300	400
-				D	istance	e from	edge	m)					

9

EPA Office of Research and Development

Karner et al., ES&T 2010. Near-Roadway Air Quality




Should we be concerned?

 Strong international consensus on elevated health risks for near-road populations

Numerous reviews summarized findings of hundreds of studies conducted mainly in the last decade, concluding that exposures to traffic emissions near roads are a "public health concern."

- Health Effects Institute (HEI 2010) meta-analysis special report showed <u>associations</u> and <u>suggestive</u> <u>associations</u> between near-road exposures and adverse health effects
- Centers for Disease Control & Prevention (CDC)
- World Health Organization (WHO)
- Academic journal review articles







Essential Health Questions

• What?

... in the near-road environment is problematic?

•Who?

... is at-risk for exposure to trafficbased emissions? ... is *most* at-risk?

• Why?

... do certain populations appear to be disproportionately affected by traffic-related emissions?



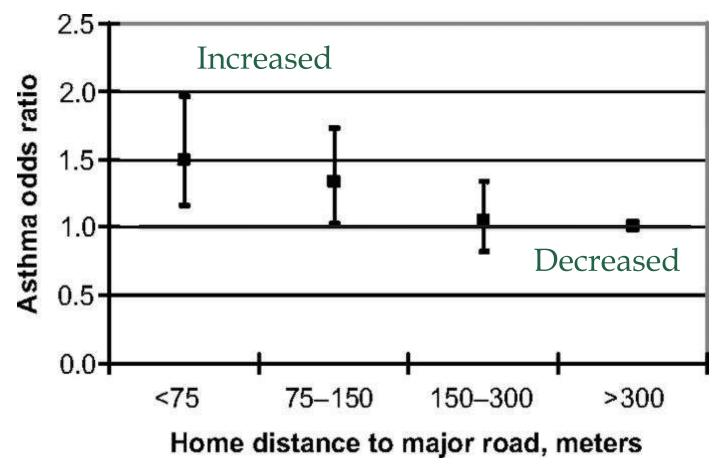
Respiratory Conditions

- Bronchitis
- Chronic rhinitis
- COPD
- Atopy
- Allergic sensitization
- Asthma
 - Symptoms, severity, emergency dept. visits, hospitalization, and decreased lung function growth are all associated with traffic exposure





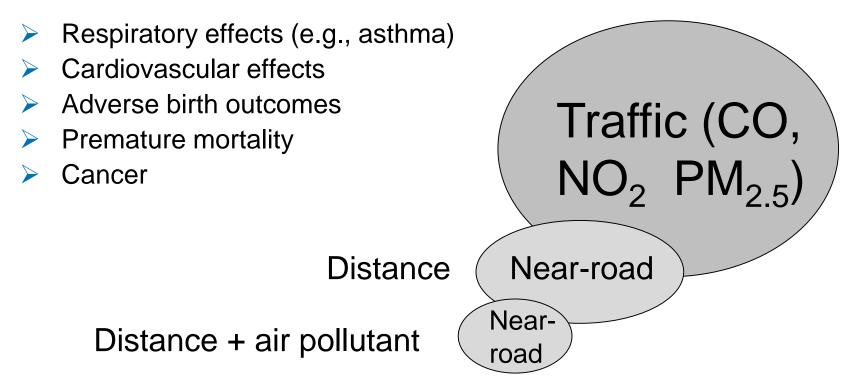
Traffic proximity and risk of asthma





Health Effects

Many more epidemiology studies have been done since this 2010



14



Clean Air Research Centers

Respiratory Effects

Asthma

- W Adult women: PM_{2.5} exposure increased the risk of developing asthma. PM_{2.5} and NO₂ increased the risk of developing wheeze [18]
 - Closer residential proximity to a major roadway is associated with poorer asthma control in school age children (Brown 2012)
 - PM_{2.5} concentrations associated with pediatric ED visits for asthma [20]
- ED visits for pediatric asthma were most strongly associated with certain day types defined by multipollutant characteristics than days with low pollution levels, but no specific combinations appeared more harmful than others [21]

Age and poverty were found to be susceptibility factors for asthma in response to air pollution, with school-age children and those in neighborhoods with high poverty levels having

the highest susceptibility [22, 23]

Respiratory Effects

https://www.epa.gov/airresearch/clean-airresearch-center-grants

Lung Function

- Living <100 m from a major roadway was associated with lower Forced Expiratory Volume (FEV₁) and a faster decline in FEV₁ compared with living >400 m away. Higher PM_{2.5} exposure also associated with lower/faster declining FEV₁ (Rice MB 2015)
 - Exhaled nitric oxide was found to increase after rush hour commutes, with the largest increases observed among participants with belowmedian asthma control ((Mirabelli MC Epid 2015)



Links to Coronary Heart Disease

 "Near roadway air pollution and coronary heart disease: Burden of disease and potential impact of a greenhouse gas reduction strategy in Southern California"

Published July 7, 2016 in Environmental Health Perspectives



The research was funded by National Institutes of Health, US $\ensuremath{\mathsf{EPA}}$, and The Hastings Foundation.



Clean Air Research Centers: Prenatal Exposure

Prenatal Exposure

- Exposure to higher traffic-related pollution in the third trimester may reduce fetal growth and cause more rapid postnatal weight gain (Fleish AF 2015)
- Exposure throughout pregnancy to traffic-related pollutants (CO, NO₂, PM_{2.5}) was associated with preterm birth. Associations tended to be higher for mothers with low educational attainment + African American mothers, and for births occurring around week 30 (Hao J et al 2016; Chang HH 2016)



Associations between multiple pollutant concentrations and ED visits for asthma or wheeze were found to be larger among children born preterm (Strickland Epid 2014)

https://www.epa.gov/air-research/clean-air-research-center-grants



Essential Health Questions

What?

... in the near-road environment is problematic?

• Who?

... is at-risk for exposure to traffic-based emissions? ... is *most* at-risk?

•Why?

... do certain populations appear to be disproportionately affected by traffic-related emissions? MECHANISMS



Roadway Particulate Matter



(ug	ı/g)	AI	Ba	Ca	Cd	Cr	Cu	Fe	к	Mg	Mn	Ni	Pb	SO4	Sb	SiO,	Sn	Sr	Ti	Vn	Zn
NEAR	с	12000	1400	22000	14	48	790	19000	11000	6500	510	33	59	57000	110	32000	33	110	970	61	990
	F	3600	340	3600	11	18	250	5500	3100	1400	130	23	67	370000	54	9200	76	34	170	42	520
	UF	1900	10	4500	18	13	150	1700	5900	900	100	30	69	440000	47	340	21	23	31	54	920
FAR	C F	9000 3700	540 120	20000 3200	11 10	31 14	320 100	10000 3000	9900 3600	6000 1600	390 110	27 23	39 75	63000 440000	41 24	24000 8100	32 131	100 30	960 74	63 33	400 400
	UF	1800	3	2600	16	11	110	1300	5500	800	90	32	87	450000	42	170	44	16	20	58	980
Amount of elements in saline (vehicle) solution was < 5% compared to that in PM solutions Near $> 30\%$									%												

vs. Far

> 50%

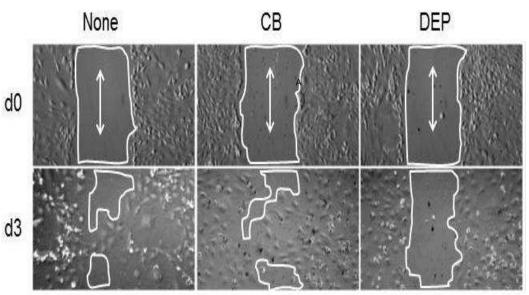
- Cho (2009) study showed certain metals elevated near roads compared to far away and these occurred in multiple size fractions.
- Olson (2010) showed that SVOCs are also elevated near roads, affecting pop'l exposures



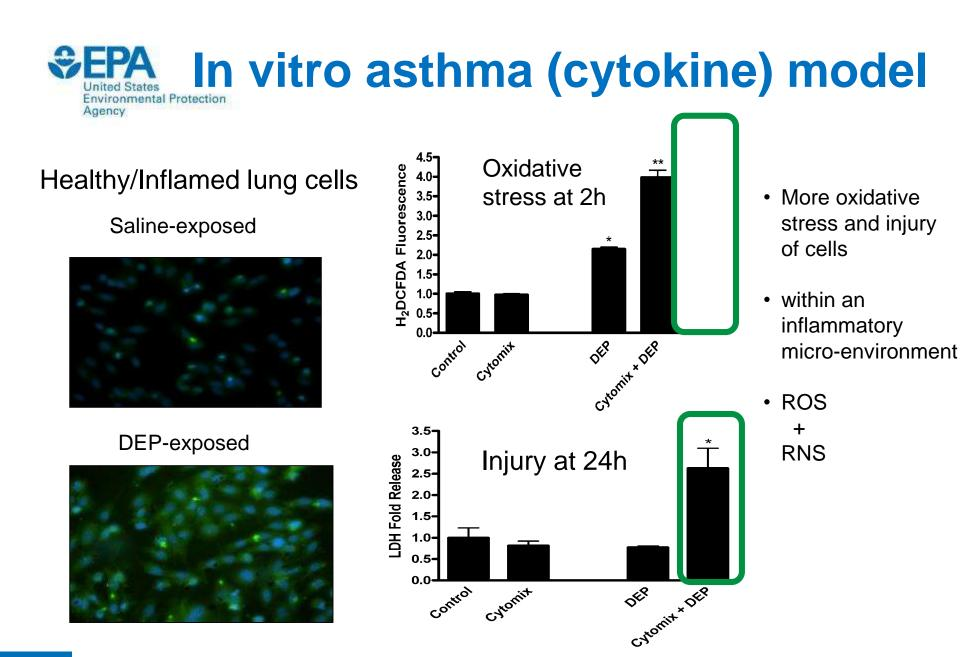


- DEP comprise a significant amount of the PM_{2.5} associated with traffic emissions.
- DEP with more organic carbon content caused delayed healing in "wounded" lung epithelial cultures compared to simple carbon black (CB) particles.

Effects of diesel exhaust particles (DEP) in airway/lung injury model



Relevance: Healing (post-infection) Lung growth





Summary of Tox Findings

In vivo studies

- Coarse particles respiratory effects
- Ultrafine particles CV
- Allergic/asthmatic murine models – more susceptible to particles across sizes
- Other studies in progress

In vitro studies

- Diesel exhaust particles (DEP) with relatively greater organic carbon content
- Delayed healing in "wounded" lung epithelial cultures
- More oxidative stress and injury of cells within an inflammatory microenvironment due to oxidative-nitrosative interactions



Coherence with Epidemiologic Reports


Southern California Children's Health Study

- Since 1993, focused on chronic impacts of urban air pollution, especially traffic-related.
- This large body of evidence shows association with:
 - increased asthma prevalence,
 - new-onset asthma,
 - risk of bronchitis and wheezing,
 - deficits of lung function growth,
 - airway inflammation.

Conclusion

 Children's Health Study (CHS) studies - associations may be modulated by key genes involved in oxidative-nitrosative stress pathways via gene-environment interactions.

Chen Z et al. J Thorac Dis. Review 2015





So What Can We Do?

- Public health concerns have raised interest in developing and implementing methods to mitigate these traffic emission impacts
- EPA research has highlighted mitigation options to reduce traffic impacts, including:
 - -Vehicle emission standards
 - -VMT reduction/alternative transportation options
 - -Use of urban planning and roadway design
 - Development site design and layout
 - Development buffer/exclusion zones
 - Road location and configuration
 - Roadside structures and vegetation





Vehicle Emissions and Activity Reductions

- EPA leads regulatory and voluntary programs that reduce air pollution emissions from trucks and other mobile sources
 - -Vehicle emissions
 - Standards for heavy-duty diesel vehicles
 - Standards for light-duty passenger cars and trucks
 - Standards for non-road mobile source emissions ships, trains, construction equipment)
 - Voluntary programs such as the National Clean Campaign and anti-idling
 - -VMT reduction/alternative transportation options
 - Promotion of public and active transit
 - Promotion of compact, smart growth development
 - Auto restricted zones and congestion pricing



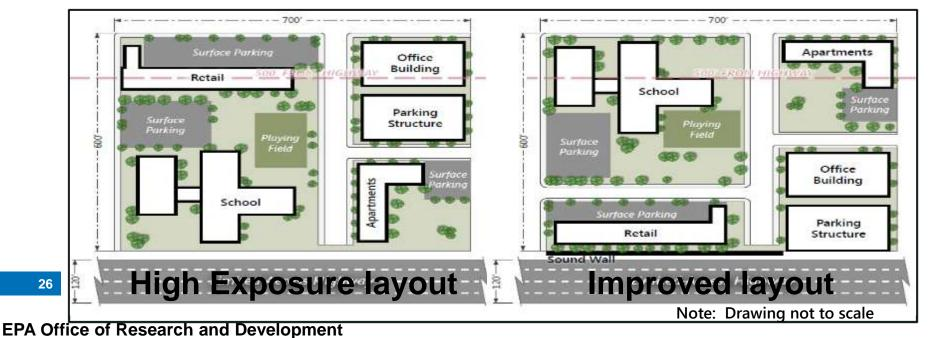






Land Use and Planning

- Some organizations promote land development options to reduce near-road exposures
 - Buffer/Exclusion Zones: California currently restricts new schools and other sensitive land uses from being built near large roads
 - Site Layout: Development can be implemented so that sensitive land uses are farthest from the road compared with other, less-sensitive uses
 - EPA analyzing research that has been conducted on relationships among land use, air pollution concentrations, exposures and/or adverse health effects





Roadway Design

- Re-routing traffic away from sensitive populations and public facilities can reduce exposures in nearby communities
- Roadside features may also reduce local air pollution
 - -Few other "short-term" mitigation options
 - Emission reductions take long to implement (fleet turnover required)
 - Planning and zoning involved in rerouting/VMT reduction programs
 - Buffer/exclusion zones often not feasible
 - -Roadside features often have other positive impacts including
 - Noise reduction (noise barriers)
 - Improved water runoff control; aesthetics (vegetation)

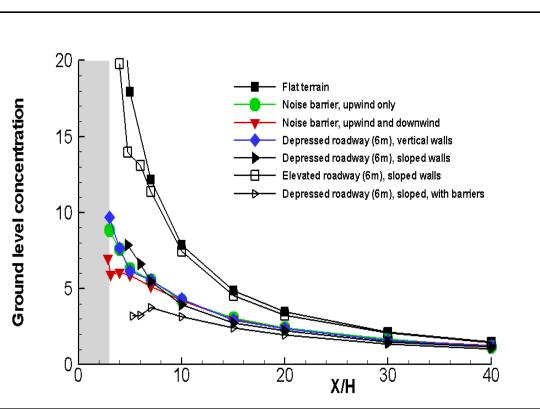




Roadway Design Effects

- EPA's Wind Tunnel Facility allowed for research on nearroad pollution gradients
- Highest concentrations occurred near and away from the road when no obstructions were present
- Lowest levels occurred with noise barriers and roads below the surrounding terrain (cut or depressed)





(Baldauf et al., 2009; Heist et al., 2009)

EPA Office of Research and Development

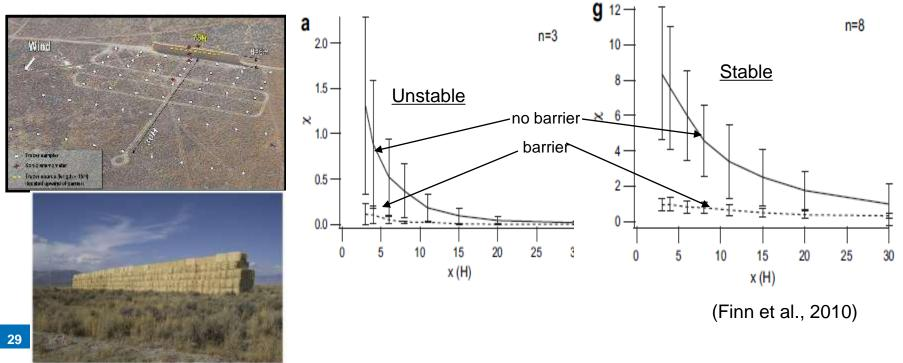
28



Noise Barrier Effects

^ \! ''

- EPA and NOAA conducted tracer gas studies to assess noise barrier impacts and develop computer models
- Noise barriers reduced air pollutant concentrations under all meteorological conditions

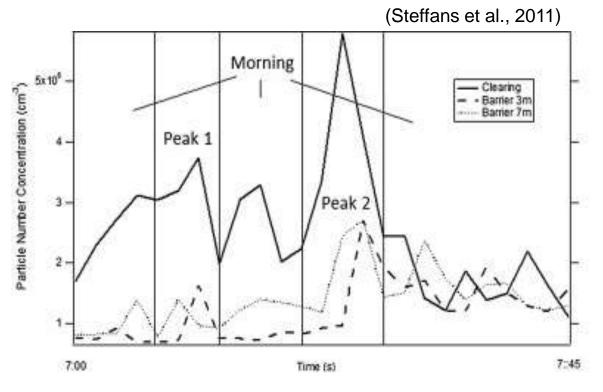






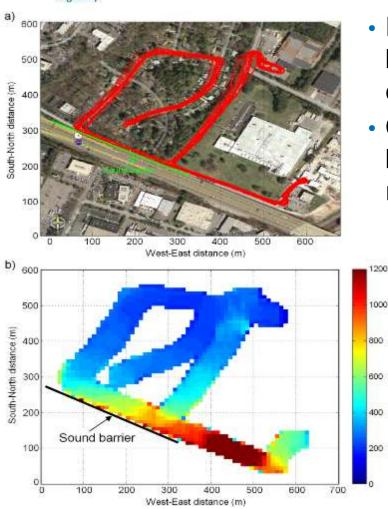
Environmental Protection

Agency

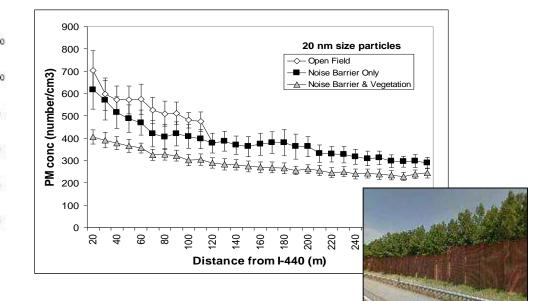


- Research has shown that roadside vegetation can reduce pollutant levels, especially for soot and other very small particles
- Higher reductions most often occurred closer to ground-level
- Variable winds caused variable effects





- Field studies have confirmed that noise barriers can reduced air pollution levels compared with a clearing
- Combining vegetation with solid noise barriers provided further pollution reductions, especially for airborne particles



(Baldauf et al., 2008a; 2008b)

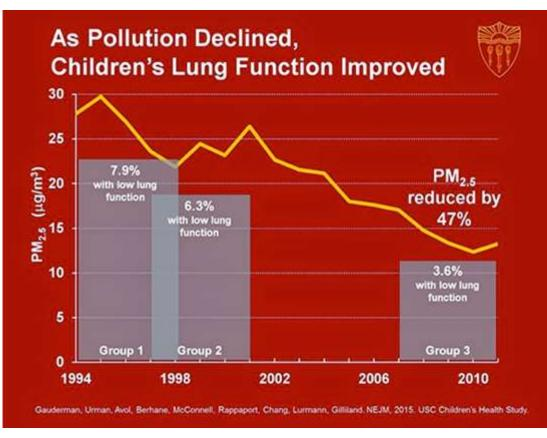
EPA Office of Research and Development

Agency



Observed Health Benefits of Mitigation

- Update to the So. Cal Children's Health Study
- Long-term improvements in air quality were associated with statistically and clinically significant positive effects on lung-function growth in children

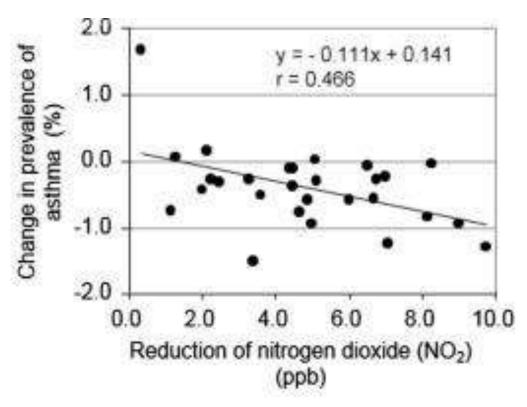


32



Observed Health Benefits of Mitigation

- Enforcement of measures to control automobile emissions based on Japanese auto NO_x/PM regulations
- Reductions observed in air pollution (e.g. NO2)
- Decreases observed in the prevalence of respiratory and allergic disorders in 3 year-old children





EPA Programs Relevant to Near-Road Air Quality

- EPA research has led to the development of multiple resources to assist local government and community stakeholders in understanding near-road concerns and mitigation options
- Examples of these resources include:
 - -Near-Road Q&A webpage
 - -School Siting Guidelines
 - -Best Practices for Near-Road Schools
 - -Recommendations for Designing Roadside Vegetation



Near-Road Q&A Web Page

- EPA maintains a Q&A document on near road issues related to:
 - -Emissions
 - -Air Quality
 - -Exposure
 - -Adverse Health Effects
- In the form of "Frequently asked questions"
- Links to research and outreach materials

IN THE ISSUES SCIENC	E & TECHNOLOGY LAWS & RESULATIONS ABOUT EPA	Advanced Search	A-Z Index								
insportation and	L Air Quality	ElCon	tara da Shara								
ngentation & Air My Home mine: Pollstants &	You are here: ERA Home * Transportation and Air Quality *Near Roadway A Near Roadway Air Pollution and Hea With more than 45 million people in the United States Holes, ere										
puns Antalas information road Volution & met pomet & Volution pomet & Volution h & Fuel Antalon merships a & Incal Sectores along, Taxting &	Intern more that as million papers in the linker, taking fund, working, or strending school within 300 feer of a radian prior car allocate there is proving concern about the health impacts of routway traffic, Below are frequent quarkers BK receives concerning main rubbins. Each quarkers and what FM is doing to address this important health itsue. Each quarkers for costains a brief summary response followed by a more in-depth discussion which you may use be clicking the "more details" int. • Frequent Quarkinse • Research Links Frequent Questions What are the concerns associated with living, working, or attend										
anita salion Scandarda mence Galdé	Air pollutarits from cara, trucka and other motor vehicles are found in higher concentrations near major roads. People who live, work or attend school near major roads appear to have an increased incidence and severity of havith problems associates with sir pollution exposurer reliefed to roadway traffic including bigher roads of astrime onset and approximiters accounting the same premature death. More distance										
	First trace What is a "major road" and how close to a such a road do you have to live, work or attend school to be considered "mear" it?										
	Restarch findings indicate that roadways generally influence air quality within a two hundred meters - about \$00-600 fast downwind from the viscosity of heavily traveled readways or along coordors with algoritzent tracking traffic or rail extinction. This distance will vary by location and time of eav or year, prevailing meteorology, topography, nearby land use, straffic patterns, as well as the individual poliutase.										
	finalisap. What influences air quality mer major roadways?										
	The type of vehicles and fuel used, traffic activity, and the wind speed and dire levels near motor roadways. Generally, the more traffic, the higher the emissi- congestion, stop and go movement or high-speed operations can increase ar combination of rish hour and calm winds in the morning often leads to the b me dby.	ons: however, certain activ missions of certain poliuta	ities like nts. The								

http://epa.gov/otaq/nearroadway.htm



School Siting Guidelines

- Recommendations for evaluating the environmental and public health risks and benefits of potential school locations
- Near-Road exposures a prominent concern in the guidelines
 - Consider health effects from exposures to elevated pollutant concentrations from road, rail, port or airport emissions
 - Evaluate near-road exposures with benefits of active commuting (walking, biking, etc.)
 - -School mitigation options to consider:
 - Indoor air treatment
 - Site layout
 - Roadside features/barriers
 - Buffer/exclusion zones



School Siting Guidelines

https://www.epa.gov/schools/school-siting-guidelines




Best Practices for Reducing Near-Road Pollution Exposure at Schools

https://www.epa.gov/schools/best-practices-reducing-near-road-air-pollution-exposure-schools

- Developed to provide practical solutions to mitigate traffic-related pollution based on issues in the School Siting Guidance
- Document for schools and parents
- Types of solutions provided:
 - -Building Design and Operation Strategies
 - Ventilation, filtration and indoor air
 - Building occupant behavior
 - -Site-Related Strategies
 - Transportation policies
 - -Anti-idling and idle reduction policies
 - Upgrade bus fleets
 - Encourage active transport
 - Site location and design
 - Roadside barriers
 - -Noise barriers
 - -Vegetation


37






Recommendations for the Design of Roadside Features

- EPA has developed recommendations for designing and planting roadside vegetation
 - Developed for implementing pilot studies in the cities of Oakland and Detroit
 - Includes vegetation alone and vegetation in combination with solid barriers
 - Recommends designs to maximize the potential for near road air pollution reduction, and
 - Avoid unintended consequences such as increased downwind pollution concentrations due to gaps or open spaces in the vegetation
- In cooperation with US DOT, EPA is planning to develop similar resources for designing and installing solid barriers for air quality benefits









- Today many people live very close to very busy roads
 - -Proportion appears to be increasing
 - -Smart growth and trends towards urban living (up to 70% by 2050)
 - -Disparities in race/ethnicity/income exist (Environmental Justice)
 - -Differences in susceptibility to near roadway emissions exist
- As public health concerns increase, understanding nearroad exposures is important in identifying and implementing effective mitigation strategies
- These factors should be considered in transportation and urban planning

https://www.epa.gov/smartgrowth

https://www.epa.gov/smartgrowth/hud-dot-epa-partnership-sustainable-communities





Jan Dye EPA ORD National Health and Environmental Effects Research Laboratory 919-541-0678 dye.janice@epa.gov

Richard Baldauf

EPA ORD National Risk Management Research Laboratory EPA OAR Office of Transportation and Air Quality 919-541-4386 baldauf.richard@epa.gov