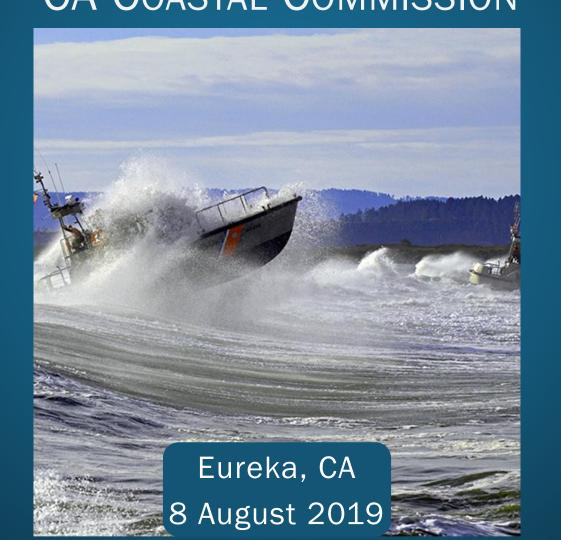
HOODS EXPANSION: INFORMATION WORKSHOP FOR THE CA COASTAL COMMISSION







- Humboldt Harbor Dredging
- Need to expand HOODS capacity
 - EPA Monitoring (2008, 2014)
 - Mounding
 - Expansion Alternatives
- Nearshore Sand Placement Site (NSPS)
- USACE Shoreline monitoring





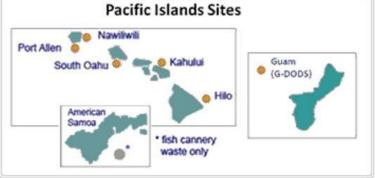
OCEAN DISPOSAL SITES IN EPA REGION 9

Ocean Disposal Sites in Region 9

There are 12 EPA-designated ocean disposal sites for dredged material in Region 9: six along the California coast, five around the Hawaiian Islands, and the newly-established site west of Guam. Each site is managed according to a Site Management and Monitoring Plan (SMMP). EPA also manages one ocean disposal site for fish processor waste in American Samoa.

- Guam Deep Ocean Disposal Site (G-DODS)
 - northwest of Apra Harbor, Guam
- Humboldt Site (HOODS)
 - off Eureka, CA
- San Francisco Deep Ocean Disposal Site (SF-DODS)
 - off San Francisco, CA
- San Francisco Channel Bar Site (SF-8)
 - off San Francisco, CA
- Los Angeles Site (LA-2) -
 - off San Pedro, CA
- Newport Bay Site (LA-3) -
 - off Newport Beach, CA
- San Diego Site (LA-5) -
 - off San Diego, CA
- Hawaii Sites
 - o South Oahu, off Honolulu, HI
 - o Hilo, off Hilo, HI
 - · Kahului, off Maui, HI
 - · Nawiliwili, off Kauai, HI
 - o Port Allen site, Kauai, HI

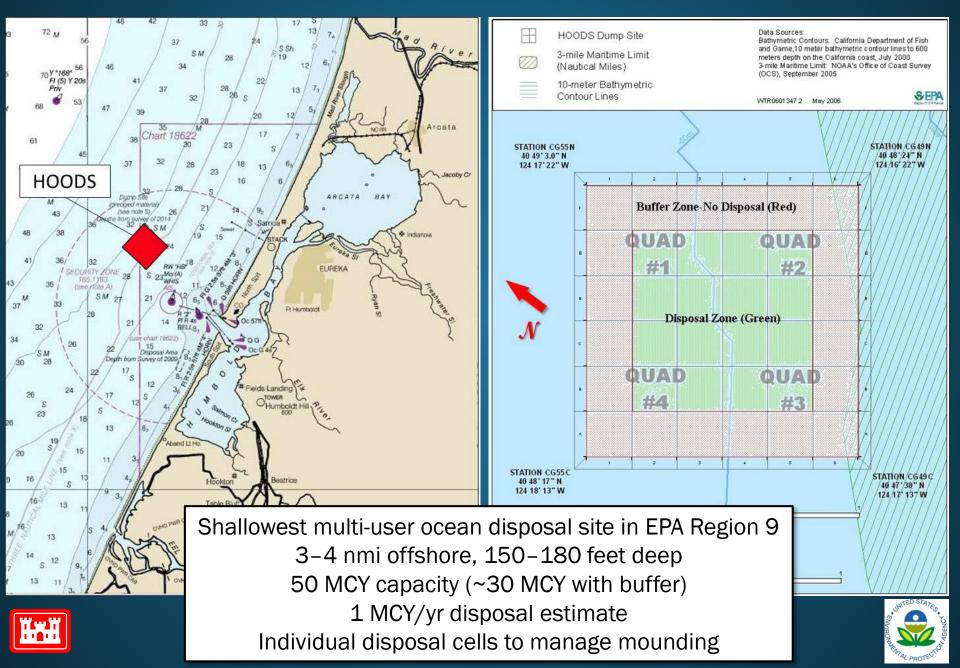






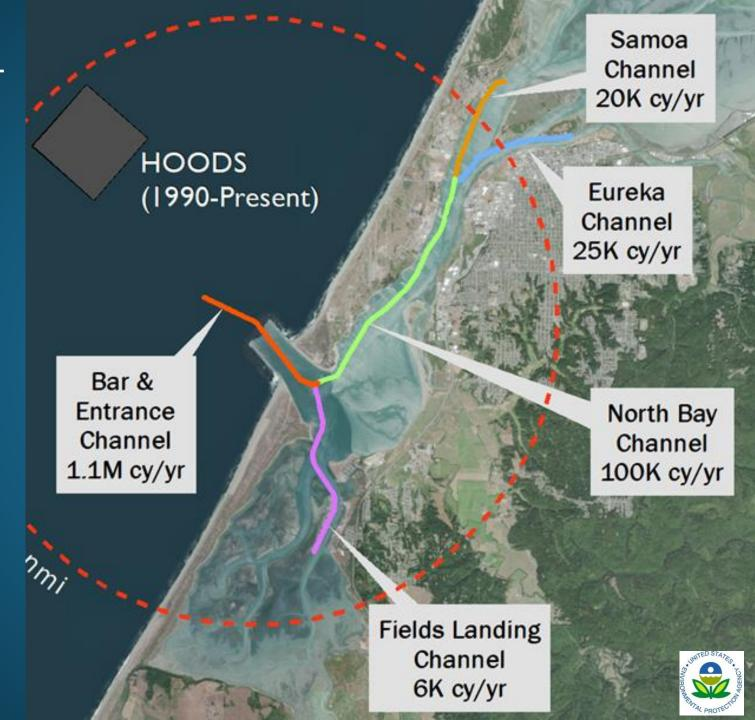


HOODS AS DESIGNATED IN 1995



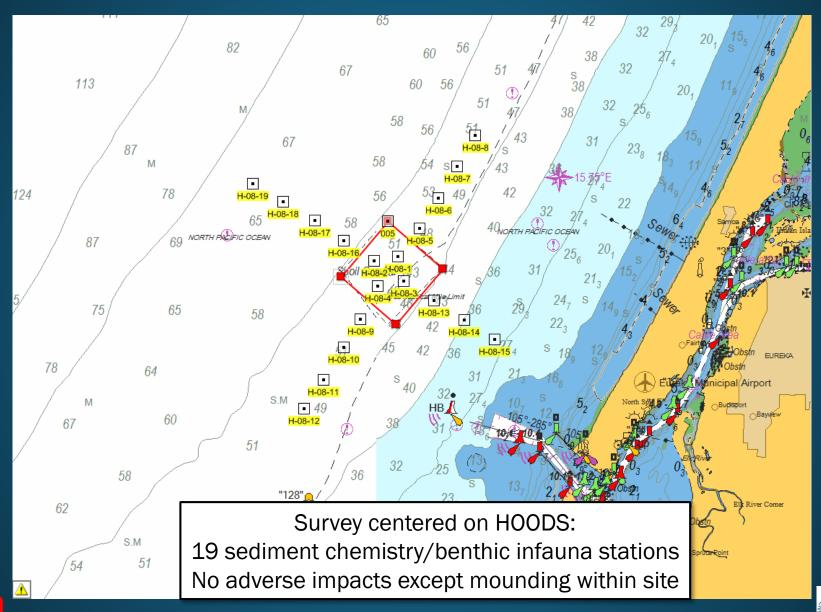
HUMBOLDT HARBOR **FEDERAL** CHANNELS ANNUAL DREDGE VOLUMES

Feb. 2019 backlog is 4 million yd³



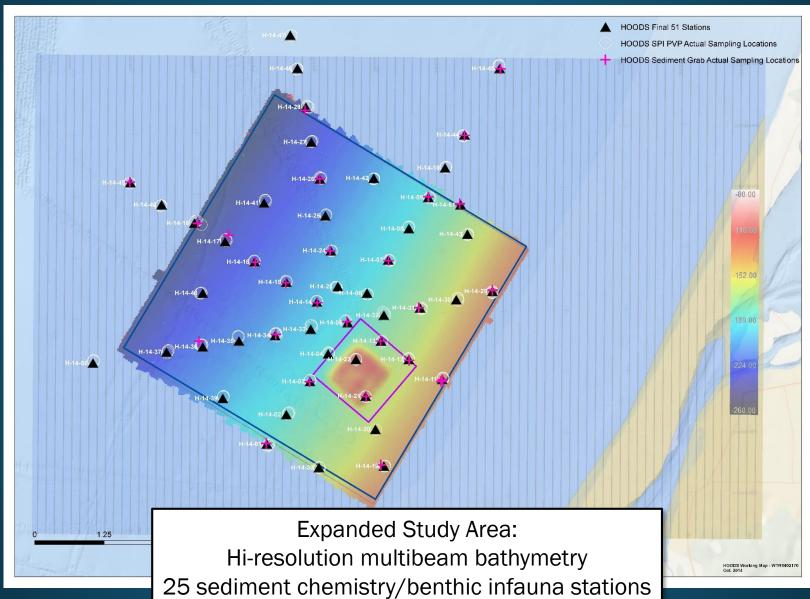


EPA Monitoring in 2008





EPA Monitoring in 2014

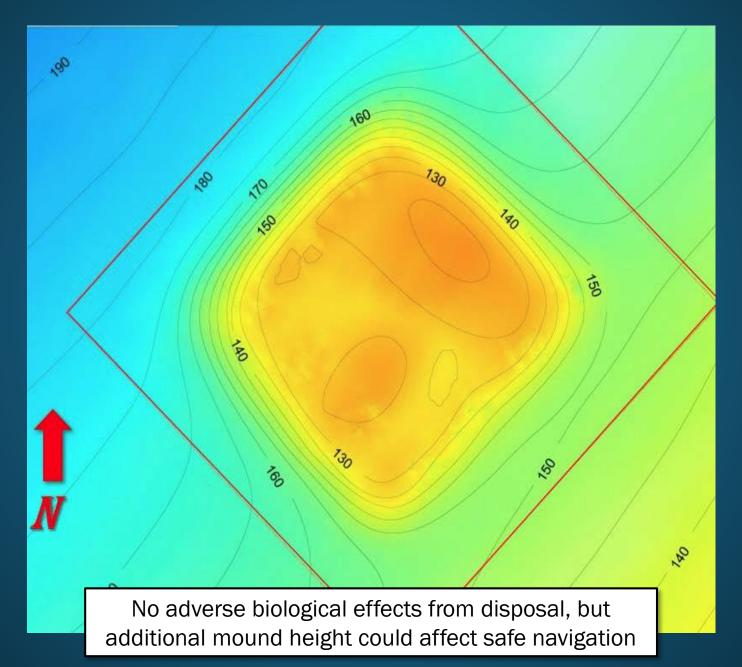


51 SPI and PV imagery stations





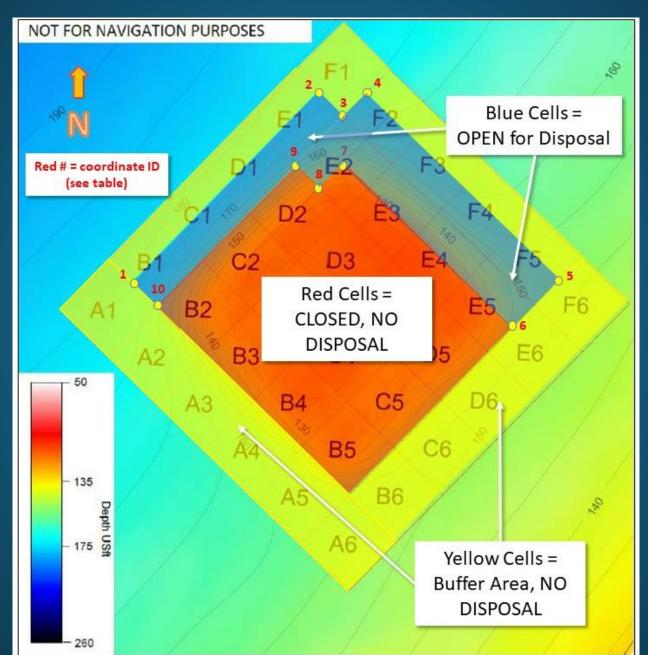
2014 Monitoring Findings







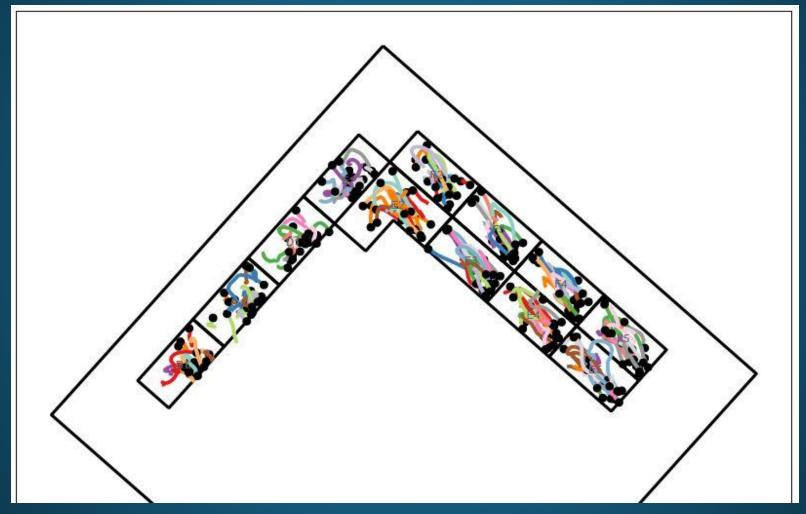
Managing Mounding at HOODS







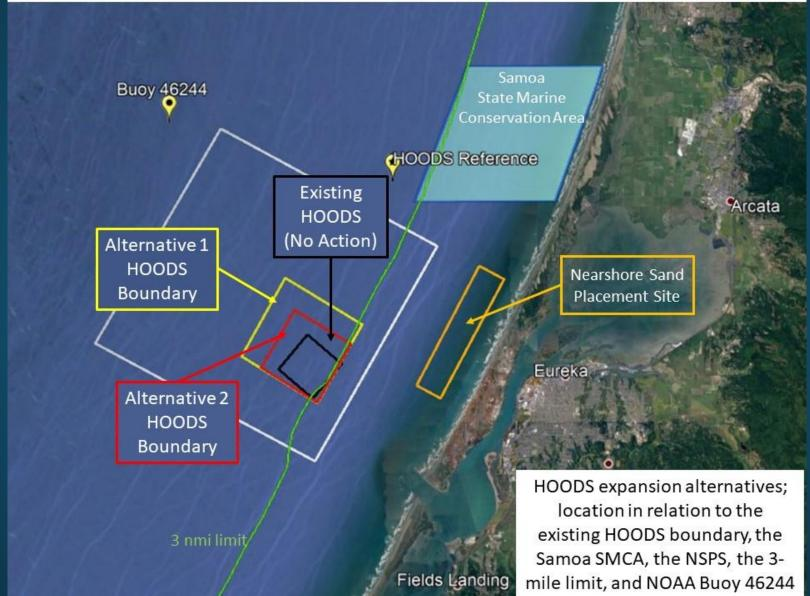
Managing Mounding at HOODS: Active Cells as of 2019







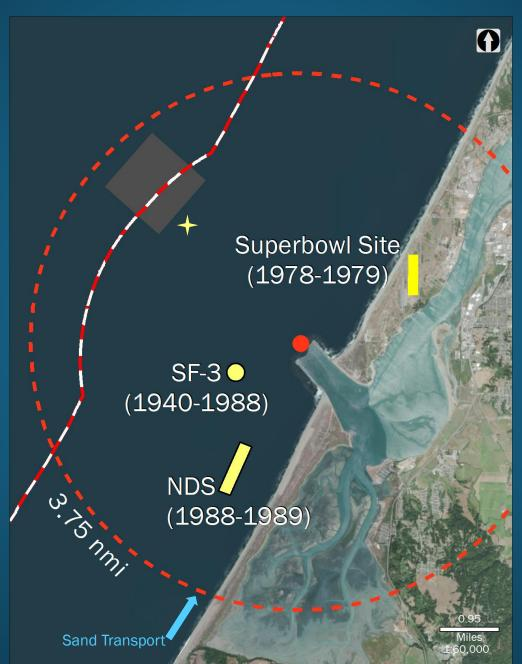
HOODS EXPANSION ALTERNATIVES







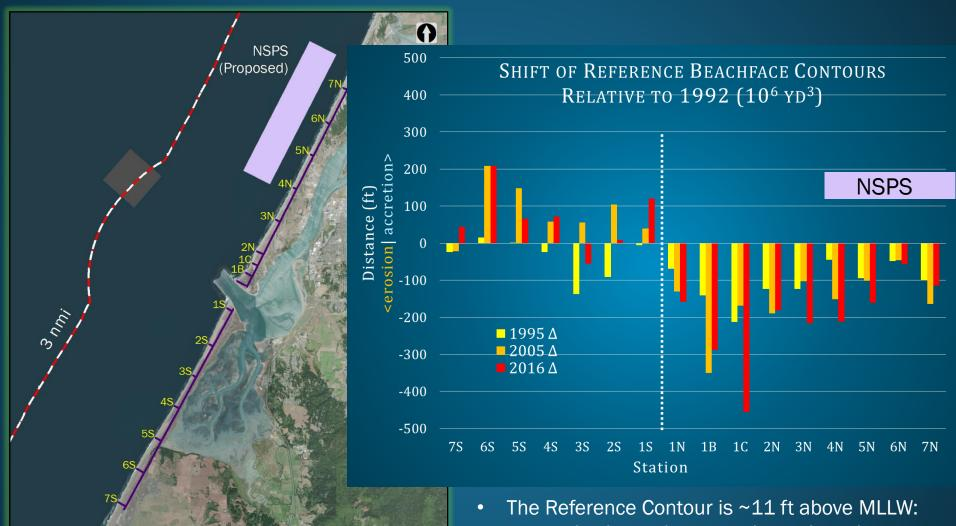
DISPOSAL BEFORE HOODS







HUMBOLDT HARBOR USACE SHORELINE MONITORING



 rectangle shows the approximate longshore location of the NSPS off the eroding North Spit





NEARSHORE SAND PLACEMENT SITE

NEARSHORE SITE

• Length: 20,000 ft

• Width: 4,000 ft

Inner Depth: 25 ft

Outer Depth: 80 ft

Minimum Operating

Depth (Essayons): 40 ft





THIN-LAYER PLACEMENT MINIMIZES NEGATIVE IMPACTS TO NEARSHORE **FISHERIES**





HOODS Expansion: Next Steps

This week: Public Scoping Meetings in Eureka

Early 2020: Publish EA and Proposed Rule

Public Comment Period & Public Meeting(s)

Spring 2020: Response to comments

Coastal Commission Public Hearing

Summer 2020: Publish Final Rule

Use of Expanded HOODS

<u>Future:</u> Monitor Nearshore Sand Placement Site?



For more information, contact Brian Ross, EPA Dredging & Sediment Management Team ross.brian@epa.gov, 415-972-3475



