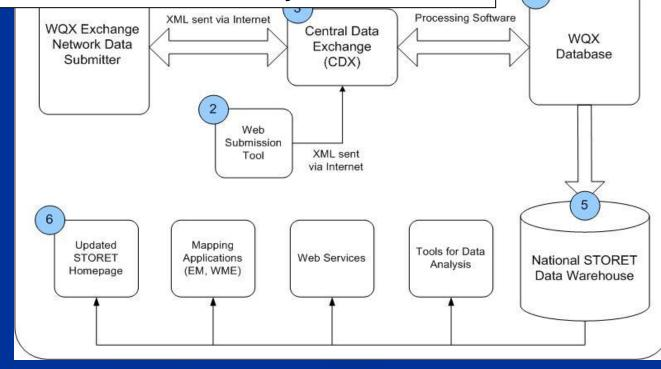
Retrieving Data from the STORET Warehouse

R9 STORET/WQX Workshop for Tribes August 24, 2010

Accessing Data

The National STORET Data Warehouse serves as the national repository for Modern STORET data as well as WQX data. Users may obtain data from the warehouse through the STORET home page : www.epa.gov/storet Web services providing direct access to warehouse data also provide enhanced accessibility to the data.



Data Access Methods

- STORET Data Warehouse Query
- Watershed Summary Tool
- Surf Your Watershed
- STORET Web Services
- Spreadsheet Tool
- Assessment TMDL Tracking and Implementation System (ATTAINS) Webpage
- EnviroMapper for Water
- MyEnvironment

🖉 STORET US EPA -	Windows Internet Explorer
G → US EPA http://w	ww.epa.gov/STORET/
File Edit View Fav	rites Tools Help
	S EPA
TED STA	U.S. ENVIRONMENTAL PROTECTION AGENCY
	STORET/ WQX
Agent	Recent Additions Contact Us Search: O All EPA Go
PROTECTIC	You are here: EPA Home » Water » OWOW » AWPD » STORET/ WQX
	Welcome to STORET and WQX, EPA's repository and framework for sharing water monitoring data.
About STORET/ WQX	
Data download	The STORET (short for STOrage and RETrieval) Data Warehouse is a repository for water quality, biological, and physical data and is used by state environmental agencies, EPA and other federal agencies, universities, private citizens, and many others. Take a minute to browse around our site or click on the water drop to retrieve monitoring data!
Online Tutorials	ninde to browse around our site of dick on the water and browning datas
Data Submittal	
Useful Internet Links	Features
Support	Download Data
Tools/ Web Services	
Frequent Questions	Watershed Summary
	WQX and WQX Web

About STORET/ WOX | Support for Data Owners | Obtaining Water Quality Data | Useful Links | Commonly Asked Questions

Fact Sheets STORET Web Services WQX Web Tutorial Videos Distributed STORET Archives

If you have a question or comments on this website or on the STORET system, please call STORET User Assistance at 1-800-424-9067, or send us an email at <u>STORET@epa.gov</u>.

EPA Home Privacy and Security Notice Contact Us

http://www.epa.gov/STORET/ Print As-Is

Last updated on Monday, November 02, 2009

🖉 STORET US EPA -	Windows Internet Explorer	
US http://w	ww.epa.gov/STORET/dbtop.html	Coogle
File Edit View Favo	rites Tools Help	
	SEPA	👌 🔹 🔂 👘 👘 Page
About STORET/WQX Data download Online Tutorials Data Submittal Useful Internet Links Support Tools/ Web Services	Storet/WQX Recent Additions Contact Us Search: O All EPA You are here: EPA Home * Water * OWOW * AWPD * STORET/ WQX * Data Download STORET Database Access STORET data available on the Internet is divided into two separate databases, according to when it w call the older of these two databases the STORET Legacy Data Center (LDC for short), and the more	
Frequent Questions	STORET Legacy Data Center	The STORET Data Warehouse
	Data supplied to EPA before 1999 were all placed in Legacy STORET. This system, designed in the 1960s, was a pioneer in long term archival of field water monitoring results.	All data supplied to EPA since January 1, 1999 have been placed in the STORET Data Warehouse. A full description of the design of this system can be examined on our <u>introduction</u> page.

The Legacy Data Center contains data of undocumented quality. Further, these data are static. The Legacy Data Center does not permit updates, and data here will not change over time. All new data are being entered into Modernized STORET. Because the data do not change over time, it is never necessary to repeat a specific download.

Browse or Download Legacy STORET Data

NOTE:

All data owned by STORET Agency "112WRD" (the United States Geological Survey) have been removed from the STORET Legacy Data Center (LDC). In the future, STORET will no longer maintain the "112WRD" USGS data on the STORET Legacy Data Center (LDC).

Water quality data owned by the USGS remains available for both browse and download from their web site. Please visit the USGS Water web site at http://water.usgs.gov/nwis [EXIT Disclaimer) for further information about data available from USGS.

EPA Home | Privacy and Security Notice | Contact Us

the addition of new data by their owners.

The STORET Data Warehouse is currently receiving new data on a regular basis, including data being submitted via WQX, and

Browse or Download

Modernized STORET Data

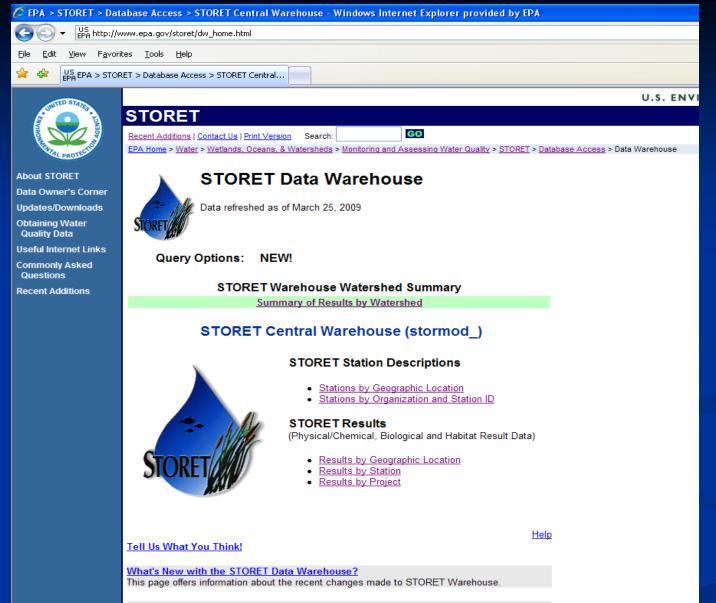
will continue to do so for the foreseeable future. Downloads performed for the same sites may differ over time as a result of

http://www.epa.gov/STORET/dbtop.html Print As-Is

Last updated on Monday, November 02, 2009

STORET Data Warehouse: Main Steps for Querying Data

- Go to STORET main page: <u>http://www.epa.gov/storet/</u>
- Click the **Download Data** link
- Click the Browse or Download Modernized STORET Data Button
- Define your query
- Request the data from your query results
- Receive e-mails and use link to download results
- Unzip text file from download
- Import the data into Excel or Access, or other software
- Sort the data
- Analyze the data
- http://www.epa.gov/STORET/archive/Downloading STORET Data.pdf



How to Query and Download Data

This exercise gives step by step instructions on how to generate, download, export (to Microsoft Excel or Access), and analyze a data query from the STORET Data Warehouse as well as the new Watershed Summary.

* Adobe Acrobat® Reader required.

Watershed Summary Tool

- Provides Access to Summary Data about 8-Digit USGS HUC
- Good Tool to find out:
 - Organizations that Conduct Monitoring Activities in Watershed
 - Stations that are Monitored in Watershed
 - Characteristics that have been Analyzed in Watershed

<u>http://www.epa.gov/STORET/wtshd_summary.html</u>

Recent Additions | Contact Us | Print Version Search: GO EPA Home > Water > Wetlands, Oceans, & Watersheds > Monitoring and Assessing Water Quality > STORET > Data Warehouse

Results by Watershed



3 Organizations, 10 Stations, 323 Characteristics, 23,222 Results Organization All Organizations of the Watershed CADWR - California Department of Water Resources 01/14/1992 - 03/04/2002 (60) Records 1 Stations 60 Physical, CALSWAMP - CA Surface Water Monitoring Program (California) 02/26/2002 - 06/18/2002 (349) Records 2 Stations

Surf Your Watershed

- Allows you to find out what 8-digit HUC your area of interest is in
- Can retrieve data from STORET Data Warehouse through Surf Your Watershed by clicking the link: "Water quality monitoring data from this watershed"
- <u>http://cfpub.epa.gov/surf/locate/index.cfm</u>

🖉 Surf Your Watershed Surf Your Watershed US EPA - Windows Internet Explorer		
	Google	<u>م</u>
File Edit View Favorites Tools Help		
😵 🕸 US Surf Your Watershed Surf Your Watershed US EPA	🟠 • 🗟 · 🖶 • 🖻	Page 🔹 🎯 Tools 🔹 🎇
U.S.	ENVIRONMENTAL PROTECTION AGENC	Y ^
Surf Your Watershed	Share	
Contact Us Search: O All EPA @ This Area Go You are hares: EPA Home * Water * Wetlands, Oceans, & Watersheds * Watersheds * Adopt Your Watershed * Surf Your Watershed * Home		
Tou are here: EPA Home * Water * Wettands, Oceans, & Watersheds * Watersheds * Adobt Tour Watershed * Surr Tour Watershed * Home		
Surl Your Watershed Our Web site will be operating at diminished capacity because of scheduled maintenance on Saturday, August 7, 2010. We apologize for any inconvenience.		
Home Surf Your Watershed		
Adopt Your Watershed Help Find your <u>watershed</u> using the form below. Once you locate your watershed,		
simply click on the first link, "citizen-based groups at work in this watershed," to find a listing of organizations that are working to protect water quality. You		
may wish to contact one of these groups to find out about deanups,		
monitoring activities, restoration projects and other activities.		
Add this widget to your page		
Find your watershed		
Step 1) Pick your geographic unit:		
Zip Code (5 digit number)		
City Name Watershed Name (Name associated with 8 digit HUC code)		
State (2-character state abbreviation) Stream (Stream name and state abbr., e.g., Fall Creek, NC) ✓		
Step 2) Enter your geographic information:		
Locate by state		
Choose a state or territory from the map below or the list to the right. Alabama		
A A A A A A A A A A A A A A A A A A A		
Add your watershed groups.		
		•
📕 Start 🖉 🕼 😰 🗅 🚳 🖉 Tohay - Microsoft Out 😰 C-Upog ments and Se 🖉 Microsoft PowerPoint	100% at 0.00% 1.00%	€ 100% ·

STORET Webservices

- Protocol that allows computers to share data over the internet in an automated way
- Can be called from user created programs and applications
- STORET Webservices do not require any authentication
- <u>http://www.epa.gov/STORET/web_services.html</u>

Spreadsheet Tool

- Pulls data from STORET Data Warehouse using Webservices
- Provides ability to filter and graph STORET data
- Available on STORET Webservices webpage

Web Service_Data_browser2.4.x/s [Compatibility Mode] - Microsoft Excel										_ = x													
									@ _ = ×														
-	🔏 Cut		Arial 🔻	12 - A* -		No 15	- Man Test	Canada		Normal Val	Norma	- Rev	4	Good	Noutral		-	-	Σ Aut	oSum • /			
4	Copy			12 • A A				General •		Normal_Valu				Good	Neutral			P 💶	💽 Fill				
Pas'	te 🍼 Format	t Painter	<u>B</u> <i>I</i> <u>U</u> •	🗄 • 🚺 • 🗛			📴 Merge & Center 👻	\$ ~ % , .00	Conditional For Formatting * as Ta		Check	Cell Exp	planatory	Followed Hyp.	Hyperlink	<u>ت</u> ک	Insert L	elete Forma	t 📿 Clei	ar≠ F	ort & Find & ilter * Select *		
	Clipboard	Fa .	Fon		F9	Alignment	F9	Number 🖓				Styles						Cells		Editir	ng		
1	C1		- (2	£																			
	G1 A	1	• (* B	fx	С		D	E	F	G	Н				K	1	M	N	0	P	Q	R	-
1	HUC:	1801	20109 - Lowe	r Sacramer		Get Da	Organization:				1		(Get Monitoring R	1000 E	-			IUC:		-	1.4	Choose
	100.	1002	L0103 - L0We	Jacramer		hese Stations	Ram rounded	Conservation and Conservations			1			g					100.				Choose
2					iviap tri	nese Stations	Choose Station:	4901600										0	rganizati	onld			
4																			ADWR	onia			stationId
		nld hydro	ologicUnitCode				stationId		Activity StartDate				LatitudeMea		eMeasure				ARSTEST				1021.00
	CADWR					Vater Resources Vater Resources	1021.00 1023.00		07/11/1984 05/21/1991	04/09/1987 12/16/1993	Physical Physical	120		0	0				otal				1023.00
	CADWR					Vater Resources	1028.00		07/21/1983	12/16/1993	Physical	394		0	0								1029.00
	CADWR					Vater Resources	1029.00		02/24/1983	06/22/1983	Physical	11		0	0								1130.00
	CADWR					Vater Resources	1130.00		06/23/1998	02/16/2000	Physical	49		0	0								1182.00
	CADWR					Vater Resources of Water Resource	1182.00 ces 1184.00		07/22/1998 07/22/1998	05/16/2002	Physical Physical	107 107		0	0								1184.00 1186.00
	ADWR					of Water Resource			07/21/1998	05/15/2002	Physical	129		0	Ő								1510.00
	CADWR					of Water Resource				02/05/2002	Physical	75		0	0								2645.00
	CADWR					of Water Resource				04/28/2004	Physical	111		0	0								2646.00 2647.00
	CADWR					of Water Resource of Water Resource			08/01/2002 08/01/2002	04/28/2004 04/28/2004	Physical Physical	69 83		0	0								2647.00
	ADWR					of Water Resource				04/28/2004	Physical	71		0	0								2649.00
	CADWR		18020109	California D	epartment of	of Water Resource	es 2649.00	LI003E	08/01/2002	04/28/2004	Physical	80		0	0								2650.00
	CADWR					of Water Resource			08/01/2002	04/28/2004	Physical	84		0	0								2651.00
	CADWR					of Water Resource of Water Resource				04/28/2004 04/20/2004	Physical Physical	89 66		0	0								2652.00 2653.00
	CADWR					of Water Resource			08/01/2002	04/28/2004	Physical	90		0	0								2654.00
	CADWR					of Water Resource			08/01/2002	04/20/2004	Physical	88		0	0								336.00
	ADWR					of Water Resource			01/15/1993	04/12/1993	Physical	18		0	0								337.00
	CADWR					of Water Resource of Water Resource			12/29/1992 12/10/1992	06/27/1996 04/12/1993	Physical Physical	1726		0	0								338.00 339.00
	ADWR					of Water Resource				04/22/2004	Physical	809		0	0								346.00
	CADWR					of Water Resource				04/28/2004	Physical	856		0	0								420.00
	CADWR					of Water Resource			03/09/1976	04/28/2004	Physical	834		0	0								422.00
	CADWR					of Water Resource of Water Resource				04/28/2004 04/28/2004	Physical Physical	827 946		0	0								423.00 424.00
	ADWR					of Water Resource				04/28/2004	Physical	1028		Ö	0								425.00
	ADWR		18020109	California D	epartment of	of Water Resource	es 425.00		04/01/1996	06/27/1996	Physical	383		0	0								438.00
	CADWR					of Water Resource				03/22/1990	Physical	28 5430		0	0								439.00 442.00
	CADWR					of Water Resource of Water Resource			03/08/1976 03/08/1976	04/28/2004 04/13/2004	Physical Physical	5430 1400		0	0								442.00
	ADWR					of Water Resource			04/05/1988	04/30/2004	Physical	36007		0	0								447.00
	CADWR		18020109	California D	epartment of	of Water Resource	es 447.00		12/10/1992	04/25/1994	Physical	74		0	0								448.00
	ADWR					of Water Resource			04/14/1989	10/01/2003	Physical	1196		0	0								451.00
	CADWR					of Water Resource of Water Resource			12/07/1976 09/30/1994	04/28/2004 01/28/2004	Physical Physical	1497 671		0	0								452.00 453.00
	ADWR					of Water Resource			02/18/1981	04/29/2004	Physical	1298		0	0								454.00
44 (CADWR		18020109	California De	epartment of	of Water Resource	es 454.00	SR080E	02/18/1981	04/29/2004	Physical	1388		0	0								494.00
	CADWR					of Water Resource				04/28/2004	Physical	696		0	0								499.00
	CADWR					of Water Resource of Water Resource			03/09/1976 12/01/1992	04/22/2004 12/10/1992	Physical Physical	925		0	0								504.00 505.00
	CADWR					f Water Resource			11/13/2000	11/02/2001	Physical	444		0	0								506.00
49 (CADWR		18020109	California De	epartment of	of Water Resource	es 506.00	XC001N	03/09/1976	04/15/2004	Physical	661		0	0								507.00
	CADWR					of Water Resource			12/10/1992	12/10/1992	Physical	2		0	0								732.00
						of Water Resource			01/10/1992 09/17/1967	09/14/1995 12/10/2002	Physical Physical	73 740		0	0								733.00
14 4	► ► WATE	RSHED	USGS LISTED	_WATERS C	DATA / CHAR	TS STATION_I	NFO Values				a nosi al	1).400							>
Dead	v 👫																					× 0	

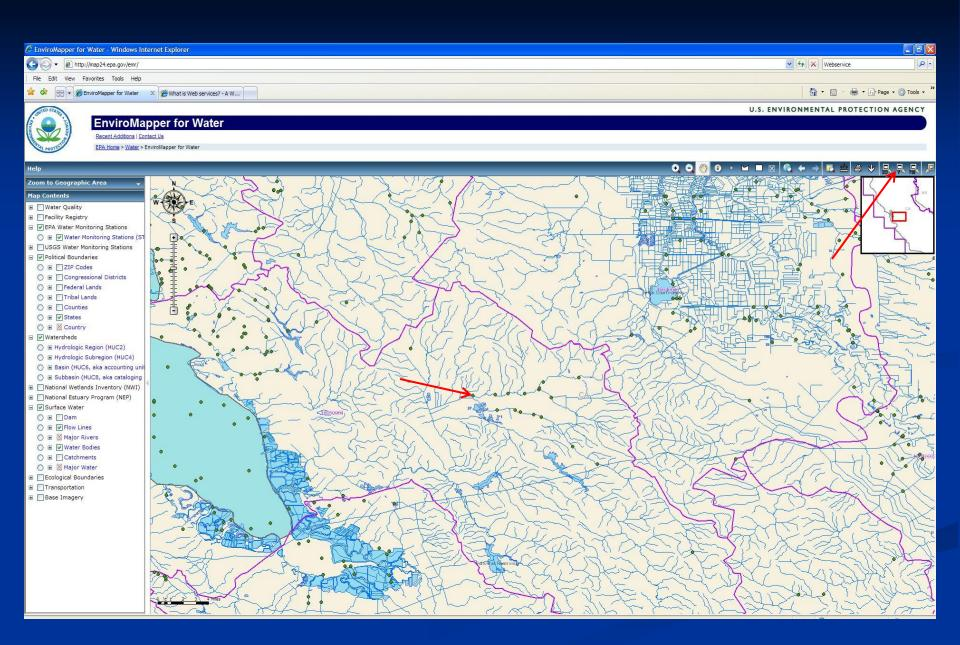
ATTAINS

- Assessment TMDL Tracking and Implementation System
- Integrated Reporting Data Surface Waterbody Assessments and TMDLs
- Also allows downloading of available watershed summary information and monitoring data for that watershed from the STORET Warehouse
- <u>http://www.epa.gov/waters/ir/index.html</u>

🖉 Water Quality Asse	essment and TMDL Information (ATTAINS) WATERS US EPA - Windows Internet Explorer	
GO - US http:/	//www.epa.gov/waters/ir/index.html	👻 🍫 🗙 Webservice 👂 -
File Edit View Fa	avorites Tools Help	
😭 🍄 😁 🕶 US W	Vater Quality Assessmen X 🖉 What is Web services? - A W	🐴 🔹 🗟 👘 🖶 Page 🗸 🎯 Tools 🗸 🍟
ALL STA		U.S. ENVIRONMENTAL PROTECTION AGENCY
About WATERS Overview Geography Architecture Tools Data Documents Reporting	<form> Water registering in grant in the first registering in the first</form>	
	Waterbody Name: O Impaired Waters and TMDL Information	-
	Reset Search	
	Use the radio buttons on the right to limit the results of your search. (Note: Total Maximum Daily Loads, or TMDLs, are pollutant "budgets" developed to restore waters that are impaired).	

EnviroMapper for Water

- Provides mapping of waters based on NHDPlus
 Can display STORET Monitoring Stations
 Monitoring data may be pulled from STORET by:
 - Clicking on Station points
 - Using the Report Query Builder
- <u>http://map24.epa.gov/emr/</u>



MyEnvironment

- Provides cross section of environmental information through map display for various environmental media (Air, Water, Land, Health, Ecology)
- Can map STORET Stations and Download data through clickable map interface
- <u>http://www.epa.gov/myenvironment/</u>

