Beach Sanitary Surveys

Old Idea
New Application

Shannon Briggs

briggss4@michigan.gov

517-284-5526

http://www.who.int/water sanitation health/bathing/Annapolis.pdf



WHO/SDE/WSH/99.1 Original: English Dist : Limited

HEALTH-BASED MONITORING OF RECREATIONAL WATERS: THE FEASIBILITY OF A NEW APPROACH (THE 'ANNAPOLIS PROTOCOL')

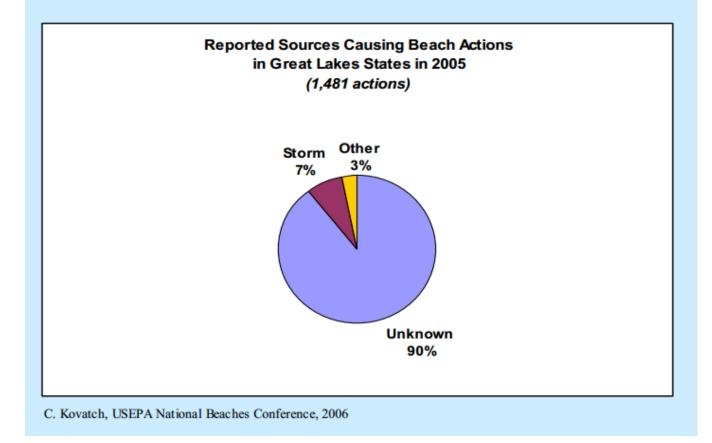
OUTCOME OF AN EXPERT CONSULTATION, ANNAPOLIS, USA CO-SPONSORED BY USEPA



Beach Sanitary Surveys

Impact
Approach
Training

Do we know what the sources are?



Can't fix what you don't know.

We didn't know 90% of the problem.

61 beaches

2007 Beach Sanitary Survey Great Lakes Pilot Project



http://water.epa.gov/type/oceb/beaches/upload/2008 05 29 beaches sanitarysurvey pilot-summary.pdf

Make it EASY!!!

At the Beach

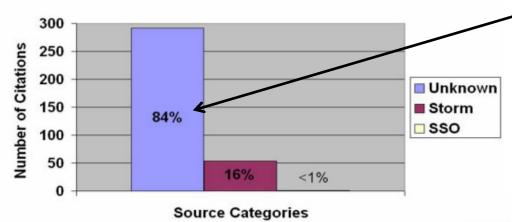
- Collect data while at beach
- Paper copies
- Mobile Device

Back in the Office

Collect data from Web sites

Why is your beach closed?

Figure 1.
Sources Identified in the 2006 Beach Survey
For US Beaches in the 2007 Pilot Sanitary Survey



Before Sanitary Surveys 84% Unknown Sources

After Sanitary Surveys 24% Unknown Sources

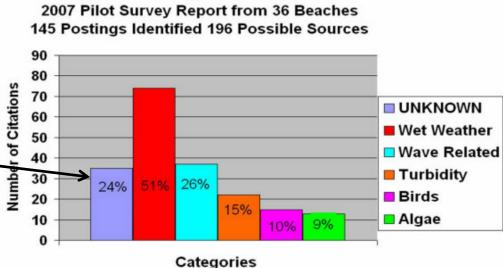
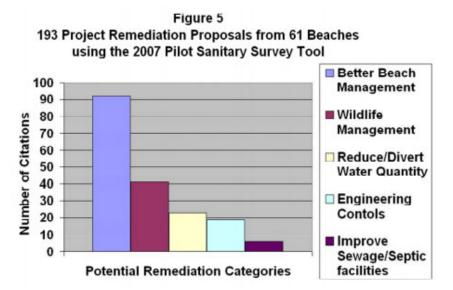
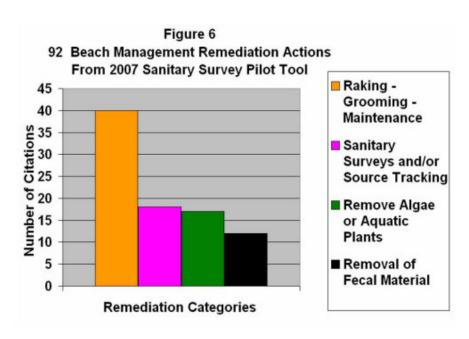


Figure 2

What else did we learn?

Best Management Practice for beaches!





Environmental Canine Services LLC

- Karen & Scott Reynolds
- Northeastern Region Team & headquarters based in New Hampshire
- Partnering with FB Environmental to increase client services



s.reynolds@ecsk9s.com

www.fbenvironmental.com

Midwestern Region-Lansing, MI

- Team Leader Daniel Ringel
- New handler in training Laura Symonds (not pictured)

d.ringel@ecsk9s.com



Chill'n with buddy Sky

Western Region- N. California

Team Leader – Laurie Leach



Training Coordinator– Gwen Jones

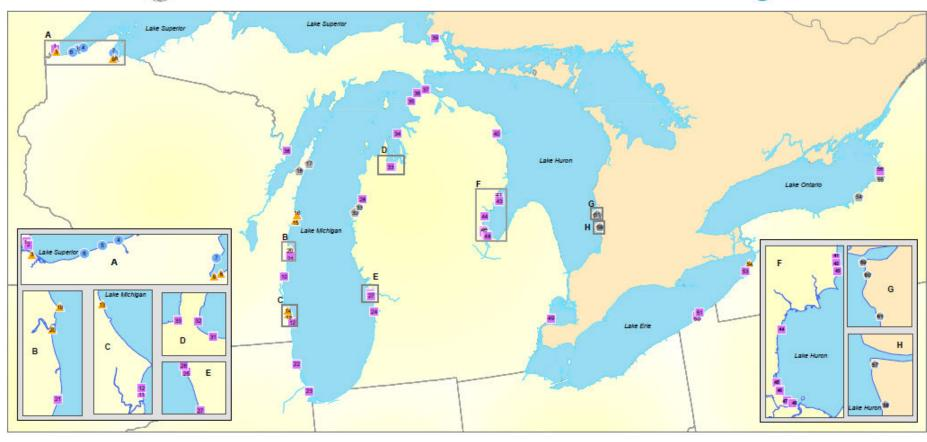


I.leach@ecsk9s.com

g.jones@ecsk9s.com

🥯 GREAT LAKES BEACH SANITARY SURVEY LOCATIONS 🍩





Lake Superior

2 NEW DULUTH BOAT CLUB 14TH STREET

Wisconsin 3 BARKERS ISLAND INNER BEACH

- 4 BRULE RIVER STATE FOREST BEACH #1
- 5 BRULE RIVER STATE FOREST BEACH #2 6 BRULE RIVER STATE FOREST BEACH #3
- 7 THOMPSON WEST END PARK BEACH **B KREHER PARK BEACH**
- 9 MASLOWSKI BEACHES

Lake Michigan

- 10 UPPER LAKE PARK BEACH
- 11 NORTH BEACH 12 ZOO BEACH
- 13 BENDER BEACH 14 GRANT PARK BEACH
- 15 NESHOTAH BEACH
- 16 POINT BEACH STATE PARK CONCESSION STAND BEACH
- 17 WHITEFISH DUNES BEACH
- SUNSET PARK BEACH STURGEON BAY
- 19 DELAND PARK BEACH
- 20 GENERAL KING PARK BEACH 21 KONLER ANDRAE STATE PARK NORTH BEACH

- 23 JACKSON PARK BEACH
- Illinois
 22 HIGHLAND PARK ROSEWOOD BEACH

- 25 GRAND HAVEN CITY BEACH 26 GRAND HAVEN STATE PARK 27 ROSY MOUND RECREATION AREA
- 29 SUNDLING PARK
- 30 MAGOON CREEK
- TRAVERSE CITY STATE PARK BEACH
- 32 EAST BAY PARK BEACH 33 BRYANT PARK BEACH
- 35 CROSS VILLAGE BEACH
- 36 WILDERNESS STATE PRAK
- 37 MACKINAW CITY LIGHTHOUSE PARK 38 HENES PARK

Lake Huron

- 41 DYER RD. BEACH 42 SNGING BRIDGE BEACH
- 43 TWINING RD, BEACH
- 44 WHITES BEACH
- 45 SOUTH LINWOOD BEACH TOWNSHIP PARK 46 BRISSETTE BEACH TOWNSHIP PARK
- 47 BAY CITY STATE RECREATION AREA 45 WENONA BEACH
- 57 BAYFIELD MAIN BEACH 58 BAYFIELD SOUTH BEACH
- 59 GODERICH MAIN BEACH
- 60 GODERICH ST. CHRISTOPHERS BEACH 61 GODERICH ROTARY COVE BEACH

Michigan
39 ST. MARYS RIVER-SUGAR ISLAND TOWNSHIP PARK.

Lake Ontario

New York 54 FAIR HAVEN BEACH STATE PARK

51 BEACH 10 (BUONY BEACH) 58 SELKIRK SHORES STATE PARK New York 52 EVANS TOWN PARK 56 SANDY ISLAND BEACH STATE PARK



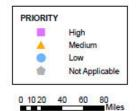


Lake Erie

Pennsylvania.

53 LAKE ERIE BEACH

49 PIER PARK



Map by: Mari Nord 3/13/00

Impact of Sanitary Surveys

Before 2007

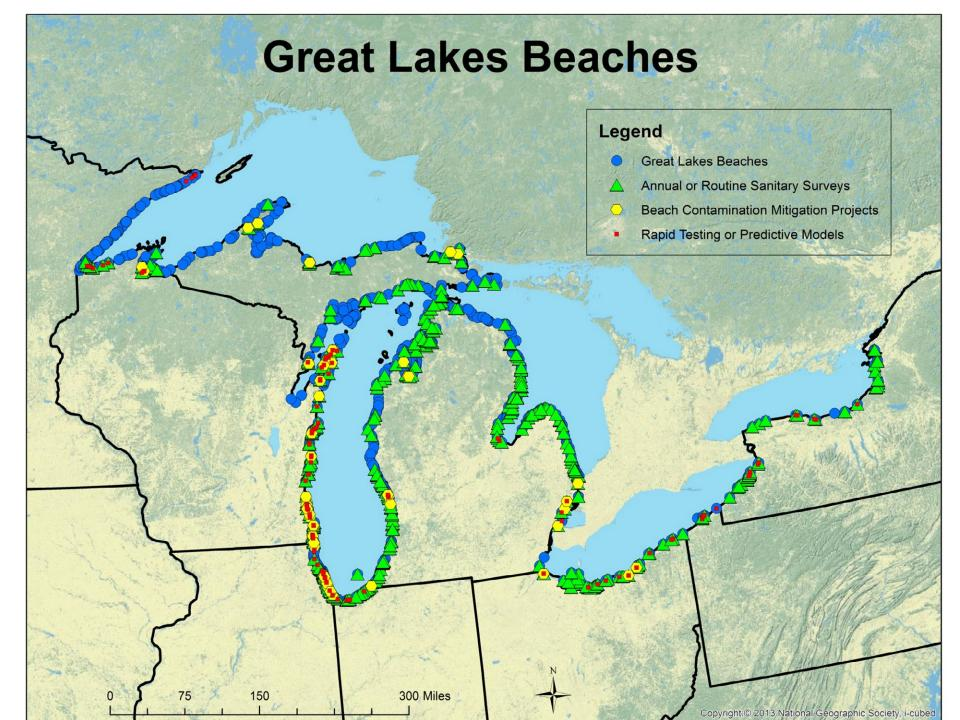
84% to 90% unknown sources

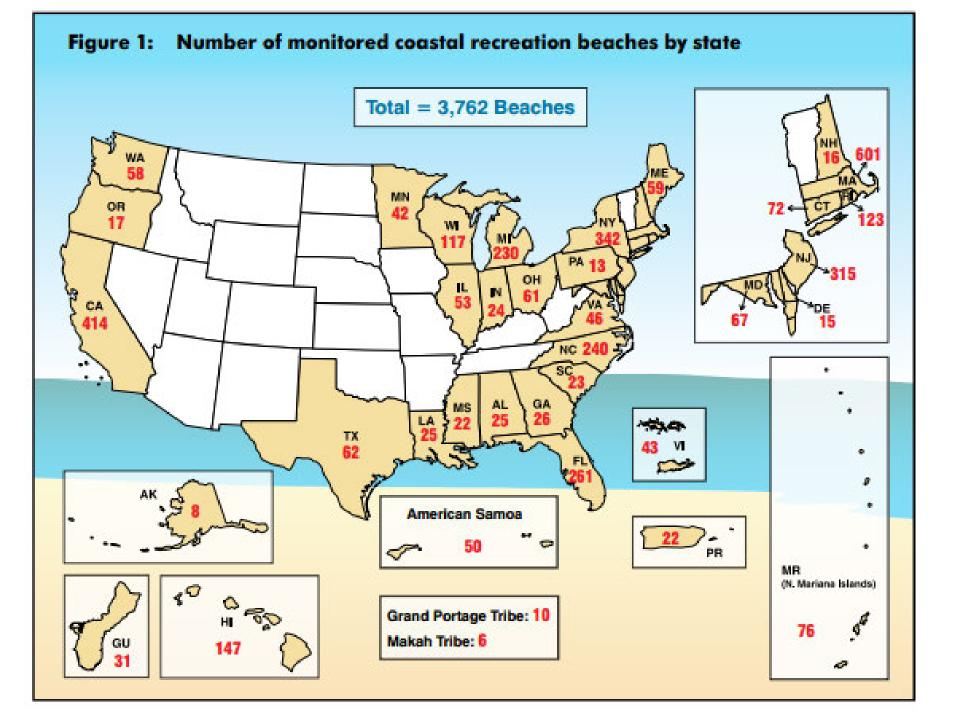
After 2007

24% unknown sources

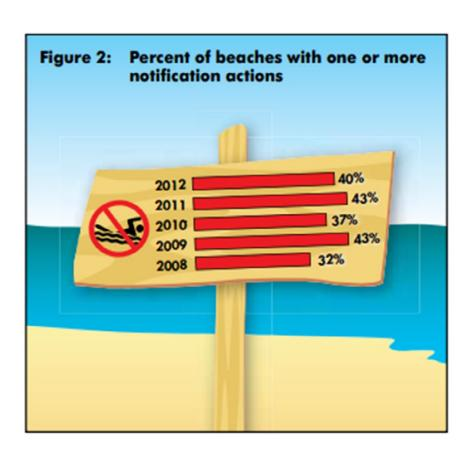
Now

< 20% unknown sources at 488 beaches 69 beaches mitigation measures 133 beaches with predictive modeling





Consider National Impact of Sanitary Surveys



40% of monitored beaches report actions

That's 1,500 beaches

About 80% report unknown sources

That's 1,200 beaches

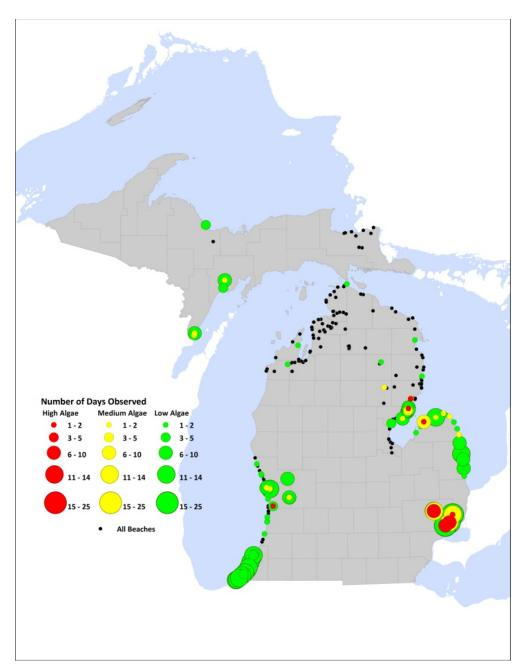
2012 Waterbodies with Designated Uses Impaired by E.Coli Legend River Segments with an E.Coli Impairment Beaches and Point Locations with an E.Coli Impairment Lakes (and St Mary's River) with an E.Coli Impairment Data Source: MDEQ ADB

Sanitary Surveys

Identifying sources at 17 of 19 GL beaches (89%) AND 11 of 24 inland beaches

Other Uses?

Sanitary
Surveys
and Algae
Monitoring



Sanitary Survey Stats

- 3,424 at 252 GL beaches in 2011
- 3,804 at 238 GL beaches in 2012
- 2,304 at 176 GL beaches in 2013
 - 254 at 21 inland lake beaches in 2012
- + 682 at 64 inland lake beaches in 2013
 - 10,468 at 316 beaches in Michigan in 3 yrs

Get a database and website!







My Beaches

My Orgs

My Profile

Log Out

Detroit River - Belle Isle Beach

(Change Beach) Monitoring Point: Surveyor(s): at: Survey Performed On: Surveyor Affiliation: **General Beach Conditions Water Quality Bather Load Potential Pollution Sources** Air Temperature-°F Air Temperature: Wind-Direction (e.g., E or 90°): Wind Speed: mph Last Rain Event- hours ago and measured Occurred Intensity: Weather Conditions-Weather Conditions:







My Beaches

My Orgs

My Profile

Log Out

Detroit River - Belle Isle Beach

(Change Beach) Monitoring Point: Surveyor(s): at: Survey Performed On: Surveyor Affiliation: **General Beach Conditions Water Quality Bather Load Potential Pollution Sources** Water Temperature °F Water Temperature: Color-Change in Water Color? Description (if checked): Odor-Water Odor: Description (if other): Turbidity-Turbidity: NTU:







My Beaches

My Orgs

My Profile

Log Out

Detroit River - Belle Isle Beach

(Change Beach) Monitoring Point: Surveyor(s): at: Survey Performed On: Surveyor Affiliation: **General Beach Conditions Water Quality Bather Load Potential Pollution Sources** Number of People-Out of the water: In the water: Total People: 0 Activities-Description (if other): # of People: Activity: Add Activity **Number Of People** Comments / Observations-







My Beaches

My Orgs

My Profile

Log Out

Detroit River - Belle Isle Beach

(Change Beach) Monitoring Point: Surveyor(s): at: Survey Performed On: Surveyor Affiliation: **General Beach Conditions Potential Pollution Sources Water Quality Bather Load** Source of Discharge-Name of Source: Latitude: Longitude: Pollution Conduit: Description (if other): Flow Rate: Volume: Amount: Characteristics: Add Flow Rate Characteristics Conduit Name **Amount** Volume Bacteria Samples-Did you collect any bacteria samples from the sources listed in the table above? OYes No Floatables-

Products from Sanitary Survey

CLEAN BEACHES
Sources Identified
Sources Corrected or Eliminated
Develop Forecast Models
Develop BMPs for Beaches
Redesign Beaches

Basic Approach

Beaches with or without monitoring data

- Annual Sanitary Survey to determine if monitoring is needed
 - Use maps
 - Visit beach in person
 - Look at watershed

Identify Beach

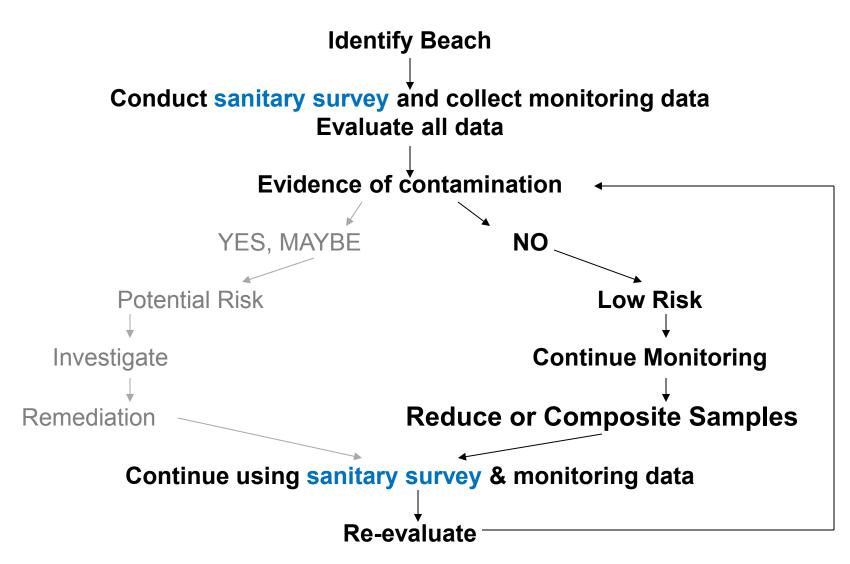
Conduct Sanitary Survey

Next Approach

Beaches with monitoring data that consistently meet water quality standards

- Routine Sanitary Survey to put bacteria data into context
 - Look at potential sources that may have an impact
 - Look for strengths of the beach that help water quality

Sanitary Surveys & Monitoring

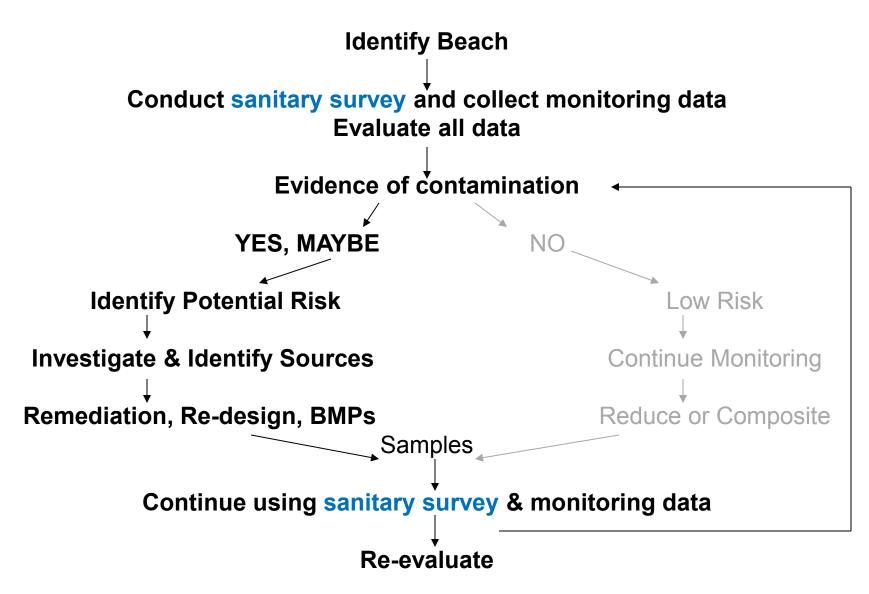


Intense Approach

Beaches with monitoring data that DO NOT consistently meet water quality standards

- Routine Sanitary Survey to put bacteria data into context
- Why is the beach closed?
- What and Where is the source of contamination?
- Impact at least 40% of Nation's Beaches
 - That's 1,500 Beaches!!

Sanitary Surveys & Monitoring



Daily and Annual Training

Beachnet listserv

http://www.great-lakes.net/glba/beachnet.html

Great Lakes Beach Association Conferences

http://www.great-lakes.net/glba/2012conference.html

2012 Mission Point, Mackinac Island



Toronto 2014



2013 Blue Harbor Resort, Sheboygan Wisconsin



Sanitary Survey Videos

- Healthier Beaches
- http://www.youtube.com/watch?v=GoCEsXTgKxl
- Sanitary Survey Part 1 Urban Beach
- http://www.youtube.com/watch?v=FMuMrfGliH4
- Sanitary Survey Part 2 Rural Beaches
- http://www.youtube.com/watch?v=P3OiRFdCo0M
- Working Together Clean Water Clean Beaches
- http://www.youtube.com/watch?v=Phzklkub6o8

Beach Model Videos & Web Site

- Beach Models Predicting Water Quality
- http://www.youtube.com/watch?v=2qJco1NJF5A
- Developing models
- http://www.youtube.com/watch?v=6d3hNk3jG 8

- Virtual Beach 3.0 web site
- http://www2.epa.gov/exposure-assessmentmodels/virtual-beach-vb