



United States Environmental Protection Agency



### UNITED STATES ENVIRONMENTAL PROTECTION AGENCY

REGION 2 290 BROADWAY NEW YORK, NY 10007-1866

APR 1 6 2003

To Community Members & Other Stakeholders:

I appreciate the time so many community members and representatives of interested organizations have taken to meet with EPA and to share your thoughts and concerns regarding the cleanup of the Hudson River PCBs Superfund site. We recognize the benefits that an engaged public brings to this project and it is only through the insights and work of many community members and stakeholders that community involvement is truly meaningful.

EPA is committed to carrying out the cleanup in a safe and protective manner. We are equally committed to public participation at every phase through an open process that encourages affected communities and interested organizations to provide input on the critical issues related to the cleanup. In keeping with that commitment, we have developed a Community Involvement Plan that encourages real dialogue. It was built on the work done by the community during interviews, workshops and dialogue with EPA staff.

EPA has heard your views on how to move forward in a way that is representative of all the communities and interests throughout the Hudson Valley. You have reaffirmed the need for accurate, timely and understandable information about the issues that concern you and the opportunity to provide input on them. It is clear that we all share a common goal – a healthy and beneficial river – and that you want to be involved in the project in a constructive way.

Through the many resources described in this Community Involvement Plan, EPA will enhance your understanding of the project. Just as important, we will ensure that there is adequate time and opportunity for you to provide meaningful input and for us to consider that input.

Again, I thank everyone who has contributed to this effort through interviews, workshops, and information sessions, and in many other ways. I hope you will continue to be involved. I know the Hudson River can one day be as healthy as it is beautiful. Let's work together to make the most of this historic opportunity.

Jane M. Kenny

Regional Administrator



### **Draft Community Involvement Plan**

### April 2003

### Prepared for:

U.S. Environmental Protection Agency Region 2

### Prepared by:



### **Under contract with:**



This Draft Community Involvement Plan serves as a guide for the U.S. Environmental Protection Agency (EPA) in providing opportunities for public information and input regarding implementation of EPA's February 2002 Record of Decision (ROD) for the Hudson River PCBs Superfund Site. It is also designed to assist the communities along the nearly 200-mile length of the Hudson River PCBs Site to become meaningfully involved in and informed about the project.

This Draft Community Involvement Plan is being released to the public by EPA for review and comment. If you are interested in submitting comments or have questions about this draft Community Involvement Plan, please contact:

Leo Rosales Community Involvement Coordinator U.S. EPA - Hudson River Field Office\* 421 Lower Main Street Hudson Falls, NY 12839

Phone: (518) 747-4389/ Toll-Free: (866) 615-6490 Fax: (518) 747-8149

Email: rosales.leo@epa.gov

For more information on the Hudson River PCBs Superfund Site, visit <a href="www.epa.gov/hudson">www.epa.gov/hudson</a> or request information by contacting Community Involvement Coordinators Leo Rosales (see address above) or David Kluesner in our New York City office at (212) 637-3653 or <a href="kluesner.dave@epa.gov">kluesner.dave@epa.gov</a> (see Appendix A).

<sup>\*</sup> The Hudson River Field Office is located in Fort Edward, NY. The mailing address for the Field Office, however, is Hudson Falls, NY 12839.

# able of Contents

Section		Page
	Executive Summary	1
1	Overview	1-1
•	1.1 Working Together	
	1.2 Introduction	
	1.3 Moving Forward	
2	Site Background	2-1
	2.1 Site Description	
	2.2 Site History	2-3
	2.3 Site Cleanup: The Selected Remedy	
3	Community Background	3-1
	3.1 Community Profile	
	3.2 History of Community Involvement	3-7
	3.3 Key Community Concerns	
	3.3.1 Community Concerns about the Process	
	3.3.2 Community Concerns about the Remedy	
	3.3.3 Community Involvement Commitments from the 2002 ROD	
	3.4 EPA's Response to Community Concerns	3-15
4	EPA's Community Involvement Plan	4-1
	4.1 Community Involvement Goals	4-1
	4.2 Community Involvement Tools and Activities	4-1
	4.3 The Plan	
	4.4 Summary of Community Involvement Activities	
	4.5 Updates to the Community Involvement Plan	4-24
5	List of Abbreviations and Acronyms	5-1
6	Glossary	6-1
7	References	

### Table of Contents (cont.)

Appendi	X .	Page
A	EPA Regional Contacts	A-1
В	Federal Elected Officials	B-1
С	State Elected Officials	
D	Federally Recognized Indian Nations/Tribes	D-1
E	Local Elected Officials	E-1
F	Stakeholder Groups	F-1
G	Other Contacts: Federal, State, and PRP	G-1
н	Media Contacts	H-1
I	Meeting Locations	I-1
J	Information Sources	J-1
K	Technical Assistance	K-1

# ist of Tables

Table		Page
2-1	Targeted Dredging	2-3
2-2	Types of Changes to the Selected Remedy	2-8
3-1	Upper Hudson River Demographic Profile	3-2
3-2	Mid-Hudson River Demographic Profile	3-3
3-3	Lower Hudson River Demographic Profile	3-4
4-1	CAG Membership	4-22
4-2	Community Involvement Issues and Tools	4-26
4-3	Summary Table of Community Involvement Activities and Status	4-30

# ist of Figures

Figure		Page
1-1	Site Location Map Hudson River PCBs Superfund Site, New York	1-2
2-1	Site Location and Project Area Map Hudson River PCBs Superfund Site, New York	2-2
2-2	Site History	2-4
4-1	General Community Involvement Activities	4-4
4-2	General Community Involvement Activities	4-5

### **Executive Summary**

The Community Involvement Plan (CIP) is the foundation of the U.S. Environmental Protection Agency's (EPA) Superfund Community Involvement Program for the Hudson River PCBs Superfund Site. The CIP specifies the outreach activities that EPA will use to address community concerns and expectations. It will assist the Community Involvement Coordinators, who serve as liaisons between community members and Hudson River site team members and other agency officials, in finding effective and appropriate ways to inform and engage the public. The CIP is a public document that community members can use to make sure that EPA is responsive to their needs and concerns. EPA is committed to promoting active and meaningful public participation for the Hudson River PCBs Superfund Site.

This Community Involvement Plan is the latest update in a series of plans designed to provide citizens with information about the Hudson River PCBs Superfund Site and to promote public participation. The first Community Involvement Plan for the site was issued in July 1984. Updates followed in May 1989 (update to the 1984 document), December 1989 (Final CIP for In-Place Containment), and August 1992 (Final CIP for Reassessment).

The February 2002 Record of Decision (ROD) called for active remediation of the site. EPA contracted with an independent consultant, Marasco Newton Group, to conduct the community interview process and develop recommendations for a community involvement program. EPA and its project contractor, Ecology and Environment, Inc., used these recommendations in developing this draft Community Involvement Plan.

The CIP is divided into seven sections:

**Section 1** discusses the purpose of the CIP and the framework under which it will function.

**Section 2** presents the history and nature of the contamination and aspects of the selected remedy.

**Section 3** identifies geographic and demographic characteristics of the Hudson River PCBs Superfund Site and discusses the history of community involvement and the general and specific community concerns that were documented by Marasco Newton Group.

**Section 4** is the action plan. It lays out the principles for community involvement and identifies tools that will be used by EPA to promote greater public participation and awareness. These tools are then combined with the concerns and issues identified in Section 3. These include general and specific community concerns as well as community involvement commitments identified in the February 2002 ROD.

**Section 5** contains the List of Acronyms and Abbreviations.

**Section 6** contains the Glossary.

**Section 7** contains the References.

The **Appendices** are designed to serve as a resource guide for both EPA and the community. Specific sections include the EPA and project team contacts, local government contacts, media contacts, and directions on how to obtain additional Superfund and EPA information.

1

### **EPA**

U.S. Environmental Protection Agency

#### CIP

Community Involvement Plan

#### **PCBs**

Polychlorinated biphenyls

### **ROD**

Record of Decision

### **Overview**

### 1.1 Working Together

The U.S. Environmental Protection Agency (EPA) developed this Community Involvement Plan (CIP) to facilitate two-way communication between the communities affected by and interested in the Hudson River PCBs Superfund Site and EPA and to encourage community involvement in site activities. In developing this plan, EPA made an extensive effort to gather public input and drew upon many information sources, including public comments received in the past and numerous and detailed community interviews, meetings, and site files. EPA will use the community involvement activities outlined in this plan to ensure that the public is kept informed throughout the process and is provided with ample opportunities to be involved.

### 1.2 Introduction

### The Site

The Hudson River PCBs Superfund Site encompasses a nearly 200-mile stretch of the Hudson River from Hudson Falls, New York to the Battery in New York City and includes communities in fourteen New York counties and two counties in New Jersey (see Figure 1-1). The site is divided into two major areas: the Upper Hudson River, which runs from Hudson Falls to the Federal Dam at Troy (a distance of approximately 40 miles), and the Lower Hudson River, which runs from the Federal Dam at Troy to the southern tip of Manhattan at the Battery in New York City.

In February 2002, EPA issued a Record of Decision (ROD) that calls for dredging PCB-contaminated sediments in the Upper Hudson River. EPA's selected remedy culminated a twelve-year reassessment of a 1984 decision to take no action at the site. The Agency reviewed and considered more than 70,000 public comments on its December 2000 Proposed Plan for the cleanup. As part of this



Figure 1-1 Site Location Map
Hudson River PCBs Superfund Site, New York

HRFO Hudson River Field Office decision, EPA committed itself to conducting rigorous and meaningful public participation. The post-ROD community involvement program has and will continue to have two major elements: frequent and regular interaction with communities, focused on specific issues of concern, and a notable EPA presence in the upriver community via the Hudson River Field Office (HRFO). The current and future community involvement activities presented in this document are designed to carry out this commitment.

The history of the Hudson River PCBs Superfund Site and EPA's actions are addressed in Section 2.0.

### The Community

EPA recognizes that the vast size of the site and the scope of the cleanup plan make this an unusual Superfund site. Communities along the site vary greatly in their demographics and concerns about how the dredging will affect them. Even within communities, members have been divided on the decision to dredge, although nearly all the affected parties share the common goal of a healthy river that benefits the whole community.



The Hudson River Field Office

Over the years, EPA involved the community and made significant decisions based on public input. For example, the commitment in the February 2002 ROD to move dredged materials by barge or rail to disposal facilities outside the Hudson River valley was made in response to widely expressed community concerns. EPA also agreed to phase the dredging and to develop performance standards, an enhanced community involvement plan, and Community Health and Safety Plans, all in response to community concerns.

Another example of EPA's commitment to significant and successful community involvement is the establishment of the Hudson River Field Office. Staffed by a Director and Community Involvement Coordinator, this office houses field headquarters, provides public information services, and is a center for project data. It was created because EPA recognizes the communities' need for easy access to information about Hudson River PCBs Superfund Site activities and the desire for meaningful interaction with EPA staff and management.

EPA's decision to locate the Hudson River Field Office in Fort Edward also was a direct response to public input.



### 1.3 Moving Forward

### The Plan

This Community Involvement Plan recognizes and addresses the challenges presented by the diversity of the communities involved in the project. Consistent with the goal of successful community involvement, this plan focuses on broad-based opportunities for disseminating project information and opportunities for interaction between the public and EPA staff and management.

Community members will continue to be given significant opportunities for both formal and informal input on a wide range of issues. However, it is important to note that the Comprehensive Environmental Response, Compensation, and Liability Act of 1980 (CERCLA), commonly known as Superfund, and the regulations spelled out in the National Oil and Hazardous Substances Pollution Contingency Plan (NCP) govern EPA's response actions under the Superfund program. The statute and regulations require EPA to retain all decision-making authority and do not allow the Agency to delegate authority to citizens groups or other outside interests.

### CERCLA Comprehe

Comprehensive Environmental Response, Compensation, and Liability Act of 1980, as amended by the Superfund Amendments and Reauthorization Act of 1986.

### **NCP**

National Oil and Hazardous Substances Pollution Contingency Plan



### Resources

The CIP is a blueprint for public involvement in the cleanup of the Hudson River. It is a companion to a number of site reports, plans, decision documents, and other sources of information that are and will be available for review. Because EPA does not yet have the information necessary to identify the precise timing of all activities and points for community involvement, this CIP will remain a living document that will evolve as the project progresses.

Lists of reference documents and helpful sources of information are at the end of this document.

# 2

### Site Background

### 2.1 Site Description

The February 2002 ROD for the Hudson River PCBs Superfund Site divides the site into two major areas (see Figure 2-1):

1. The Upper Hudson River runs from the Fenimore Bridge in Hudson Falls to the Federal Dam at Troy for a distance of slightly more than 43 river miles (RM). This area is predominately rural and agricultural and is interspersed with towns and cities.

The Upper Hudson River is also referred to as the **Project Area** because the ROD calls for the dredging to occur in the Upper Hudson portion of the site. The Project Area is subdivided into three major sections:

- River Section 1 consists of the Thompson Island (TI) Pool, a river section that extends about 6.3 RM from the former Fort Edward Dam to the TI Dam
- River Section 2 extends 5.1 RM from the TI Dam to the Northumberland Dam near Schuylerville.
- **River Section 3** extends 29.5 RM from below the North-umberland Dam to the Federal Dam at Troy.
- 2. The Lower Hudson River runs from the Federal Dam at Troy to the southern tip of Manhattan at the Battery in New York City. Land use ranges from forest and agriculture to intensive residential, commercial, and industrial development. A subset of the Lower Hudson that runs from the Federal Dam at Troy to just south of Poughkeepsie is sometimes referred to as the Mid-Hudson.

RM River Miles

TI

Thompson Island

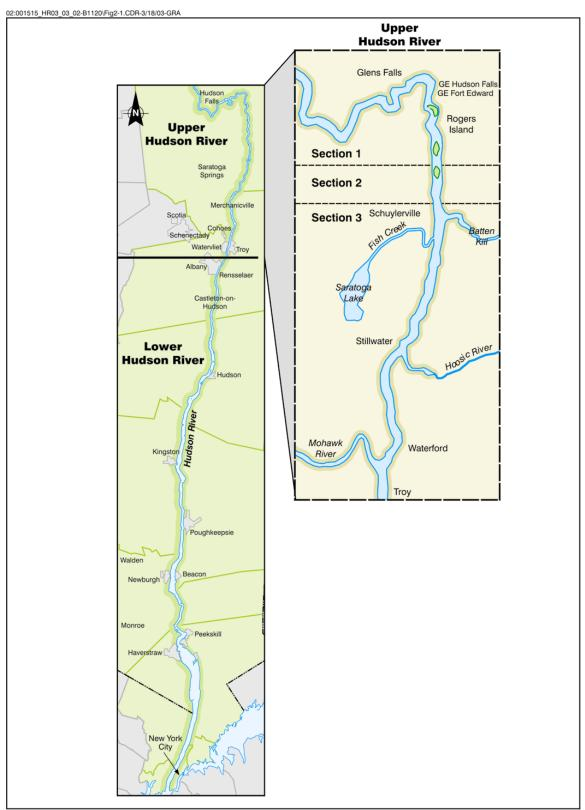


Figure 2-1 Site Location and Project Area Map Hudson River PCBs Superfund Site, New York

#### **GE**

General Electric Company

PCBs are a group of synthetic (manmade) chemicals consisting of 209 individual compounds that have a similar chemical structure. Before commercial uses were prohibited in 1977, PCBs were widely used as a fire preventive and insulator in the manufacture of transformers and capacitors because of their ability to withstand exceptionally high temperatures. In the environment, PCBs generally degrade slowly and tend to accumulate in fatty tissues, causing increased concentrations in higher levels of the food chain.



The Record of Decision can be viewed at the Hudson River Field Office, at the repositories identified in Appendix J, or online at www.epa.gov/hudson

### 2.2 Site History

From approximately 1947 to 1977, the General Electric Company (GE) discharged as much as 1.3 million pounds of polychlorinated biphenyls (PCBs) from its capacitor manufacturing plants at the Hudson Falls and Fort Edward facilities into the Hudson River. A forty-mile stretch of the Upper Hudson is now the subject of the cleanup action described in the February 2002 ROD. The selected cleanup plan is described below in Section 2.3. A summary of actions that occurred before the February 2002 ROD is presented in Figure 2-2.

The primary health risk associated with the site is the accumulation of PCBs in the human body through eating contaminated fish. Since 1976, high levels of PCBs in fish have led New York State to close various recreational and commercial fisheries and to issue advisories restricting the consumption of fish caught in the Hudson River. PCBs are considered probable human carcinogens and are linked to other adverse health effects such as low birth weight, thyroid disease, and learning, memory, and immune system disorders. PCBs in the river sediment also affect fish and wildlife.



### 2.3 Site Cleanup: The Selected Remedy

The February 2002 ROD calls for targeted environmental dredging of approximately 2.65 million cubic yards of PCB-contaminated sediments from a 40-mile stretch of the Upper Hudson (see Table 2-1).

**Table 2-1 Targeted Dredging** 

Upper Hudson River Targeted Area Dredging (Estimated) Amounts						
River Section 1	Approximately 1.56 million cubic yards					
River Section 2	Approximately 0.58 million cubic yards					
River Section 3	Approximately 0.51 million cubic yards					

In the ROD, EPA selected a plan that addresses the risks to people and the environment associated with PCBs in the sediments of the Upper Hudson River. The actions in the Upper Hudson will lower the risks to people, fish, and wildlife in both the Upper and Lower Hudson River.

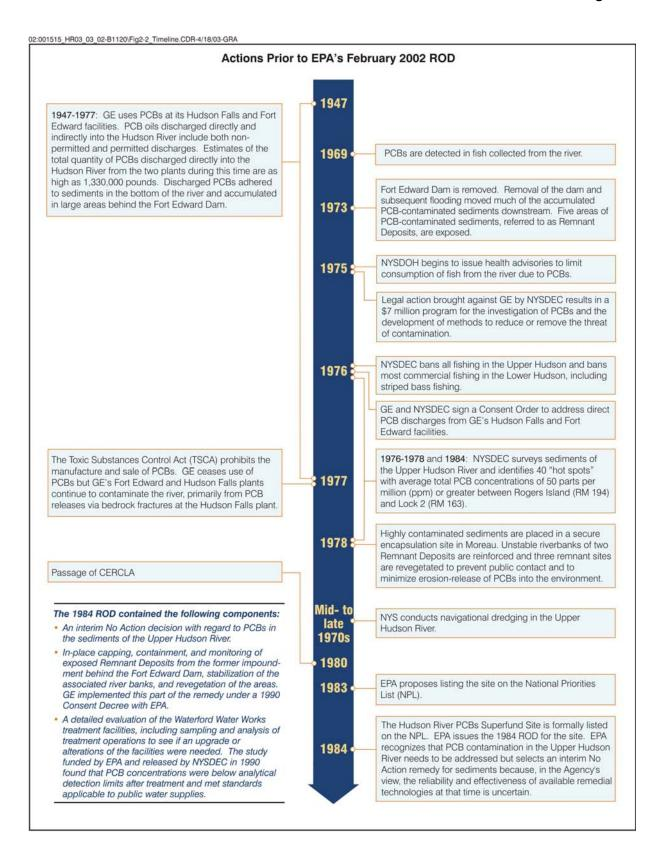


Figure 2-2 Site History

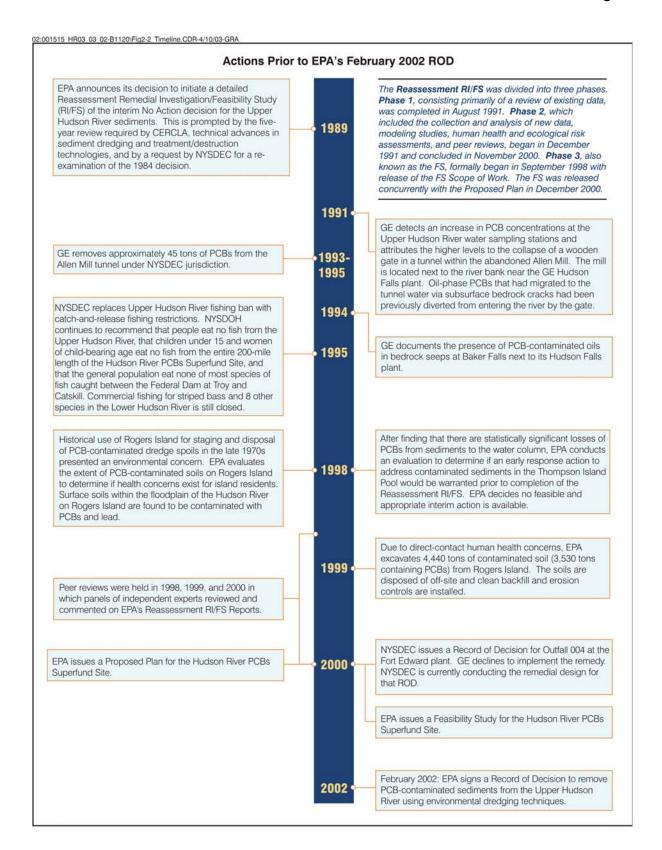


Figure 2-2 (Cont.) Site History

### **Performance Standards**

Engineering and Quality of Life performance standards will be developed to make sure the dredging is done safely and is protective of people's health and the environment. For example, performance standards will be developed for resuspension of PCBs during dredging and for air and noise.

### Independent External Peer Review

A panel of scientists and/or engineers will provide an independent review of the engineering performance standards.

Targeted environmental dredging will be conducted in two phases. Phase 1 will be the first construction season of dredging. Information and experience gained during the first phase will be evaluated, including through the peer review process, to determine if adjustments are needed to operations during the second phase or to the performance standards.

Phase 2 will be the remainder of the dredging operation conducted at full-scale. Operations will continue to be monitored, evaluated against performance standards, and adjusted as necessary. Aspects of both phases will be monitored extensively.

Community involvement opportunities and activities associated with individual elements of the selected remedy are found in Section 4.3.

Other components of the Hudson River cleanup plan include:

- Dredging the navigational channel as necessary to implement the remedy and avoid hindering canal traffic during the project work:
- Developing and applying engineering performance standards;
- Developing and applying quality of life performance standards;
- Independent external peer review of the engineering performance standards for dredging resuspension, PCB residuals, and production rates during dredging and peer review of the report prepared at the end of the first phase of dredging that will evaluate the dredging with respect to the engineering performance standards:
- Using dredging techniques that minimize and control resuspension of sediments during dredging;
- Transporting dredged sediments via barge or pipeline to sediment processing/transfer facilities for dewatering and, as needed, stabilization;
- Transporting by rail and/or barge the dewatered, stabilized sediments to an appropriate licensed off-site landfill(s) outside the Hudson Valley for disposal. If a beneficial use of some portion of the dredged material is arranged, then an appropriate transportation method will be determined;

### 2. Site Background

- Backfilling dredged areas with approximately 1 foot of clean material to isolate residual PCB contamination and to expedite habitat recovery, where appropriate;
- Using rail and/or barge to transport clean backfill materials within the Upper Hudson River area;
- Monitored natural attenuation of PCB contamination that remains in the river after dredging;
- Monitoring fish, water quality, and sediment to determine when cleanup goals have been reached;
- Monitoring the restoration of aquatic vegetation; and
- Implementing or modifying appropriate institutional controls such as fish consumption advisories and fishing restrictions by the responsible authorities until the relevant cleanup goals are met.

The dredging project will be designed and implemented based on the requirements of the ROD. If any changes to the cleanup are proposed, applicable procedures will be followed for documenting changes or amending the decision with full community involvement. Table 2-2 defines the types of changes that could be made to the selected remedy and indicates the actions that must be taken if these changes occur.

The federal Superfund program takes place within a legal, regulatory, and financial framework that defines many of EPA's activities and affects the decision-making process. EPA has lead responsibility for the project and must maintain all decision-making authority. EPA is supported in its decision-making and oversight work by state and federal agencies. Other organizations that will play a significant role in the cleanup of the Hudson River PCBs Superfund Site are the New York State Department of Environmental Conservation (NYSDEC), the New York State Department of Health (NYSDOH), the New York State Canal Corporation (NYSCC), the United States Department of Justice (USDOJ) and the United States Army Corps of Engineers (USACE).

### **Natural Attenuation**

The natural process (i.e., unaided by human intervention) by which a contaminant is reduced in concentration over time through absorption, adsorption, degradation, dilution, and/or transformation.

### **NYSDEC**

New York State Department of Environmental Conservation

#### **NYSDOH**

New York State Department of Health

#### **NYSCC**

New York State Canal Corporation

### **USDOJ**

United States Department of Justice

### **USACE**

United States Army Corps of Engineers

### 2. Site Background

### **PRP**

Potentially Responsible Party

#### **AOC**

Administrative Order on Consent

The USACE will assist EPA in preparing and reviewing design work plans and cleanup plans and in overseeing work. GE, the potentially responsible party (PRP), signed an Administrative Order on Consent (AOC) with EPA in July 2002 to fund and perform sediment sampling as the initial step in the design. GE may perform the remainder of the design and dredging work depending on the outcome of settlement discussions with EPA. If GE agrees to perform the work, the USACE will assist EPA in overseeing the work.

EPA will have direct responsibility for three major components of the project, including the selection of the sediment processing/transfer facility location(s), the development of engineering and quality of life performance standards, and community outreach and involvement. GE may also periodically assist EPA in developing information or displays for community involvement efforts and may assist with public availability sessions and other community involvement activities.

Table 2-2 Types of Changes to the Selected Remedy

-	of Changes to the Selected Remedy	
Type of		
Modification	Definition	Required Action
1. Nonsignificant	<ul> <li>Minor changes</li> <li>Fall within the scope of the ROD</li> <li>Documented in the Site file but are not a cause to reopen the administrative record</li> </ul>	<ul> <li>Public comment period NOT required</li> <li>A fact sheet or written statement may be released to the public</li> </ul>
2. Significant	<ul> <li>Incremental changes</li> <li>Do not fundamentally alter the overall approach set forth in the ROD</li> </ul>	<ul> <li>Must be documented in an Explanation of Significant Difference (ESD) document</li> <li>Public notice with a brief summary of the ESD must be published in a major local newspaper</li> <li>Public comment period NOT required but may be opened by EPA if deemed appropriate</li> <li>A fact sheet may be released</li> </ul>
3. Fundamental	■ Changes that alter the ROD in such a way that the proposed action no longer reflects the scope, performance, methodology, or costs of the selected remedy	<ul> <li>Must issue revised proposed plan and amended ROD</li> <li>All requirements for documentation of the remedy selection in the original ROD apply to the amended ROD</li> <li>Public comment period required</li> <li>A fact sheet may be released and a public session may occur</li> </ul>

3

### **Community Background**

### 3.1 Community Profile

### **River Characteristics**

The Hudson River originates in the Adirondack Mountains at Lake Tear of the Clouds in Essex County, New York. From its headwaters the river flows 300 miles through seven locks and over fifteen dams and three waterfalls before reaching New York Bay.

The Hudson River, the Mohawk River, and the New York Barge Canal system comprise the nation's only navigable passage through the Appalachians and are important transportation links between the Atlantic Ocean and the Great Lakes. The Hudson supports deep-draft traffic from the Battery all the way to the Port of Albany and barge traffic north of Albany through a series of dams and locks to Fort Edward as well as recreational boating.

### **Population and Demographic Characteristics**

The Hudson River PCBs Superfund Site can be divided into three regions: the Upper, Mid-, and Lower Hudson. The sixteen counties within these regions have a total population of 7,322,874 and important demographic and socioeconomic differences. The Upper Hudson River area encompasses Washington, Saratoga, Rensselaer, and Albany counties; the Mid-Hudson River encompasses Columbia, Greene, Dutchess, and Ulster counties; and the Lower Hudson River region includes Orange, Putnam, Westchester, Rockland, Bronx, and New York counties in New York State, and Bergen and Hudson counties in New Jersey.

These geographic distinctions are helpful in understanding how community involvement needs and activities may vary along the site.

Studies show that residents in all three areas fish the river for recreation, as a cultural practice, or for subsistence. Despite state fish

consumption advisories, they continue to eat the fish they catch and bring them home to their families.

### Upper Hudson River Counties



### The Upper Hudson River (Washington, Saratoga, Rensselaer, Albany)

The Upper Hudson River is the area targeted for environmental dredging. As such, it is the focal point for project activities. This area is predominantly rural and agricultural but contains some industrialized, urban areas. Just south is the state capital of Albany where many advocacy organizations and elected officials have their offices.

Communities in the Upper Hudson River area tend to be smaller than those in the Mid- and Lower Hudson. The total population in the four-county area is 712,146. In general, the population base is stable. The area has a higher percentage of residents over the age of 65 than the New York State average.

The Upper Hudson River has a relatively small population of minorities and non-English speakers. However, it should be noted that the majority of those who speak a language other than English at home, speak a language other than Spanish. The area's high school graduation rate is slightly higher than the New York State average, as is the level of college attainment.

With the exception of Saratoga County, the median household income is slightly lower than the New York State average. However, the poverty rate is also slightly lower for all counties. Washington County's job loss rate for the past decade was 12% while Saratoga County increased its job rate by 33% (see Table 3-1).

Table 3-1 Upper Hudson River Demographic Profile

	Washington	Saratoga	Rensselaer	Albany
Population	61,072	204,485	152,582	294,007
Population Change (2000-2001)	0.00%	1.90%	0.00%	-0.02%
Population over 65	14.00%	11.50%	13.60%	14.50%
Minority Population	6.00%	4.90%	9.80%	18.20%
Non-English Speakers (4-county total: 49,723)	3.23%	4.89%	6.66%	9.38%
Spanish	40.28%	26.45%	27.73%	27.22%
Indo-European	48.96%	60.33%	50.53%	49.73%
Asian-Pacific	6.70%	9.25%	16.53%	16.49%
High School Graduates	79.20%	88.20%	84.90%	86.30%
College Graduates	14.30%	30.90%	23.70%	33.30%
Median Household Income	\$37,688	\$49,460	\$42,905	\$42,935
Persons Below Poverty Level	9.40%	5.70%	9.50%	10.60%
Change in Employment (1990-1999)	-11.90%	33.20%	1.80%	5.60%
0 110 0 0 0 0 0 0		0 . 0 . 1 .		

Source: US Department of Commerce Bureau of the Census 2002 - State and County Quick Facts

### Mid-Hudson River Counties



### Mid-Hudson River (Columbia, Greene, Dutchess, Ulster)

The total population for the four-county Mid-Hudson River area is 574,015. In general, the population base is stable or growing. The area also has a higher percentage of residents over the age of 65 than the New York State average.

Like the Upper Hudson River, this area also has a relatively low number of minorities and non-English speakers. Approximately 60% of those who do not speak English at home speak a language other than Spanish. The area's high school graduation rate is generally high, while the level of college degree attainment is generally lower than the New York State average.

With the exception of Dutchess County, the median household income is slightly lower than the New York State average. However, the poverty rate is also lower for all counties. The rate of employment for three of the four counties increased over the last decade. The one exception is Dutchess County, which saw a 12% loss in employment, in part due to cutbacks at IBM (see Table 3-2).

Table 3-2 Mid-Hudson River Demographic Profile

	Columbia	Greene	Dutchess	Ulster
Population	63,193	48,347	284,447	178,028
Population Change (2000-2001)	0.20%	0.30%	1.50%	0.20%
Population over 65	16.40%	15.70%	12.00%	13.30%
Minority Population	9.10%	11.50%	19.70%	14.50%
Non-English Speakers (4-county total: 56,236)	6.32%	7.97%	11.02%	9.57%
Spanish	31.43%	33.23%	40.36%	44.54%
Indo-European	63.59%	60.44%	42.11%	45.89%
Asian-Pacific	2.93%	3.35%	11.57%	6.49%
High School Graduates	81.00%	78.60%	84.00%	81.70%
College Graduates	22.60%	16.40%	27.60%	25.00%
Median Household Income	\$41,915	\$36,493	\$53,086	\$42,551
Persons Below Poverty Level	9.00%	12.20%	7.50%	11.40%
Change in Employment (1990-1999)	6.40%	7.40%	-12.20%	4.60%

Source: US Department of Commerce Bureau of the Census 2002 - State and County Quick Facts

### Lower Hudson River Counties



# Lower Hudson River (Orange, Putnam, Westchester, Rockland, Bronx, New York, Bergen (NJ), Hudson (NJ),)

The Lower Hudson River area is the largest in terms of geography and population. While most of the project activities will occur in the Upper and Mid-Hudson River area, the Superfund site covers almost the entire length of the river.

The total population for the eight-county Lower Hudson River area is 6,036,713. In general, the population base is stable or growing slightly. The average number of residents over the age of 65 is generally on par with the New York and New Jersey averages.

In contrast to the Mid- and Upper Hudson River, more than half of the residents of this area come from a minority community. The total number of people who speak a language other than English at home (about 37%) is higher than the New York and New Jersey state averages of 28% and 25% respectively. Of those, 61% speak Spanish. The area's high school graduation rate is higher than the state averages—the exceptions are Bronx County, New York, and Hudson County, New Jersey, which have lower rates. The same is true with college attainment. Five of the eight counties have high rates of college attainment. The three exceptions are Orange County and Hudson County, New Jersey, and Bronx County, which have lower rates of college attainment.

The median household income is high in six of the eight counties of the Lower Hudson. However, Bronx County's median household income is lower than the New York State average, and New York County's is slightly higher. Bronx, New York, and Hudson counties have a high number of people living below the poverty level. All counties except Westchester and New York experienced significant job growth during the past decade, although none match the national job growth rate of 18.4% (see Table 3-3).

Table 3-3 Lower Hudson River Demographic Profile

			West-		Bergen		Hudson	New
	Putnam	Orange	chester	Rockland	(NJ)	Bronx	(NJ)	York
Population	97,163	348,783	928,888	288,567	886,680	1,337,928	607,554	1,541,150
Population Change (2000-2001)	1.50%	2.20%	0.60%	0.60%	0.30%	0.40%	-0.20%	0.30%
Population over 65	9.60%	10.30%	14.00%	11.80%	15.20%	10.10%	11.40%	12.20%
Minority Population	10.20%	22.40%	35.90%	28.30%	27.70%	85.50%	64.70%	54.20%
Non-English Speakers (8-county total – 1,042,851)	12.11%	16.49%	24.15%	27.49%	30.35%	48.29%	52.77%	39.74%
Spanish	38.95%	50.53%	55.10%	30.53%	29.71%	82.75%	67.04%	59.46%
Indo-European	52.25%	42.13%	37.75%	50.26%	38.40%	10.30%	19.30%	18.91%
Asian-Pacific	5.18%	4.77%	11.67%	13.04%	26.17%	3.02%	9.14%	17.64%
High School Graduates	90.20%	81.80%	83.60%	85.30%	86.60%	62.30%	70.50%	78.70%

Table 3-3 Lower Hudson River Demographic Profile

			West-		Bergen		Hudson	New
	Putnam	Orange	chester	Rockland	(NJ)	Bronx	(NJ)	York
College Graduates	33.90%	22.50%	40.90%	37.50%	38.20%	14.60%	25.30%	49.40%
Median Household Income	\$72,279	\$52,058	\$63,582	\$67,971	\$65,241	\$27,611	\$40,293	\$47,030
Persons Below Poverty Level	4.40%	10.50%	8.80%	9.50%	5.00%	30.70%	15.50%	20.00%
Change in Employment (1990-1999)	9.70%	8.80%	-0.05%	13.60%	3.50%	2.70%	5.10%	-0.07%

Source: US Department of Commerce Bureau of the Census 2002 - State and County Quick Facts

### **Land Use**

Land use along the site is diverse. The Upper Hudson River area is largely agricultural and rural, with urbanized pockets centered around the cities of Albany, Rensselaer, and Troy. The Mid-Hudson River area is more suburbanized, while the Lower Hudson River area is highly urbanized.

### **Industry**

### **Upper Hudson**

The Upper Hudson River area is well suited for agriculture and dairy farming. Livestock and livestock products comprise a very large percentage of the state's agricultural income. The industrial base of the area ranges from basic manufacturing and agriculture to high technology, research, and development-oriented businesses. The area supports petroleum refineries, granaries, and paper mills.

Government has historically been the leading source of jobs in Albany, the state's capital. Recently the service sector has overtaken that role, boosted by the region's growth as a vacation destination showcasing major attractions such as Lake George and Saratoga Springs.

### **Mid-Hudson**

The Mid-Hudson region has a highly diversified economy, with concentrations in electronics and computing, biomedical industries, pharmaceuticals, business services, and distribution. Tourism is also a significant element of the regional economy.

Services, retail trade, and manufacturing compose the region's leading private employers. Known for high technology, the Mid-Hudson region supports a strong concentration of scientists, engineers, physicists, computer scientists, and chemists working at a number of major industrial research laboratories.

Apple-growing operations and wineries are features in several counties, and dairy farms are scattered throughout the region.

### Lower Hudson

New York City dominates the Lower Hudson River economy. The economy of the city is led by the services industry, particularly financial and health services. The city also leads the nation in insurance, accounting, communications, and apparel manufacturing. Virtually every industry is represented in New York City's economy. Foreign travel and tourism has a major impact on New York City's economy and is its single largest export industry.

### **Public Infrastructure**

The entire site has a well-developed transportation system. In areas not served by a public water system, domestic water supplies and water for cattle and other farm animals are obtained almost solely from wells. Several communities along the Hudson River use the river for drinking water, including Waterford, Halfmoon (under construction), Poughkeepsie, Rhinebeck, the Highland Water District, and the Port of Ewen Water District. Additionally, some residents and farmers along the Hudson River's banks use the river for watering lawns and gardens and for irrigating crops.

### **Sports and Recreation**

### **Upper Hudson**

In addition to outdoor recreational activities such as hiking, boating, swimming, camping, skiing, and fishing, racing fans can find the oldest thoroughbred track in the United States, the Saratoga Race Course, in the City of Saratoga Springs. Saratoga is also the summer home of the New York City Ballet and the Philadelphia Orchestra.

All these offerings make the Upper Hudson Valley a haven for tourists who, in addition to other activities, enjoy a variety of county festivals and fairs such as the Washington County Strawberry Festival, the Washington County Fair, numerous Christmas season festivities, and Revolutionary War re-enactments.

### **Mid-Hudson**

The Mid-Hudson River area offers numerous recreational opportunities, including Catskill Park and several large state parks. The Catskill area boasts a number of large year-round resorts. Skiing, hiking, golf, and water sports are popular. The region is also rich

in historic sites, art galleries, and museums and has become a destination for visitors seeking antiques and country inns.

### **Lower Hudson**

The Hudson River forms the western boundary of the island of Manhattan and is a dominant part of the landscape of New York City. Because of its many cultural and entertainment offerings, tourism is a major industry in the New York City area. From the Bronx Zoo to the Statue of Liberty, New York City's shopping, theater, music, sports, arts, special events, buildings, and other landmarks are preeminent.

### Summary

Nearly one-third of New York State residents live within an hour's drive of the Hudson River. The entire Hudson River area benefits from a diverse economic base and the numerous housing, educational, cultural, and recreational opportunities. Rich in history, the region played a major role in the American Revolution, the population migration westward after the Revolution, and the early transportation systems centered around the Erie Canal and several early turnpikes.

The Hudson River is an integral part of the lives and lifestyles of area residents. The river is still a major industrial transport route. Water-based recreational activities such as waterfowl hunting, fur trapping, swimming, boating, and fishing abound, although various bans and advisories on catching and eating fish from the river have affected this sport.

### 3.2 History of Community Involvement

In 1989, when EPA announced its decision to initiate a detailed Reassessment Remedial Investigation/Feasibility Study (RI/FS) of its 1984 interim No Action decision for Upper Hudson River sediments, EPA also initiated public participation activities in accordance with CERCLA and NCP, the statute and regulations that define EPA's responsibilities and actions for Superfund sites.

To provide the maximum opportunity for all interested parties to participate in the project, EPA employed both customary and expanded approaches. First, EPA provided for extensive public participation and kept citizens, government officials, environmental groups, and private interest groups aware of and updated on each step of the Reassessment RI/FS process through personal communications, the distribution of fact sheets and press releases, and numerous public meetings.

RI/FS
Remedial Investigation/
Feasibility Study

**HROC** 

Hudson River PCB Oversight Committee

#### STC

Scientific & Technical Committee

#### **TAG**

Technical Assistance Grant

#### **NPL**

**National Priorities List** 

The Community Interaction Program, entirely unique to the Reassessment RI/FS, began in early 1990 and consisted of a three-tiered committee structure, starting with four community-level liaison groups (Agricultural, Citizen, Environmental, and Governmental). The Steering Committee, the Hudson River PCB Oversight Committee (HROC), and the Scientific & Technical Committee (STC) also were established. The Steering Committee, HROC, and STC included representatives from the following liaison groups: NYSDEC; NYSDOH; EPA (including the site Project Managers, the Community Involvement Coordinator, and the Deputy Director of Region 2's Superfund Division); GE; and researchers and scientists familiar with the site, PCBs, modeling toxicology, and other relevant disciplines. All Reassessment RI/FS reports were sent to these groups for review and were made available to other members of the public interested in the site. Comments received during the meetings and from written submittals were considered in the deliberative process that ultimately led to the Proposed Plan for the site, released by EPA in 2000.

The Superfund process provides for one Technical Assistance Grant (TAG), awarded on a competitive basis, for each Superfund site on the National Priorities List (NPL) of the most contaminated sites. It also provides for funding by EPA for activities that help communities to understand the technical details of a site investigation and cleanup plans and to participate in the decision-making process. A TAG was awarded to the environmental group, Scenic Hudson, Inc. on September 29, 1995 and has been extended through September 30, 2004.



See Section 4.3 for more information on TAGs.

**Information Repository** 

A place where current information, technical reports, and reference documents are maintained. See Appendix J for locations of information repositories.

In addition, EPA established and maintained sixteen information repositories, located in public buildings from Glens Falls to New York City. Many of the site reports are also available on the Internet at EPA's Web site for the site (www.epa.gov/hudson). EPA held more than 75 public meetings during the course of the Reassessment RI/FS and responded to public comments on the Reassessment RI/FS reports. In addition, peer reviews were held in which panels of independent experts reviewed and commented on EPA's Reassessment RI/FS reports. The public was invited to attend the peer review meetings and to provide comments. Responses to peer review comments were also developed. The Administrative Record file, including the Reassessment RI/FS reports, the Responsiveness Summaries, the Feasibility Study, and the Pro-

posed Plan, was made available to the public at the Crandall Public Library in Glens Falls, the Adriance Memorial Library in Poughkeepsie, and the EPA Superfund Records Center in New York City.

### **Proposed Plan**

A plan for a site cleanup that is available to the public for comment. EPA released the Proposed Plan for the Hudson River PCBs Superfund Site for public comment on December 12, 2000. Due to numerous requests by the public, the comment period was extended to April 17, 2001. During the comment period, eleven public meetings were held to provide information on the preferred remedy and to receive comments. Approximately 5,000 people attended the public meetings. Meetings were held in Saratoga Springs (December 2000), Poughkeepsie (December 2000 and January 2001), New York City (January 2001), Albany (February 2001), Hudson Falls (February 2001), Haverstraw (February 2001), Newburgh (April 2001), Troy (April 2001), Queensbury (April 2001), and Saddlebrook, New Jersey (March 2001). EPA received more than 70,000 comments during the public comment period. EPA also held a number of meetings with public officials concerning the Proposed Plan.

In February 2002, when EPA announced its cleanup plan for the Hudson River, the Agency committed itself to conducting rigorous and meaningful public participation in the future. In March 2002, EPA contracted with Marasco Newton Group, an independent consultant experienced in neutral facilitation, to assist the Agency in developing a community involvement program that would help ensure active public participation during the design and implementation of the Hudson River PCBs dredging project.

Marasco Newton Group conducted an independent assessment and developed recommendations in a two-stage process. The first stage, which included community interviews with more than 140 stakeholders, was designed to get a better understanding of community concerns about the PCBs dredging project and to identify important considerations for developing both effective public information materials and a successful community involvement program.

In the second stage, Marasco Newton Group engaged in follow-up dialogue with many stakeholders and conducted two public workshops to identify preferred approaches to community involvement. The result was the development of specific recommendations for EPA's community involvement program and an outline of a draft Community Involvement Plan. Their findings, identified in the *Hudson River PCBs Public Participation Project Stage 1 and* 



The Marasco Newton Group Stage One and Stage Two Reports are available on-line at www.epa.gov/hudson *Stage 2 Reports*, were published and released to the public in 2002. Many of the recommendations made by Marasco Newton have been incorporated in this draft Community Involvement Plan developed by EPA.



### 3.3 Key Community Concerns

The Hudson River PCBs Superfund Site has long been the center of controversy, largely centered on the proposal and ultimate decision to dredge the Upper Hudson River. Over the years, the proposed dredging project has been met with both strong support and strong opposition. Stakeholder interests in the Hudson River PCBs Superfund Site comprise a broad range of individuals and groups, including:

### Community

An interacting population of various types of individuals (or species) in a common location; a neighborhood or specific area where people live.

- Activist groups;
- Elected officials;
- Government agencies;
- Business, labor, and agriculture groups;
- Industry groups; and
- Residents and landowners

Some community members believe that the dredging project will not achieve the goal of cleaning the river. They assert that the river's health is continuing to improve without dredging – that the river is cleaning itself – and that the risks associated with dredging do not outweigh the potential benefits. Others feel that dredging is the key to the long-term health of the river and to reducing risks to those who use its resources.

Geography has also influenced attitudes about the project. Down-river communities have tended to be more supportive of the project, citing long-term environmental benefits as a primary reason. Upriver communities have expressed reservations about the project. Since the dredging will have a more direct impact on upriver communities, upriver residents view the possible effects of the project from a different perspective.

General concerns expressed by stakeholders center on the need for an open and meaningful process of community involvement. Issues include a need to provide input on a variety of issues in multiple ways, a desire for basic information, and the belief that out-

reach should be expanded to a broader range of stakeholders while still retaining an upriver focus. Specific project concerns include questions about the effects of project activities on community health, agriculture, river health, the environment, river congestion, boating, traffic, the local economy, tourism, recreation, archaeology, fishing, and jobs.

Despite past positions regarding dredging, most stakeholders are ready to get involved in the project in a constructive way if opportunities for rigorous and meaningful public participation are provided.

General and specific community concerns were developed from community interviews and workshops conducted by Marasco Newton Group.

### 3.3.1 Community Concerns about the Process

The following is a summary of general concerns expressed by community members during the development of this community involvement plan.

The community wants a clear explanation of its role and responsibilities in EPA's decision-making process.

Clear guidelines on the aspects of the project in which community members have influence must be provided.

### The community wants a process that is transparent.

Transparency means that the public can easily obtain information about EPA's decision-making on the project and that all aspects of decision-making are understandable to stakeholders. Providing adequate information alleviates perceptions that aspects of the project are being concealed.

### The community wants a process that is meaningful.

EPA's involvement must focus attention on tasks and issues in which public input will have a tangible influence on future decisions. EPA must follow through on commitments made.

# Community involvement must be adequately supported, especially with key information.

Participants need to be informed in a timely manner about issues, meetings, and upcoming decisions so they can prepare for participation. Participants also need sufficient technical information (written in plain language) that is provided early enough to be assimilated and used in the community involvement process. In ad-

General community concerns relate to the process of community involvement for the Hudson River PCBs Superfund Site.

dition, time must be allowed for public input to be considered before final decisions are made.

### The community involvement process must be responsive to the needs of stakeholders.

Members of the public want assurance that EPA values their input. The process must include feedback to stakeholders about how their input was considered and how it influenced the decisions that EPA made.

### The community wants a process that is flexible.

The process should include a wide variety of approaches and strategies for involvement. EPA should evaluate its participation efforts throughout the project, revising its approaches as needed.

### Community involvement must be inclusive.

The process must involve a broad and representative range of interests. Broad participation increases the legitimacy of decisions that are made.

Remedy-specific community concerns relate to the dredging of the Upper Hudson River.

### 3.3.2 Community Concerns about the Remedy

Community members have expressed concerns about the shortand long-term impacts of the remedy. The primary concerns focus on a range of potential impacts:

### **Human Health**

Possible resuspension and residuals of PCB-contaminated sediments that may affect human health.

### **Quality of Life**

Dredging operations and facility lighting, noise, odor, and traffic.

### **Economic Impacts**

Potential traffic-related issues, negative public perceptions, and local jobs/hiring concerns.

### **Agricultural Operations**

Irrigation, disturbances to animals, potential loss of farmland due to the siting of sediment processing/transfer facilities, and the potential for a negative image of agricultural products to be created among consumers.

### Fish and Other Wildlife

Resuspension of contaminants, the loss of fish and wildlife habitat, and the long-term impacts of the remedy on the health of fish in the river.

### **Cultural and Archaeological Resources**

Historic artifacts and archaeological sites, the recovery and display of artifacts recovered, and the fear that historical and archeological issues would be used to delay or stop the dredging.

### **River Navigation**

River congestion and delays and fear that resuspended sediments could make navigational dredging more difficult and expensive.

### 3.3.3 Community Involvement Commitments from the 2002 ROD

In the February 2002 ROD, EPA committed itself to involving the public in activities relating to the implementation of the dredging project. There are many aspects of the design and implementation of the project that are of interest to the public, especially those activities and decisions that have potential impacts on local communities. During project design, EPA will focus efforts on getting public input and providing information on those decisions and activities that have the greatest potential impact on the community and on the big-picture issues that are most important to the public. The project design includes:

**Dredging Project Design** The design includes a two-year sediment sampling program that was initiated in October 2002 to confirm the precise areas of the Upper Hudson River between Fort Edward and the Troy Dam that require dredging. Other design tasks include determining dredging sequencing and timing; identifying the location of dredging operations; identifying the location of the Phase 1 and Phase 2 dredging areas; developing dredging cut lines; identifying backfill sources; evaluating beneficial uses for dredged sediment; and evaluating and selecting dredge technology.

### **Quality of Life Performance Standards**

Ouality of Life performance standards are intended to minimize the impacts of the dredging, dewatering, and support operations on people, businesses, recreation, agriculture, and community activities in the Upper Hudson River project area. Potential impacts include noise, air quality exceedances, light, river traffic, and odor. The ROD includes preliminary performance standards for air and noise emissions and requires the development of additional quality of life standards by EPA during design, with input from the public and in consultation with the state and the federal Natural Resource Trustees.

Over the years EPA involved the community and made significant decisions based on public input. See Section 1.2.

### **Engineering Performance Standards**

Engineering performance standards will be developed to make sure the dredging is done safely and is protective of people's health and the environment. Standards will be developed for resuspension during dredging, PCB residuals, and production rates. A peer review panel of scientists and/or engineers will be assembled to provide an independent review of the engineering performance standards before Phase 1 dredging. A second peer review will be held between Phase 1 and Phase 2 dredging.

### **Sediment Processing/Transfer Facilities**

Sediment processing/transfer facilities will be used to prepare PCB-contaminated materials for off-site disposal. The remedy calls for one or more facilities in the project area. During project design, the public will be notified of potential facility locations that satisfy the necessary criteria. EPA will then select the locations of these facilities after considering public input on the proposed facility locations.

### Habitat Replacement/Dredged Areas Backfilling

Following dredging of PCB-contaminated sediments, backfill materials (clean sand, gravel, and fine materials) will be placed, where appropriate, over the dredged areas. A habitat replacement program will be developed during design.

### **Community Health and Safety Plans**

Community Health and Safety Plans (CHASPs) have been developed and additional plans will be developed during project design and before construction of facilities and dredging. A sediment sampling CHASP was developed and submitted for public input in the fall of 2002. A revised CHASP has been developed that covers the remainder of the project design field work. Later in the dredging project design, but before dredging, a Remedial Action CHASP will be developed. This will cover the activities during dredging. The purposes of the CHASPs are to ensure that the work associated with the sampling, construction, and dredging operations is performed in a manner that is safe for the public and the environment and, in the event of an accident, provides a prompt and effective response.

CHASPs
Community Health and
Safety Plans

#### 3. Community Background

#### **NHPA**

National Historic Preservation Act

#### **SHPO**

State Historic Preservation Office

#### **THPO**

Tribal Historic Preservation Office

#### **Cultural and Archaeological Resources**

Historic properties, such as historical artifacts buried in river sediments, may be affected by the dredging project. EPA is required to comply with substantive requirements in Section 106 of the National Historic Preservation Act (NHPA). The NHPA process is carried out in consultation with the State Historic Preservation Office (SHPO)/Tribal Historic Preservation Office (THPO) and calls for significant community involvement.

In compliance with Section 106 of the NHPA, EPA prepared a Phase 1A Cultural Resources Assessment. EPA's Assessment is included as an appendix to the Responsiveness Summary. EPA identified a number of cultural resources, located within 2,000 feet of the banks of the Hudson River, that are either listed or eligible for listing on the National Register of Historic Places. The sediment sampling work, as well as consultation with the public, will provide additional opportunities to collect information to evaluate whether additional cultural and archeological resources are present within the Upper Hudson.

#### 3.4 EPA's Response to Community Concerns

Since the 2002 ROD was signed, EPA has been proactive in improving relationships with the community, in conducting community outreach, and in involving the community in decision-making. EPA has already:

- Established a field office in Ft. Edward, in the heart of the upriver community.
- Activated the EPA-Hudson listserv, an electronic news distribution service that has more than 400 subscribers. The EPA-Hudson listserv has been used to email news updates on Hudson River project activities;
- **Distributed numerous project progress** reports via Internet, listsery, fax, and postal service mailings; and
- Attended county and town board meetings, committee and task force meetings, and made presentations when asked.

4

# **EPA's Community Involvement Plan**

#### 4.1 Community Involvement Goals

EPA is committed to involving the public in the cleanup of the Hudson River in a substantial and significant manner and has established the following goals for the overall community involvement program. EPA will:

- Provide the public with accurate, timely, and understandable information and/or access to the information needed to understand the project as it moves forward;
- Provide the public with the opportunity to give **informed and meaningful input**;
- Ensure **adequate time and opportunity** for the public to provide input and for that input to be considered;
- Respect and give full consideration to community input; and
- Assist the public in understanding the project decisionmaking process during project design and cleanup and the community's role in that process.

Community involvement goals and needs must be considered and balanced with the project's technical and scientific requirements. EPA will focus its community involvement efforts on getting public input on the issues that are most important to community members and organizations.

## 4.2 Community Involvement Tools and Activities

EPA has identified and developed a wide variety of community involvement tools and activities that will be used to implement this program. The objectives of these tools and activities generally fall

into one or more of four categories (illustrated in Figures 4-1 and 4-2):

- **Input** How EPA receives information from the public.
- **Output** How EPA shares information with the public.
- Outreach How EPA promotes education and awareness about the project.
- **Involvement** How EPA encourages public participation in the project.

Some tools and activities cross many categories. These include the Hudson River Field Office, Public Availability Sessions, Public Forums, and Public Meetings.

#### **Hudson River Field Office (HRFO)**



**Description**: The cleanup of the Hudson River falls under the jurisdiction of EPA's Region 2 office, located in New York City. However, recognizing the strong upriver interest in the project, EPA established a field office in the heart of the upriver community to carry out many of the elements of the community involvement plan. Staffed by a Director and a Community Involvement Coordinator and maintained by Ecology and Environment, Inc., the office serves as a central point to receive information on the project, ask questions of EPA officials, and meet to discuss current and future project activities. Visitors to the field office can review many project-related documents on a designated computer or on hard copy. Because of the size of the site, a Community Involvement Coordinator assigned to the project is also located in EPA's New York City office.

Goal: The HRFO will carry out many of the elements of the Community Involvement Plan.

**Method**: The HRFO is open to the public Monday through Friday from 8 a.m. to 4:30 p.m. and evenings by appointment. The office is closed on weekends and federal holidays. Specially scheduled meetings and open houses will be held outside regular office hours from time to time.



#### **Public Availability Sessions**



**Description**: Public availability sessions are effective, informal sessions open to the general public. They feature posters, displays, and interaction between EPA staff and the public. These sessions present detailed information in understandable terms, allow individuals to inquire about issues that most concern them, and afford each citizen a chance to speak freely to EPA personnel and contractors on a one-to-one basis. Public availability sessions do not require the use of court reporters and transcripts, although meeting summaries may be issued through newsletters and progress reports.

Goal: The goal of these sessions is to educate the public on important project issues and to enable community members to ask questions in a comfortable and informal setting. Public availability sessions also provide EPA feedback from the community and can uncover issues not fully understood by the community.

**Method**: The sessions will be conducted as needed and will be held at convenient times and places.

#### **Public Forums**

**Description**: Public forums are semi-formal public sessions that are characterized by a presentation, a question-and-answer session, and a less formal poster/display session. This format allows members of the public to participate in both large and small group settings. Public forums do not require the use of court reporters and transcripts, although meeting summaries may be issued through newsletters and progress reports.

Goal: Public forums are opportunities to update the community on site developments and address community questions, concerns, ideas, and comments.

**Method**: The sessions will be conducted as needed and will be held at convenient times and places.

#### **Public Meetings**

**Description**: Public meetings are structured, formal meetings open to the general public, featuring a presentation and interaction with the public. Formal public meetings may involve the use of a court reporter and the issuance of transcripts. **Formal public meetings are required only** 



02:001515\_HR03\_03\_02-B1120\Comm\_Inv\_Act.cdr-4/10/03-GRA

#### How EPA receives information from the public





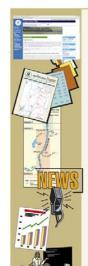


- · "Ask EPA" Program
- E-mail
- Hudson River Field Office (HRFO)
- Mailing List Expansion
- Public Availability Sessions
- Public Comment Period
- Public Input
- Public Forums
- Public Meetings
- Stakeholder Group Meetings
- Surveys

## How EPA shares information with the public







- · EPA's Web Site
- Fact Sheets
- Hudson River Field Office (HRFO)
- Infield Notification
- · Information Repositories
- Listserv
- Maps / Visual Aids, Displays, and Events Outreach Materials
- Media Distribution / Media Events
- · Progress Reports / Newsletters
- · Public Availability Sessions
- Public Forums
- Public Meetings
- Project Roadmap
- Public Notices
- Public Service Announcements
- Reports / Document Summaries / Work Plans

Figure 4-1 General Community Involvement Activities



02:001515\_HR03\_03\_02-B1120Comm\_Inv\_Act.cdr-4/10/03-GRA

## How EPA promotes education and awareness about the project







Activities

Toll-free HotlineVideo Productions

Workshops / Seminars

School / Education Outreach

## How EPA encourages public participation in the project







- Coordination with Local Government and Agencies
- Technical Assistance Grant (TAG)
- Technical Outreach Services for Communities (TOSC)
- · Community Advisory Group

Figure 4-2 General Community Involvement Activities

for the Proposed Plan and ROD amendments. A "public briefing" is required upon completion of the remedial design. For the Hudson River PCBs Superfund Site, EPA will go far beyond the minimum requirements by holding public meetings on key project decisions or issues such as the proposed locations of sediment processing/transfer facilities and engineering performance standards.

Goal: Public meetings are opportunities to update the community on site developments and address community questions, concerns, ideas, and comments.

**Method**: EPA will schedule, prepare for, and attend all announced meetings. Whenever possible, public notice will be given at least two weeks before scheduled public meetings.



#### **Input Tools and Activities**

#### "Ask EPA" Program

**Description**: The "Ask EPA" program is a way for individuals to submit questions to EPA and for EPA to identify and answer commonly asked questions. This is not a formal comment/response format. It is an alternative tool for two-way communication.

Goal: The goals of this program focus on obtaining input from the community and on EPA sharing information with the community. The program gives EPA another method for receiving input from the public and is a useful, direct source of information for the community.

**Method**: EPA will expand on existing methods of answering frequently asked questions (FAQs) by developing an easy-to-use format to collect questions. An example of a possible format would be tear-off forms soliciting questions. EPA will respond by periodically releasing "FAQ Fact Sheets" and/or posting answers to FAQs on EPA's Hudson River Web site.

#### FAQs Frequently asked questions

#### **Email**

**Description**: Electronic mail can be used to contact EPA representatives for information or to ask questions about this site.

Goal: These provide another method to help citizens provide input or request information.

**Method**: Email the Hudson River Field Office at **HRFO@capital.net** or EPA's Community Involvement Coordinators for the site at **rosales.leo@epa.gov** or **kluesner.dave@epa.gov**.



For full EPA contact information see Appendix A.

#### **Mailing List Expansion**

**Description**: EPA has an extensive mailing list of individuals and organizations. Utilizing several methods, EPA will solicit additional mailing addresses from community members interested in receiving information about the project through the mail.

Goal: Mailings effectively communicate project information to a wide and diverse audience and provide information to community members who do not purchase newspapers, use computers, or have access to the Internet.

**Method**: Methods for increasing the mailing list include direct solicitation via a community poster or postcard mailing ("Ask EPA"), coordination with elected officials using constituent mailing lists, sign-up sheets at public meetings and availability sessions, and by contacting community-based organizations to invite their members to sign up. The HRFO will maintain the mailing list to ensure accuracy. Community members on the mailing list should notify the HRFO of any changes to their mailing address.

#### **Public Comment Period**

**Description**: This is a formal opportunity for community members to review and contribute comments on various EPA documents or actions. Comment periods are legally required for, among other things, Proposed Plans, Consent Decrees, and the addition or deletion of a site to the NPL. For the Hudson River PCBs Superfund Site, EPA is going well beyond these minimum requirements by holding comment periods on key design issues.

Goal: Comment periods provide citizens with the opportunity for meaningful input in the process and provide EPA with valuable information for use in making decisions.

**Method**: EPA will announce each comment period with public ads in local newspapers, listserv notification, and EPA fact sheets to ensure the public understands what is being presented, when com-

The Hudson River PCBs Superfund Site public mailing list is expressly intended for distributing project-related information. The mailing list is NOT public information and is NOT available for public viewing. While EPA may identify recipients to other agencies (e.g., NYSDEC) for project information distribution, EPA will NOT release this list to outside parties.

EPA is not required nor does it intend to prepare responsiveness summaries for each comment submitted during design. However, EPA will summarize how comments were used or considered in the decision-making process.

ments will be accepted, how long the comment period will be open, and how to submit comments.



#### **Public Input**

**Description**: Letters and informal discussions with EPA staff are among the ways the public and EPA can communicate about the project. EPA wants to understand the public's concerns so they can be addressed.

Goal: Verbal comments and letters allow continued opportunity for the public to give input and, consequently, allow EPA to recognize trends in issues of public concern and identify areas that require more information or clarification.

**Method**: Informal comments can be offered at any time, such as during availability sessions, visits to the Hudson River Field Office, open houses, community visits, and workshops. Written comments may be submitted by mail or via email.



#### **Stakeholder Group Meetings**

**Description**: EPA will coordinate with and, upon request, attend meetings of local groups and citizens as well as governmental boards.

Goal: Such meetings ensure that members of these organizations receive the information that they need and that EPA understands their concerns.

**Method**: EPA will regularly coordinate with and, upon request, attend meetings of local groups that have identified the Hudson River PCBs dredging project as a focus of their organization. To conserve limited time and resources, priority will be given to groups focused specifically on the PCB dredging project (e.g., issue-specific advocacy groups or dredging task forces) and will be based on EPA availability.

## **EPA Superfund Ombudsman**

EPA Region 2 has designated an ombudsman as a point-of-contact for community concerns and questions about the federal Superfund program in New York, New Jersey, Puerto Rico, and the U.S. Virgin Islands. To support this effort, the EPA has established a 24-hour, toll-free number that the public can call to request information. express their concerns, or register complaints about Superfund. The ombudsman for EPA's Region 2 office is: George H. Zachos, U.S. EPA, Region 2, 2890 Woodbridge Avenue MS-211, Edison, New Jersey 08837, (732) 321-6621, Toll-free (888) 283-7626.

#### Surveys

**Description**: EPA will consider conducting print or telephone surveys to solicit feedback.

Goal: Surveys allow EPA to continue to identify and update community concerns and issues along the entire site.

**Method**: Random surveys may be used as necessary, particularly in communities that have questions and concerns about the project but that have not necessarily had much access to other community involvement activities.

#### **Output Tools and Activities**

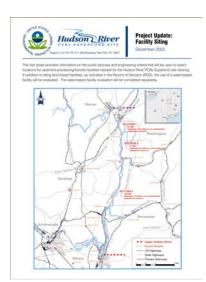
#### **EPA's Web Site**



**Description:** Internet access to major technical reports, progress reports, and updates on the Hudson River PCBs Superfund Site is available on EPA's Hudson River Web site: <a href="www.epa.gov/hudson">www.epa.gov/hudson</a>. EPA is exploring the use of its Hudson River Web site to accept public comment on key project decisions or documents, such as draft engineering performance standards, that are submitted for formal public review and comment. Many other sources of information are available through the EPA homepage at <a href="www.epa.gov">www.epa.gov</a> and through links to the Web site.

Goal: EPA's Web site provides key resources for accessing both general and specific information about the site and Superfund.

**Method:** EPA will post updates, quarterly reports, and major technical reports, generally within two business days of their release. Notice of all public meetings and availability sessions and announcements related to the project will be posted. The Web site will be updated and enhanced regularly so that users can easily search for information. EPA will provide links to important project-related information posted on other sites.



#### **Fact Sheets**

**Description**: Fact sheets, sometimes called site or project updates, are brief documents written in plain language, often containing user-friendly graphics, to help residents understand highly technical reports, concepts, and information.

Goal: Fact sheets provide site-related information in an easy-tounderstand format.

**Method**: Fact sheets will be produced throughout the project design and cleanup process to promote understanding of the individual elements of the remedy.

#### Infield Notification

**Description**: This type of information consists of advisories, restrictions, and explanatory signs posted to clearly mark project work areas and river-access restrictions.

Goal: Advisories, restrictions, and explanatory signs are intended to keep the public informed and maintain safety.

**Method**: All advisories, explanatory signs, and restrictions on river access or to project work areas will be clearly posted, including on locks and river buoys.

#### **Information Repositories**

**Description**: Information repositories are local public buildings such as libraries, universities, or government offices where siterelated and supporting documents are available for review. There will be a total of six information repositories for the Hudson River PCBs Superfund Site: Glens Falls, Saratoga Springs, Fort Edward, Albany, Poughkeepsie, and New York City. All repositories have printed copies of major documents. Information repositories, as well as most public libraries throughout the site, have public-use computers that provide access to additional information. Three repositories will house the full Administrative Record.

Goal: Information repositories provide accessible public locations where residents can read and copy official documents and other pertinent information about the site, EPA activities, and the Superfund process.

**Method**: EPA will maintain six information repositories from Glens Falls to New York City and will continue to add documents as they become available.

See Appendix J for a descriptive listing of all information repositories.

#### **Administrative Record**

The body of documents that "forms the basis" for the selection of a particular response at a site. For example, the Administrative Record for remedy selection includes all documents that were "considered or relied upon" to select the remedy through the record of decision. An AR must be available at or near every site to permit interested individuals to review the documents and to allow meaningful public participation in the remedy selection process.

#### Listserv

**Description**: The EPA-Hudson listserv is a free, subscription-based electronic news distribution system used by EPA to distribute updates, notifications, and progress reports via email and is the fastest way to get the latest information. The listserv cannot be used to transmit graphics and photos. All information conveyed via the listserv will be text-only. EPA will make graphics-rich documents available on the Agency's Hudson River Web site in .pdf format.

Goal: The goal of using listserv is to disseminate information as quickly and effectively as possible to large numbers of interested parties.

**Method**: Current recipients of mailed or faxed notifications are encouraged to switch to listserv distribution for earliest notification. However, since many citizens and elected officials do not have access to or do not use the Internet, EPA will continue to send hard copies to those who do not subscribe to listserv.



#### Maps, Visual Aids

**Description**: Maps and visual aids help people understand the geography of the site and the locations of activities and resources.

Goal: The objective of using visual aids is to communicate complex issues effectively.

**Method**: EPA will regularly use maps, photographs, and other visual aids in documents and fact sheets, at public sessions, the Hudson River Field Office, and on the Web site.

#### Media Distribution/Media Events

**Description**: EPA will provide updates and information to key local newspapers and radio and television stations and encourage them to further distribute this information on a regular basis.

Goal: News releases and other types of information distribution to the media help EPA to reach a large audience quickly and to reinforce and distribute information further.





U.S. Environmental Protection Agency Design & Cleanup Quarterly Progress Report No. 4 October 1 - December 31, 2002

#### Highlights

Sediment Sampling Program Completed for the Season Sediment Processing/Transfer Facility Siting Process Initiated Performance Standards Development Initiated Negotiations on Remedial Design Settlement Proceeding

Sediment Sampling Program Completed for the Season

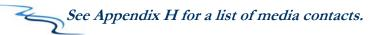
Field cress working for the General Electric Company (GE) started the process of colflexing approximately 30000 sediment samples from the Upper Hudson in early Oxbote. The two-yes sediment sampling prougram will provide information needed to design the cleanup plan for the Hudson River PCBs Superfland site. Data from the sediment sampling program is necessary to determine the precise areas of the Upper Hudson between Fort Edward and the Troy Dam that



between October 3 and Soveember 1, more than 1, 500 locations. This represent approximately 5,000 locations. This represent approximately 500 locations. This represent approximately 500 locations. This represent approximately 500 locations are supported to the second of the second locations. On October 31, core collections was suspended for the season due to safety concerns associated with cold weather conditions associated with cold weather conditions. Poly, the U.S. Army, Corps of Engineers (USACE and its contractors, and the New York State poparament of Environmental Conservation (NYS Conservatio

January 31, 2003; U.S. EPA - Region

**Method**: EPA representatives will provide information and be accessible to the news media. Media briefings before public sessions may be used by EPA to summarize the purpose and main points of the event and to enhance accuracy of media coverage.



#### **Progress Reports / Newsletters**

**Description**: Progress reports are updates that are semi-technical in nature that provide factual information about the project. They also summarize the progress of activities since the last report, describe upcoming events, and explain how to find more detailed information on described activities. Newsletters are less technical, more community-oriented publications that include articles, columns, perspectives, and photos.

**Goal**: Progress reports and newsletters **keep the public informed** and up-to-date.

**Method**: Progress reports and newsletters will be distributed via the HRFO and listserv and posted on the Hudson River Web site: <a href="https://www.epa.gov/hudson">www.epa.gov/hudson</a>. Progress reports will be published and distributed at least every quarter but may be issued more often to meet community information needs. Newsletters will be published semi-annually or annually.

#### **Project Roadmap**

**Description**: EPA will map the project schedule in a way that identifies and describes the interrelationship of major project elements, their timing and sequence, and the opportunities for public input. A version will be developed that identifies the overall process activities and key opportunities for community involvement and describes how project decisions will be made.

Goal: Project roadmaps help the public see the big picture.

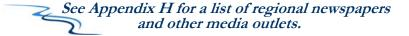
**Method**: A timeline using graphics to identify elements and their relationships that can be displayed at the HRFO will be developed and printed. The project roadmap may also be taken to meetings and events.

#### **Public Notices**

**Description**: Public notices can be advertisements published in local newspapers or mailings that announce public comment periods for EPA decisions, public meetings, and major project milestones.

Goal: The goal of public notices is to communicate an important announcement to as many people as possible in the community.

**Method**: EPA will use public notices to announce public comment periods and public meetings. In certain cases, EPA may find it necessary to supplement published notices with radio announcements.



#### **Public Service Announcements**

**Description:** EPA may use radio public service announcements to announce project information, meeting notices, and other relevant announcements.

Goal: Radio is an effective means of distributing project information to a broad audience. Information can also be distributed to stations that service non-English speaking communities.

**Method**: EPA will research methods for producing public service announcements and compile a listing of targeted radio stations.



Examples of Reports, Concept Documents, and Workplans:

## Reports Project design reports

Concept Document
Facility Siting Concept
Document, December
2002

#### **Work Plans**

Sediment Sampling Field Sampling Plan, September 2002

#### Reports/Concept Documents/Work Plans

**Description**: These reports detail the investigations, studies, findings, and decisions about the site and have been made available at the repositories and, in most cases, on EPA's Hudson River Web site for public access.

Goal: To allow the public access to detailed information on the process and decision-making.

**Method**: EPA will continue to make these documents public. However, the complexities of these reports can make them difficult to understand for those without technical or scientific expertise. EPA recognizes that these reports need to be supported with other

community involvement activities to give the public a clear understanding of the material presented in these documents. Therefore, EPA will prepare a summary of major reports to accompany their release of reports to the public.

#### **Outreach Tools and Activities**

#### **Community Events**

**Description**: EPA will attend community events such as fairs and festivals to distribute information and provide answers to questions.

**Goal**: Community events provide EPA with the opportunity **to build and maintain good relationships with residents**. Community events also allow EPA to understand and appreciate the daily lives of community members and the events and activities that are important and enjoyed by them.

**Method**: EPA will supply and staff an information booth at appropriate events.

#### **Community Poster**

**Description:** EPA will consider developing a poster that can be easily distributed and posted throughout the entire site. The poster will tell the public about the project and how citizens can receive more information.

Goal: Posters increase understanding and awareness of the project in an easy to access and understandable format.

**Method:** EPA may create and produce the poster.

#### **Environmental Justice Activities**

**Description**: Environmental Justice activities encourage participation from communities that may not have direct access to project information due to language and cultural barriers. This is especially important because members of low-income and non-English speaking communities along the site continue to catch and consume fish from the Hudson River.

Goal: The primary goal is to increase awareness and information about the project, especially in communities that may not know

how to access information or that may not have many opportunities or methods to do so.

**Method**: Using the Community Profile (Section 3.1), EPA will analyze current activities directed towards identified communities and develop activities to increase awareness. Examples of activities include printing notices in languages other than English in targeted areas and seeking assistance from agencies that work with immigrant, low-income, and non-English speaking communities in distributing materials that describe the project and explain the New York State Department of Health fish consumption advisories.



#### **Project Site Visits/Tours**

**Description**: Small groups will be given guided tours to view site activities when such tours are feasible, appropriate, and safe.

Goal: Site visits give the public a better understanding of the project work.

**Method**: EPA staff will lead tours of the sites and explain what is occurring. Field demonstrations will be based on interest and safety considerations.

#### Public Television/Public Access Television Shows

**Description**: EPA will consider using community-oriented public access and public television shows to disseminate project information.

Goal: The goal of using television shows is similar to the use of other media: to increase awareness and understanding of the project and project issues.

**Method**: EPA will contact show producers about featuring the Hudson River cleanup project.

#### **School/Education Outreach Activities**

**Description**: EPA will provide project information to interested schools and will assist them in developing educational projects related to the Hudson River PCBs Superfund Site.

Goal: Educational activities help expand awareness and understanding of the project and strengthen ties to the community.

Method: Educators and students can visit or call the HRFO for information, arrange a field trip to the HRFO for a presentation, request a visit to their school from an EPA representative, or visit any of these pages on the EPA Web site: <a href="www.epa.gov/hudson">www.epa.gov/hudson</a>, <a href="www.epa.gov/hudson">www.epa.gov/kids</a>, <a href="www.epa.gov/students">www.epa.gov/kids</a>, <a href="www.epa.gov/students">www.epa.gov/students</a>, or <a href="www.epa.gov/teachers">www.epa.gov/teachers</a>.

#### **Toll-free Hotline**



1-866-615-6490

**Description**: EPA has established toll-free service at the Hudson River Field Office to improve access to project information.

Goal: The Hudson River Field Office is located at the northern end of the 200-mile site, in the heart of the upriver community. However, interest in the project runs the length of the site. Extending toll-free access to community members along the entire site will improve the flow of information between EPA and the community.

**Method**: EPA will broadcast the toll-free number through announcements, events, and publications.

#### Video Productions

**Description**: EPA will consider producing videotape recordings representative of some project activities such as sediment sampling and testing, dredging operations, and sediment processing and transfer activities.

Goal: These videos will allow members of the community to view examples of project activities. Videos also can be used as a tool to explain how activities are occurring.

**Method**: EPA will research and determine the most effective means for producing project-related videotapes.

#### Workshops/Seminars

**Description**: Workshops and seminars are classroom-style type sessions used to provide more detailed technical information for interested citizens. Workshops can be used to explore project-specific

topics such as how dredging operations occur or more general scientific topics such as how statistics are used in the project.

**Goal**: Workshops can be used to **educate small groups of citizens on the chosen topics** and address issues identified in the Community Involvement Plan.

**Method**: If there is sufficient interest, EPA will conduct targeted workshops to educate the public on the basics of dredging operations and related project topics. Workshops and seminars will occur before the start of construction and operations.

#### **Involvement Tools and Activities**

TAG
Technical Assistance
Grant

#### **Technical Assistance Grant (TAG)**

**Description**: Technical Assistance Grants are grants of up to \$50,000 issued by EPA to a qualified group of people who live near and are affected by an NPL site. The TAG can be used to hire a technical advisor, an expert who can explain technical information and help articulate the community's concerns about it. An additional \$50,000 may be made available, if requested, at complex sites.

**Goal**: Grants enable a representative group of the community to understand technical aspects of cleanup projects and to **participate** in the decision-making process.

**Method**: Only one TAG is awarded per NPL site. The availability of the TAG for the Hudson River PCBs Superfund Site was announced in 1990 and was issued to the environmental group, Scenic Hudson, Inc., on September 29, 1995. Scenic Hudson, Inc. has applied for and has been granted an extension of its TAG funding period through September 30, 2004. EPA will continue to monitor the TAG work and will seek to identify ways in which a broader cross-section of communities throughout the site can benefit from the assistance provided under the TAG.

#### **TOSC**

Technical Outreach Services for Communities

#### **HSRCs**

Hazardous Substance Research Centers

#### CAG

Community Advisory Group

#### **Technical Outreach Services for Communities (TOSC)**

**Description**: EPA will evaluate the feasibility of acquiring additional technical assistance for Hudson River communities through the TOSC program. TOSC is a university-based outreach program that provides technical assistance to communities that are affected by hazardous substances but that are not eligible for the TAG program. Services are provided through cooperative agreements with a national network of university staff and students coordinated by the five Hazardous Substance Research Centers (HSRCs). Each HSRC serves one to three EPA regions. See Appendix K for a full description of the TOSC.

Goal: TOSC gives eligible communities an independent understanding of technical, scientific, and hazardous substance contamination issues so they may participate effectively in the decision-making process.

**Method**: If determined to be feasible, EPA will notify communities of the availability of TOSC support.

#### **Community Advisory Group (CAG)**

#### **Purpose**

The purpose of the CAG is to provide a way for members of communities and stakeholders along the entire Hudson River site to present and discuss their needs and concerns related to the site design and cleanup decision-making process. It offers EPA an opportunity to hear and consider community input on the design and impacts of the selected remedy.

While not a required community involvement activity, the presence of a CAG at a Superfund site can greatly enhance the community involvement process. Not only does it serve as a forum for the regular exchange of information between members of the community and EPA, an active CAG can help improve communication between community members.

CAGs can promote greater public participation in cleanup projects and help citizens and EPA make better-informed decisions. At a few Superfund sites, CAGs have remained functional beyond the life of the project and now work to promote public involvement in a variety of environmental issues.

It is important to note that a CAG adds value to but does not replace the broad spectrum of community involvement activities outlined elsewhere in this Community Involvement Plan. Every member of the community has the opportunity to express an opinion about the

project and its elements at any time and does not have to rely on the CAG to convey that message.

A CAG is intended to provide a forum through which a broad and diverse sample of community needs and interests are represented. A CAG does not serve as a decision-making body. It is not a voting entity and does not set policy or make decisions regarding project design and implementation.

The proposed CAG for the Hudson River PCBs Superfund Site is designed to:

- Promote broad, balanced representation of communities and stakeholders along the entire site;
- Encourage more routine and consistent communications and coordination between EPA and the community;
- Solicit ongoing recommendations about ways to enhance community involvement;
- Provide a clear voice about community needs and concerns;
- Provide an avenue for the community to voice its needs and concerns; and
- Provide for a consistent source of feedback for EPA to gauge interests and needs.

#### **Framework**

As a general rule, CAGs are autonomous entities that rely on EPA for organizational and informational support. EPA's role in the formation of the CAG is to initiate its development and offer organizational and financial support through the hiring of an independent, neutral facilitator.

#### Membership

EPA will reach out to elected officials, agencies, and community leaders from a variety of areas and interests to serve as nominating organizations for CAG membership. CAG members should be chosen because they represent an interest group that is likely to be affected by the remedy. In this way, viewpoints from communities along the entire site will be represented, allowing a broad range of interests to be heard and considered. In addition, the following criteria for selection will be used:

■ Each member should have some knowledge of the goals, objectives, and impacts of the project.

- Each member should in some way be affected by or have a central interest in the decision to dredge the Upper Hudson River.
- Each member should be willing to assume the responsibility for attending meetings and communicating information back to the community.

Individual members should be made aware of the following expectations before they agree to participate:

- Willingness to accept that the CAG will not revisit the decision to dredge the river;
- Willingness to work in a collaborative environment and refrain from personal challenges to other members;
- Ability to attend general and sub-committee meetings of the CAG, other related events, and to read all preparatory materials (6-10 hours per month);
- Willingness to work with an independent facilitator in a collaborative process;
- Willingness to convey information from the CAG to their respective constituencies in a constructive and timely fashion.

#### **Nominations**

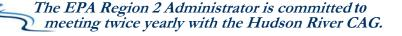
To the extent possible, membership in the CAG should reflect the composition of the community near the site and the diversity of interests in the community. CAG members should be drawn from among residents and owners of residential, agricultural, commercial, and industrial properties near the site; others who may be directly affected by site releases; minority and low-income groups; local environmental or community groups; local government units; local labor representatives; and local businesses. EPA encourages information sharing between the CAG and Scenic Hudson, Inc., the recipient of the technical assistance grant (TAG) for the site. Therefore, a representative of the TAG group will also be included on the CAG.

EPA has identified several nominating organizations that represent the majority of interests along the Hudson River PCBs Site (see Table 4-1, CAG Membership). The process of nominating citizens for CAG membership is not designed to encourage any particular outcome. Therefore, the following principles should be applied when making nominations:

■ Members chosen based on their proximity to the site should be active members of the community with an interest in fairly representing the broad range of interests in their community. Con-

sideration should be given to individuals who can view issues with an open mind.

- Members selected based on their particular interest in an issue should fairly represent the broad range of issues and concerns held by that interest group and be willing to serve with an open mind and collaborative spirit. Once appointed, membership will be individual and not assigned to specific organizations. While it is important that the overall membership of the CAG be representative of the diverse interests and viewpoints of community members concerned about the Hudson River project, individual members should be free to participate in an open-minded and collaborative atmosphere. Nominating agencies are encouraged to seek qualified candidates within their area of interest, not just specifically within their own organization.
- Membership will be focused on residents and members of interest groups and not on elected government officials because these officials already have direct access to EPA, and EPA actively attends a variety of meetings convened by these officials.
- For each seat on the committee, a member and an alternate should be identified. Alternates will be responsible for staying informed regarding the CAG's work, attending meetings when the member cannot attend, and for joining the group should the member not be able to fulfill his or her term.
- Terms of membership should be one or two years and should be renewable. First terms will be staggered, with half of the membership having one-year terms and the remaining half having two-year terms, to avoid complete turnover of the CAG. The process for identifying and appointing replacement members of the CAG should be the responsibility of the CAG, once established, in consultation with EPA.
- EPA is not a member of the CAG but will attend CAG meetings on a regular basis. Representatives from NYSDEC, the USACE, NYSDOH, the NYSCC, and GE are encouraged to actively participate but are not CAG members.



#### Table 4-1 CAG Membership

		Number
Interest Group	Draft CAG Nominator	of Seats
Fishing	Hudson River Fishermen's As-	1
-	sociation	
Environmental Justice	Arbor Hill Environmental Jus-	1
	tice Corporation	
Agriculture	New York Farm Bureau	1
Economic Development /	Adirondack, Albany, Saratoga	4
Tourism / Recreation	& Rensselaer Chambers of	
	Commerce	
Labor	New York State Building &	1
	Construction Trade	
	Council	
Community Group –	Citizen Environmentalists	1
Upper Hudson	Against Sludge Encapsulation	
Community Group –	Hudson River Care	1
Upper Hudson		
Environmental Groups -	Friends of a Clean Hudson	1
Mid Hudson	(FOCH)	
Environmental Groups -	Friends of a Clean Hudson	1
Lower Hudson	(FOCH)	
County Government	Chairs, Saratoga and Washing-	4
	ton Counties, and Executives,	
	Albany & Rensselaer Counties	
Water Quality/Treatment	American Water Works Assoc.	1

## **Proposed Hudson River Community Advisory Group Membership**

The size of a CAG depends on the needs of the affected community. The CAG should include enough members to adequately reflect the diversity of community interests but should be small enough to function effectively. Typically, CAGs have approximately 15-20 members. The proposed Hudson River CAG will have a total of 17 members.

#### Convening the CAG

Once the nominated members have agreed to serve on the CAG, the Director of the Hudson River Field Office will convene the first meeting of the CAG. EPA envisions six CAG meetings a year. EPA will assist the CAG by hiring an independent neutral facilitator, preferably from the region, in consultation with the CAG and through providing meeting space, upon request, at EPA's Hudson River Field Office. There are many advantages to using a meeting facilitator:

An independent facilitator allows the chair or co-chairs to participate freely in the discussion and prevents one interest or group from dominating the discussion.

- A facilitator can enforce the meeting guidelines and structure more easily than a group member and can keep the meeting focused and on track.
- The facilitator can serve as CAG recorder and can prepare meeting report and summaries and coordinate formal CAG comments with EPA.
- The facilitator is an expert in engaging people to generate options, build consensus, and create plans for implementation and follow-through.
- The facilitator will be a subcontractor who does not directly report to EPA.

Working with the facilitator, the initial task of the CAG is to address the following issues:

■ **Defining a purpose.** The goal of the CAG is to serve as a forum for conveying community preferences about the design and mitigation of the impacts of the selected remedy. Members of the CAG will be offered the same opportunity to review and comment on EPA documents and plans as members of the general public, and any information available to the CAG will also be available to the general public. The CAG will not receive information in advance of the general public unless EPA determines that it is appropriate. More importantly, the CAG will not receive additional review time beyond that allowed to the public.

The CAG may wish to take on additional roles, such as helping EPA to expand its outreach and helping to promote educational activities in schools and within the community.

- Deciding on a basic organizational structure. The members of the CAG should think about how they want to discuss issues and interact with each other (e.g., full group sessions, subcommittees, etc.). The CAG should also consider the election of chairs or cochairs. Given the sometimes contentious history of the Hudson River PCBs Superfund Site, the use of rotating co-chairs is highly recommended. The co-chairs will work with an independent facilitator and EPA to develop meeting agendas, coordinate logistics, and conduct meetings to ensure that all interests are fairly represented and all goals are met.
- Sharing information. Members of the CAG are encouraged to exchange information and ideas regularly. It is important that CAG members be aware of the actions of other groups in the community. The CAG should explore opportunities to share information or work together with other groups toward common objectives and to limit duplication of effort.

Members of the CAG will, as appropriate, receive copies of EPA-issued project documents as soon as they are released to the public. In addition, EPA will mail out meeting notices and minutes and report summaries and provide additional informational and organizational support as needed.

#### **Time Frame**

EPA's goal is to have a CAG in place and functioning within four months following the release of the final Community Involvement Plan. In the interim, EPA will continue to keep key constituents informed and involved.

#### **Meeting Schedule**

EPA envisions that, initially, meetings will be held monthly at the Hudson River Field Office. Ultimately, CAG members will determine the schedule and meeting locations that best suit their needs. Before the preliminary meeting, a member questionnaire will be sent out by the Director of the HRFO asking for members' opinions regarding timing and duration.

The CAG may decide to convene working groups or subcommittees in between meeting dates. If in the future it determines that the frequency of meetings should change (more or less), EPA will work with available resources to accommodate the CAG.

All general meetings of the CAG will be open to the public and CAG meeting notices will be publicized in advance.

#### 4.3 The Plan

The action plan (Table 4-2) matches the community concerns identified in Section 3 with the community involvement tools and activities identified in Section 4.1. EPA recognizes the public's need for better two-way communication about decisions being made regarding the Hudson River PCBs Superfund Site and the public's opportunities to be involved in that process. EPA is currently addressing these issues and will continue to do so throughout the project.

## 4.4 Summary of Community Involvement Activities

See Table 4-3.

# 4.5 Updates to the Community Involvement Plan

As additions, changes, and improvements to the CIP are identified, EPA will update it, notify the public of changes via the listserv and

other communication tools, and post the revised version of the document on the Web site.

Before revising the CIP, EPA will determine whether additional community interviews are necessary, such as those performed in 2002 as part of the process for developing this CIP.

Table 4-2 Community Involvement Issues an	d Tools
Community Involvement Issues	Community Involvement Tools
Concerns about the Process	
The community wants a clear explanation of its role	<ul> <li>Community Advisory Group</li> </ul>
and responsibilities in EPA's decision-making proc-	<ul><li>Project Roadmap</li></ul>
ess.	
The community wants a process that is transparent.	<ul> <li>Community Advisory Group</li> </ul>
	• Fact Sheets
	<ul> <li>Hudson River Field Office (HRFO)</li> </ul>
	<ul> <li>Progress Reports/ Newsletters</li> </ul>
	<ul><li>Project Roadmap</li></ul>
	<ul> <li>Public Availability Sessions</li> </ul>
	<ul><li>Public Forums</li></ul>
	<ul> <li>Reports/Concept Documents/Work Plans</li> </ul>
The community wants a process that is meaningful.	<ul> <li>Community Advisory Group</li> </ul>
	• Fact Sheets
	Hudson River Field Office (HRFO)
	<ul> <li>Project Roadmap</li> </ul>
	Public Availability Sessions
	Public Forums
Community involvement must be adequately sup-	■ EPA's Web site
ported, especially with key information.	• Fact Sheets
	Hudson River Field Office (HRFO)
	Infield Notification
	Information Repositories
	Listserv
	<ul> <li>Maps, Visual Aids, Displays, and Events Out-</li> </ul>
	reach Materials
	Media Distribution / Media Events     Progress Penerts / Newsletters
	<ul><li>Progress Reports/ Newsletters</li><li>Project Roadmap</li></ul>
	<ul><li>Project Roadinap</li><li>Project Site Visits/Tours</li></ul>
	Public Availability Sessions
	Public Forums
	<ul><li>Public Meetings</li></ul>
	<ul><li>Public Notices</li></ul>
	<ul> <li>Public Television/Public Access Television</li> </ul>
	Shows
	<ul> <li>Public Service Announcements</li> </ul>
	Reports/Concept Documents/Work Plans
	School / Education Outreach Activities
	■ Toll-free hotline
	<ul> <li>Video Productions</li> </ul>
	<ul> <li>Workshops/Seminars</li> </ul>
The community involvement process must be re-	Community Advisory Group
sponsive to the needs of stakeholders.	<ul> <li>Progress Reports/ Newsletters</li> </ul>

Table 4-2 Community Involvement Issues and	id Tools
Community Involvement Issues	Community Involvement Tools
The community wants a process that is flexible.  Community involvement must be broad-based and	■ There are almost 40 separate community involvement activities identified in the Community Involvement Plan. Together they serve as a toolkit for EPA's public participation program at the site and provide the public with myriad opportunities for involvement and participation in the project.
representative.	<ul> <li>Community Advisory Group</li> <li>Community Events</li> <li>Community Poster</li> <li>Environmental Justice Activities</li> <li>Mailing List Expansion</li> <li>Public Availability Sessions</li> <li>Public Forums</li> <li>School / Education Outreach Activities</li> </ul>
Concerns about the Remedy	
Effects on Human Health	<ul> <li>Community Advisory Group</li> <li>Fact Sheets</li> <li>Information Repositories</li> <li>Public Availability Sessions</li> <li>Public Input</li> <li>Public Forums</li> <li>Technical Assistance Grant</li> <li>Technical Outreach Services for Communities</li> </ul>
Effects on Quality of Life	<ul> <li>Community Advisory Group</li> <li>Fact Sheets</li> <li>Information Repositories</li> <li>Public Availability Sessions</li> <li>Public Availability Sessions</li> <li>Public Input</li> <li>Public Forums</li> <li>Technical Assistance Grant</li> <li>Technical Outreach Services for Communities</li> </ul>
Economic Effects	<ul> <li>Coordination with Local Government and Agencies</li> <li>Infield Notification</li> <li>Information Repositories</li> <li>Public Input</li> <li>Stakeholder Group Meetings</li> </ul>
Effects on Agricultural Operations	<ul> <li>Coordination with Local Government and Agencies</li> <li>Fact Sheets</li> <li>Information Repositories</li> <li>Public Input</li> <li>Stakeholder Group Meetings</li> </ul>

Table 4-2 Community involvement issues an	
Community Involvement Issues	Community Involvement Tools
Effects on Fish and Other Wildlife	Coordination with Local Government and
	Agencies
	■ Fact Sheets
	<ul> <li>Information Repositories</li> </ul>
	<ul> <li>Public Availability Sessions</li> </ul>
	<ul><li>Public Input</li></ul>
	<ul><li>Public Forums</li></ul>
	<ul> <li>Technical Assistance Grant</li> </ul>
	<ul> <li>Technical Outreach Services for Communities</li> </ul>
Effects on Cultural and Archaeological Resources	■ Fact Sheets
	<ul> <li>Information Repositories</li> </ul>
	<ul> <li>Public Availability Sessions</li> </ul>
	■ Public Input
	<ul> <li>Public Forums</li> </ul>
Effects on River Navigation	Coordination with Local Government and
Enouge on raver reavigation	Agencies
	<ul><li>Infield Notification</li></ul>
	Information Repositories
	Public Input
	Public Service Announcements
2002 Record of Decision Community Involvement	
-	
Quality of Life Performance Standards	Community Advisory Group
	Coordination with Local Government and
	Agencies
	• Fact Sheets
	<ul> <li>Progress Reports/ Newsletters</li> </ul>
	<ul> <li>Public Availability Sessions</li> </ul>
	<ul><li>Public Input</li></ul>
	<ul><li>Public Forums</li></ul>
	<ul> <li>Technical Assistance Grant</li> </ul>
	<ul> <li>Technical Outreach Services for Communities</li> </ul>
	<ul><li>Workshops/Seminars</li></ul>
Engineering Performance Standards	■ Community Advisory Group
	<ul> <li>Coordination with Local Government and</li> </ul>
	Agencies
	■ Fact Sheets
	<ul> <li>Progress Reports/ Newsletters</li> </ul>
	<ul> <li>Public Availability Sessions</li> </ul>
	<ul><li>Public Input</li></ul>
	Public Forums
	<ul><li>Public Meetings</li></ul>
	<ul> <li>Technical Assistance Grant</li> </ul>
	<ul> <li>Technical Outreach Services for Communities</li> </ul>
	Workshops/Seminars  Workshops/Seminars
	- workshops/schimars

Table 4-2 Community Involvement Issues an	
Community Involvement Issues	Community Involvement Tools
Sediment Processing/Transfer Facilities	<ul> <li>Community Advisory Group</li> </ul>
	<ul> <li>Coordination with Local Government and</li> </ul>
	Agencies
	■ Fact Sheets
	<ul> <li>Public Availability Sessions</li> </ul>
	<ul> <li>Public Comment Period</li> </ul>
	<ul><li>Public Input</li></ul>
	<ul><li>Public Forums</li></ul>
	<ul> <li>Public Meeting</li> </ul>
	<ul> <li>Reports/Concept Documents/Work Plans</li> </ul>
	<ul><li>Workshops/Seminars</li></ul>
Habitat Replacement/Dredged Areas Backfilling	Community Advisory Group
	<ul> <li>Coordination with Local Government and</li> </ul>
	Agencies
	• Fact Sheets
	<ul> <li>Progress Reports/ Newsletters</li> </ul>
	<ul> <li>Public Availability Sessions</li> </ul>
	<ul> <li>Public Input</li> </ul>
	<ul> <li>Public Forums</li> </ul>
Community Health and Safety Plans	Community Advisory Group
	<ul> <li>Coordination with Local Government and</li> </ul>
	Agencies
	• Fact Sheets
	<ul> <li>Progress Reports/ Newsletters</li> </ul>
	<ul> <li>Public Availability Sessions</li> </ul>
	<ul> <li>Technical Outreach Services for Communities</li> </ul>
	<ul> <li>Public Availability Sessions</li> </ul>
	<ul> <li>Public Input</li> </ul>
	<ul><li>Public Forums</li></ul>
	<ul> <li>Technical Assistance Grant</li> </ul>
	<ul> <li>Technical Outreach Services for Communities</li> </ul>
	<ul> <li>Workshops/Seminars</li> </ul>
Cultural and Archaeological Resources	■ Community Advisory Group
	<ul> <li>Coordination with Local Government and</li> </ul>
	Agencies
	■ Fact Sheets
	<ul> <li>Progress Reports/ Newsletters</li> </ul>
	<ul><li>Public Availability Sessions</li></ul>
	<ul><li>Public Input</li></ul>
	<ul><li>Public Forums</li></ul>

Table 4-3 Summary Table of Community Involvement Activities and Status (Not all activities occur every year)

		Addresses						
	Addresses General	Remedy- Specific						
	Community	Community	Status	Status 2003	Status	Status	Status	Status
Activity	Concerns	Concerns	2002	(As of April 2003)	2004	2005	2006	2007
"Ask EPA" Program	X		n/a					
Community Advisory Group (CAG)	X	×	n/a					
Community Events	×		n/a					
Community Poster	X		n/a					
Coordination with Local Government and	×	×	>	`				
Agencies								
E-mail	X		>	>				
Environmental Justice Activities	X		n/a					
EPA's Web site	×	×	>	`				
Fact Sheets	X	×	>	`				
Hudson River Field Office (HRFO)	X	×	>	<b>&gt;</b>				
Infield Notification	X	X	n/a					
Information Repositories	X	X	`^	<b>&gt;</b>				
EPA-Hudson Listserv	X		^	<b>^</b>				
Mailing list expansion	X		<b>,</b>	<b>&gt;</b>				
Maps/Visual Aids	X	X	^					
Media distribution/ media events	X		>					
Progress Reports/ Newsletter	X	X	<b>&gt;</b>	<b>,</b>				
Project Roadmap	X		n/a					
Project Site Visits/Tours	X	X	n/a					
Public Availability Sessions	×	×	>					
Public Comment Period	X	X	<b>,</b>					
Public Input	X	X	>	`				

02:001515\_HR03\_03\_02-B1120 Master.doc-4/18/2003

Table 4-3 Summary Table of Community Involvement Activities and Status (Not all activities occur every year)

	Addresses	Addresses Remedy-						
	Community	Community	Status	Status 2003	Status	Status	Status	Status
Public Forums	X	X	2002 n/a	(As of April 2003)	4004	COOZ	2002	7007
Public Meetings	×		n/a					
Public Notices	×		n/a					
Public Television/ Public Access Television Shows	×	×	n/a					
Public Service Announcements	×		n/a					
Reports/Concept Documents/Work Plans	×	×	n/a					
School / Education Outreach Activities	X		n/a					
Stakeholder Group Meetings	X	X	n/a	>				
Surveys	X		n/a					
Technical Assistance Grant (TAG)	x	X	>	>				
Technical Outreach Services for Communities (TOSC)	×	×	n/a					
Toll-free hotline	X		n/a	>				
Video Productions	×	×	n/a					
Visual Aids, Displays, and Events Outreach Materials.	×	×						
Workshops/Seminars	×	×	n/a					
Additional Resources:								
Community Involvement Plan	X	X	>					
Community Interviews	X		>					

02:001515\_HR03\_03\_02-B1120 Master.doc-4/18/2003

# 5

# List of Abbreviations and Acronyms

#### **DRAFT**

#### 5. List of Abbreviations and Acronyms

AOC Administrative Order on Consent

ATSDR Agency for Toxic Substances and Disease Registry

CAG Community Advisory Group

CEASE Citizen Environmentalists Against Sludge Encapsulation

CERCLA Comprehensive Environmental Response, Compensation, and Liability Act of

1980, as amended by the Superfund Amendments and Reauthorization Act

(SARA) of 1986

CHASP Community Health and Safety Plan

CIC Community Involvement Coordinator

CIP Community Involvement Plan

EPA (U.S.) Environmental Protection Agency

ESD Explanation of Significant Difference

FS Feasibility Study

GE General Electric Company

GIS Geographic Information System

HRFO Hudson River Field Office

HSRC Hazardous Substance Research Center

NHPA National Historic Preservation Act

NCP National Oil and Hazardous Substances Pollution Contingency Plan

NPL National Priorities List

NRDA Natural Resource Damage Assessment

NYSCC New York State Canal Corporation

NYSDEC New York State Department of Environmental Conservation

NYSDOH New York State Department of Health

OPA Oil Pollution Act

PCBs polychlorinated biphenyls

#### **DRAFT**

#### 5. List of Abbreviations and Acronyms

PRP Potentially Responsible Party

QA/QC Quality Assurance/Quality Control

RA Remedial Action

RCRA Resource Conservation and Recovery Act

RD Remedial Design

RI/FS Remedial Investigation/Feasibility Study

RM River Mile

ROD Record of Decision

SHPO State Historic Preservation Office

TAG Technical Assistance Grant

THPO Tribal Historic Preservation Office

TOSC Technical Outreach Services for Communities

TSCA Toxic Substances Control Act

USACE United States Army Corps of Engineers



# **Glossary**

# Administrative Order On Consent

A legal agreement signed by EPA and an individual, business, or other entity through which the entity agrees to take an action, refrain from an activity, or pay certain costs. It describes the actions to be taken, applies to civil actions, and can be enforced in court. In limited instances it may be subject to a public comment period.

#### **Administrative Record**

The body of documents that "forms the basis" for the selection of a particular response at a site. For example, the Administrative Record for remedy selection includes all documents that were "considered or relied upon" to select the remedy through the record of decision.

#### Advisory

State-generated health warning regarding the consumption of contaminated animals (e.g., fish, waterfowl). These advisories include advice on how to reduce exposures to chemical contaminants in fish and game by avoiding or reducing consumption and by the use of filleting/trimming and cooking techniques to further reduce contaminant levels. In New York State, these advisories are issued by the New York State Department of Health.

#### **Air Quality Standards**

The level of pollutants prescribed by regulations that are not to be exceeded during a given time in a defined area.

#### Carcinogen

Any substance that can cause or aggravate cancer.

#### Cleanup

Actions taken to deal with a release or threat of release of a hazardous substance that could affect humans and/or the environment. The term "cleanup" is sometimes used interchangeably with the terms "remedial action," "remediation," "removal action," "response action," or "corrective action"

#### **Community**

An interacting population of various types of individuals (or species) in a common location; a neighborhood or specific area where people live.

# **Community Advisory Group** (CAG)

A Community Advisory Group (CAG) is a committee, task force, or board made up of residents affected by a Superfund or other hazardous waste site. A CAG provides a way for representatives of diverse community interests to present and discuss their needs and concerns related to the site and the site cleanup process. CAGs are a community initiative and responsibility. They function independently of EPA.

#### **Community Involvement**

The term used by EPA to identify its process for engaging in dialogue and collaboration with communities affected by Superfund sites. EPA community involvement is founded in the belief that people have a right to know what the Agency is doing in their community and to have a say in it. Its purpose is to give people the opportunity to become involved in the Agency's activities and to help shape the decisions that are made.

# Community Involvement Coordinator (CIC)

The EPA official whose lead responsibility is to involve and inform the public about the Superfund process and response actions in accordance with the interactive community involvement requirements set forth in the National Oil and Hazardous Substances Pollution Contingency Plan (NCP).

# **Community Involvement Plan** (CIP)

A management and planning tool outlining the specific community involvement activities to be undertaken during the course of a site investigation and cleanup. It is designed to 1) provide for two-way communication between the affected community and EPA, and 2) ensure public input into the decision-making process related to the affected communities.

Comprehensive Environmental Response, Compensation, and Liability Act (CERCLA) of 1980, as amended by the Superfund Amendments and Reauthorization Act of 1986 Commonly known as Superfund, CERCLA is intended to protect human health and the environment by investigating and cleaning up abandoned or uncontrolled hazardous waste sites. Under the program, EPA either can pay for a site cleanup when parties responsible for the contamination cannot be located or are unwilling or unable to perform the work, or take legal action to force parties responsible for site contamination to clean up the site or repay the federal government for the cleanup cost.

#### **Consent Decree**

A legal document, approved by a judge, that formalizes an agreement reached between EPA and potentially responsible parties (PRPs) through which PRPs will conduct all or part of a cleanup action at a Superfund site; cease or correct actions or processes that are polluting the environment; or otherwise comply with EPA-initiated regulatory enforcement actions to resolve the contamination at the Superfund site involved. The consent decree describes the actions PRPs will take, is subject to a public comment period prior to its approval by a judge, and is enforceable as a final judgment by a court.

#### Contaminant

Any physical, chemical, biological, or radiological substance or matter that has an adverse effect on air, water, or soil.

**Contamination** Introduction into water, air, and soil of microorganisms,

chemicals, toxic substances, wastes, or wastewater in a concentration that makes the medium unfit for its next intended use. Also applies to surfaces of objects, buildings,

and various household use products.

Cultural Resource A term used to describe buildings, landscapes, archaeological

sites, ethnographic resources, objects and documents, structures and districts that have significant meaning and embody a rich heritage of human experiences and cultural identities.

**Damage Assessment Plan** A plan created by state and federal agencies and reviewed by

the public that serves as a means of evaluating whether the approach used for assessing damages is likely to be cost-effective and meets the definition of reasonable costs; includes a description of the natural resources and

geographical areas involved, the methodologies proposed for

injury assessment, and a statement of trusteeship.

**Damages** The amount of money sought by the Natural Resources

Trustees as compensation for injury, destruction, or loss of natural resources as set forth in section 107(a) or 111(b) of

CERCLA.

**Drinking Water Supply** Any raw or unfinished water source that is or may be used by

a public water system, as defined by the Safe Drinking Water

Act, or as drinking water by one or more individuals.

**Ecosystem** The complex of a community and its environment functioning

as an ecological unit in nature.

**Emission** Pollution discharged into the atmosphere from smokestacks,

other vents, and surface areas of commercial or industrial facilities, from residential chimneys, and from motor vehicle,

locomotive, or aircraft exhausts.

**Endangered Species** Any native species in imminent danger of extinction.

**Environment** The sum of all external conditions affecting the life,

development, and survival of an organism.

**Environmental/Ecological** 

Risk

The potential for adverse effects on living organisms associated with pollution of the environment by effluents, emissions, wastes, or accidental chemical releases; by energy

use; or by the depletion of natural resources.

#### **Environmental Justice**

The fair treatment and meaningful involvement of all people regardless of race, color, national origin, culture, education, or income with respect to the development, implementation, and enforcement of environmental laws, regulations, and policies. Implies that no population of people should be forced to shoulder a disproportionate share of negative environmental impacts of pollution or environmental hazard due to a lack of political or economic strength levels.

# **Explanation of Significant Differences (ESD)**

A document regarding a significant change to the Record of Decision when new information is discovered about a site or difficulties are encountered during the remedial design/remedial action phase of cleanup. An ESD is included in the Administrative Record to inform the public of any significant changes that are being made to the selected remedy.

#### **Feasibility Study (FS)**

Analysis of the practicality of a proposal; e.g., a description and analysis of potential cleanup alternatives for a site such as one on the National Priorities List. The feasibility study usually recommends selection of a cost-effective alternative. It usually starts as soon as the remedial investigation (RI) is under way; together, they are commonly referred to as the "RI/FS."

#### Floodplain

Low-lying lands near rivers that are submerged when the river overflows its banks.

#### **Focus Groups**

Focus groups are facilitated discussions about the site and the community's concerns voiced by small groups of stakeholders. Focus groups are a useful tool for understanding stakeholders' opinions on site activities, why they feel as they do, and their needs and expectations. By holding separate focus group sessions with different groups, the Site Team can find out how the community will react to different proposals being considered in negotiations.

## Geographic Information System (GIS)

A computer-based tool for analyzing and mapping things that exist and events that happen on Earth. GIS technology integrates common database operations such as query and statistical analysis with the unique visualization and geographic analysis benefits offered by maps.

#### Habitat

A place where a plant or animal species naturally exists.

#### **Hazardous Substance**

- 1. Any material that poses a threat to human health and/or the environment. Typical hazardous substances are toxic, corrosive, ignitable, explosive, or chemically reactive.
- 2. Any substance designated by EPA to be reported if a designated quantity of the substance is spilled in the waters of the United States or is otherwise released into the environment.

#### **Hazardous Waste**

By-products that can pose a substantial or potential hazard to human health or the environment when improperly managed. Possesses at least one of four characteristics (ignitability, corrosivity, reactivity, or toxicity) or appears on special EPA lists.

#### **Hazardous Waste Landfill**

An excavated or engineered site where hazardous waste is deposited and covered.

#### **Health Assessment**

An evaluation of available data on existing or potential risks to human health posed by a Superfund site. The Agency for Toxic Substances and Disease Registry (ATSDR) of the Department of Health and Human Services (HHS) is required to perform such an assessment at every site on the National Priorities List.

#### **Information Repository**

A file containing current information, technical reports, and reference documents regarding a site. The information repository usually is located in a public building convenient for local residents such as a public school, town hall, or library.

#### **Lead Agency**

An agency such as the EPA or other federal agencies and state agencies that plan and implement response actions under the NCP (e.g., the agency that has the primary responsibility for coordinating a CERCLA response action).

#### Listserv

An electronic mailing list. When email is addressed to a listsery mailing list, it is automatically broadcast to everyone on the list.

#### **Lower Hudson River**

The stretch of the Hudson River between the Federal Dam at Troy (River Mile 153.9) and the Battery in Manhattan (River Mile 0).

Mid-Hudson River A geographic subset of the Lower Hudson River that runs

from the Federal Dam at Troy (River Mile 153.9) to the City of Bacon (River Mile 60) in Dutchess County. This definition

is used primarily for demographic purposes.

**Mitigation** Measures taken to reduce adverse impacts on the

environment.

**Monitoring** Periodic or continuous surveillance or testing to determine the

level of compliance with statutory requirements and/or pollutant levels in various media or in humans, plants, and

animals.

National Oil and Hazardous Substances Pollution

**Substances Pollution Contingency Plan (NCP)** 

The federal regulations that guide the Superfund program. The purpose of the NCP is to provide the organizational structure and procedures for preparing for and responding to discharges of oil and releases of hazardous substances.

pollutants, and contaminants.

National Priorities List (NPL) EPA's list of serious uncontrolled or abandoned hazardous

waste sites identified for possible long-term cleanup under Superfund. The list is based primarily on the score a site receives from the Hazard Ranking System. EPA is required

to update the NPL at least once a year.

**Natural Attenuation** The natural process (i.e., unaided by human intervention) by

which a contaminant is reduced in concentration over time through absorption, adsorption, degradation, dilution, and/or

transformation.

**Natural Resources** Land, fish, wildlife, air, water, groundwater, drinking water

supplies, and other such resources belonging to, managed by,

or controlled by the United States, a state or local

government, any foreign government, any Indian tribe, or any

member of an Indian tribe.

Natural Resource Trustee CERCLA and the OPA (Oil Pollution Act) authorize the

United States, states, and Indian Tribes to act on behalf of the public as Natural Resource Trustees for natural resources under their respective trusteeship. Injuries to natural resources may occur at sites as a result of releases of hazardous substances or oil. Trustees use NRDAs (see below) to assess injury to natural resources held in the public

trust. This is an initial step toward restoring injured resources and services and toward compensating the public for their

loss.

#### National Resource Damage Assessment (NRDA)

The process of collecting, compiling, and analyzing information, statistics, or data to determine damages for injuries to natural resources.

#### **Performance Standards**

Specific levels of performance that site activities must achieve; often incorporated by reference into the Record of Decision. The inclusion of such performance standards enables the Agency to assure measurable levels of cleanup that provide the protection desired.

#### **Pollutant**

Generally, any substance introduced into the environment that adversely affects the usefulness of a resource or the health of humans, animals, or ecosystems.

# Polychlorinated biphenyls (PCBs)

A group of chemicals composed of 209 congeners, consisting of a biphenyl ring with between 1 and 10 chlorine atoms attached, known to be persistent in the environment and to cause adverse effects in organisms.

# Potentially Responsible Party (PRP)

An individual, company, or other entity (such as owners, operators, transporters, or generators of hazardous waste) potentially responsible for, or contributing to, the contamination problems at a Superfund site. When possible, EPA requires a PRP, through administrative and legal actions, to clean up hazardous waste sites that it has contaminated.

#### **Proposed Plan**

A plan for a site cleanup that is available to the public for comment.

#### **Productivity Performance Standards**

Proposed reasonable and achievable production rates and/or volumes for the dredging of contaminated sediments from the Upper Hudson River.

#### **Public**

The community or people in general or a part or section of the community grouped because of a common interest or activity.

#### **Public Availability Session**

Informal public sessions that often use poster displays and fact sheets and that include EPA personnel and contractors who are available to discuss issues and answer questions. Public availability sessions offer the public the opportunity to learn about project-related issues and to interact with EPA on a one-to-one basis. Public availability sessions do not require the use of court reporters and transcripts, although meeting summaries may be issued through newsletters and progress reports.

#### **Public Comment Period**

A formal opportunity for community members to review and contribute written comments on various EPA documents or actions.

#### **Public Forum**

Semi-formal public sessions that are characterized by a presentation, question-and-answer session, and a less formal poster/display session. This format allows members of the public to participate in both large and small group settings. Public forums do not require the use of court reporters and transcripts, although meeting summaries may be issued through newsletters and progress reports.

#### **Public Meeting**

Formal public sessions that are characterized by a presentation to the public followed by a question-and-answer session. Formal public meetings may involve the use of a court reporter and the issuance of transcripts. Formal public meetings are required only for the Proposed Plan and ROD amendments.

# **Quality Assurance/Quality Control (QA/QC)**

A system of procedures, checks, audits, and corrective actions to ensure that all EPA research design and performance, environmental monitoring and sampling, and other technical and reporting activities are of the highest achievable quality.

# **Quality of Life Performance Standards**

Quality of life performance standards are intended to help limit the impacts of the dredging, dewatering, and support operations on people, businesses, recreation, livestock, and community activities in the Upper Hudson project area. The Record of Decision for the Hudson River PCBs Superfund Site includes preliminary performance standards for air and noise emissions and requires the development of additional quality of life standards that address potential impacts such as lighting, navigation, and odor.

# Resource Conservation and Recovery Act (RCRA)

The federal law that authorizes the EPA to set standards for companies producing, handling, transporting, storing, and disposing of hazardous wastes.

#### **Record of Decision (ROD)**

A public document that explains the cleanup method that will be used at a Superfund site based on EPA studies, public comments, and community concerns.

#### Remedial Action (RA)

The actual construction or implementation phase that follows the remedial design.

Remedial Design (RD)

The phase that follows the remedial investigation/feasibility study (RI/FS) and includes development of engineering drawings and specifications for a site cleanup.

**Remedial Investigation (RI)** 

An in-depth study designed to gather data needed to determine the nature and extent of contamination at a Superfund site, establish site cleanup criteria, identify preliminary alternatives for remedial action, and support technical and cost analyses of alternatives. The remedial investigation is usually concurrent with the feasibility study. Together they are usually referred to as the "RI/FS."

Remedial Project Manager (RPM)

The EPA official responsible for coordinating, monitoring, and/or directing site investigations and cleanups at National Priority List sites.

Remediation

Cleanup or other methods used to remove or contain a toxic spill or hazardous materials from a Superfund site.

Residuals Performance Standard A basis for assessing compliance with the target PCB concentration for the dredged river bottom following completion of dredging.

**Responsiveness Summary** 

A summary of oral and/or written public comments received by EPA during a comment period on key EPA documents, and EPA's response to those comments.

Restoration

Actions undertaken to return an injured resource to its baseline condition, as measured in terms of the injured resource's physical, chemical, or biological properties, or the services it previously provided, when such actions are in addition to response actions completed or anticipated, and when such actions exceed the level of response actions determined appropriate to the site pursuant to the NCP.

Resuspension Performance Standards

Intended to guide the monitoring and control of PCB releases during dredging operations.

Reuse

Using a product or component in its original form more than once.

Safe Drinking Water Act (SDWA)

The law that ensures that water that comes from the tap in the United States is fit to drink (according to EPA national drinking water standards); this law also addresses the contamination of groundwater.

Siting The process of choosing a location for a facility.

Sludge A semi-solid residue from any of a number of air or water

treatment processes; can be hazardous waste.

**Stabilization** Conversion of the active organic matter in sludge into inert,

harmless material.

**Stakeholder** Any organization, governmental entity, or individual that has

a stake in or may be affected by the Superfund program.

**Standards** Norms that impose limits on the amount of pollutants or

emissions produced. EPA establishes minimum standards, but states are allowed to promulgate more stringent standards.

**Superfund** The program operated under the legislative authority of

CERCLA that funds and carries out EPA solid waste emergency and long-term removal and remedial activities. These activities include establishing the National Priorities List, investigating sites for inclusion on the list, determining their priority, and conducting and/or supervising cleanup and

other remedial actions.

**Superfund Ombudsman** A high-level employee who serves as a point of contact for

members of the public who have concerns about Superfund

activities. The ombudsman has the ability to look

independently into problems and facilitate the communication that can lead to a solution. The ombudsman does not have the authority to change Agency decisions but does have direct access to top management and can recommend actions to

resolve legitimate complaints.

**Technical Assistance Grant** 

(TAG)

A Technical Assistance Grant provides money for activities that help communities participate in decision-making at eligible Superfund sites. An initial grant up to \$50,000 is available for any Superfund site that is on the EPA's National Priorities List or proposed for listing on the NPL and a response action has begun. An additional \$50,000 may be provided by

EPA at complex sites.

# **Technical Outreach Services for Communities (TOSC)**

The Technical Outreach Services for Communities program helps citizens better understand the hazardous contamination issues in or near their communities by providing free, independent, non-advocate, and technical assistance about contaminated sites. TOSC is part of the Hazardous Substance Research Centers (HSRCs), university consortiums that conduct research on hazardous contamination issues. As part of the HSRCs, TOSC can tap into the technical expertise of the university environmental researchers that will best meet the community's needs.

# **Toxic Substance Control Act** (TSCA)

First enacted in 1976, TSCA gives EPA broad authority to regulate the manufacture, use, distribution in commerce, and disposal of chemical substances. TSCA is a federally managed law and is not delegated to states. The law is overseen by the EPA Office of Pollution Prevention and Toxics (OPPT).

#### **Treatment**

(1) Any method, technique, or process designed to remove solids and/or pollutants from solid waste, waste-streams, effluents, and air emissions. (2) Methods used to change the biological character or composition of any regulated medical waste so as to substantially reduce or eliminate its potential for causing disease.

#### **Upper Hudson River**

The stretch of the Hudson River between the river's origin in Lake Tear of the Clouds and the Federal Dam at Troy (River Mile 153.9).

#### Volatilization

The conversion of a chemical substance from a liquid or solid state to a gaseous vapor state.

#### **Water Quality Standards**

State-adopted and EPA-approved ambient standards for water bodies. The standards prescribe the use of the water body and establish the water quality criteria that must be met to protect designated uses.

#### Wetlands

An area that is saturated by surface or groundwater with vegetation adapted for life under those soil conditions, as swamps, bogs, fens, marshes, and estuaries.

#### **Work Plan**

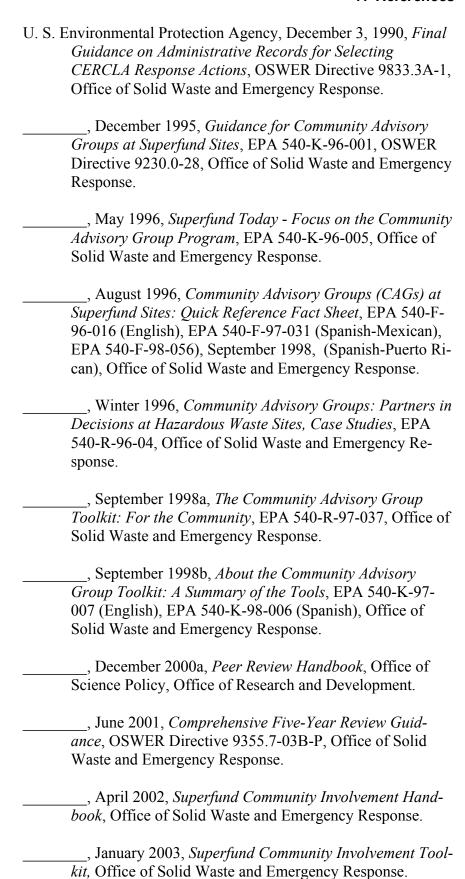
Defines both data needs and the methods needed for the analysis phase. It includes project objectives, data requirements, assessment and measurement endpoints, sampling and analysis procedures, quality assurance objectives and procedures, and work schedule.

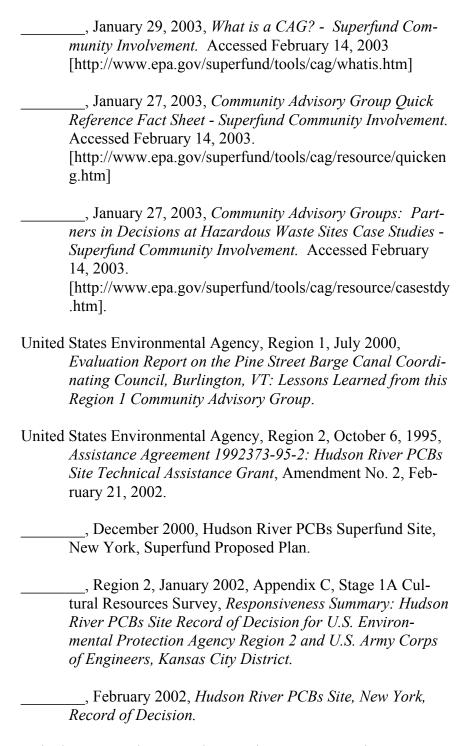
# 7

# References

- Chesapeake Bay Program, February 14, 2000. *Citizens Advisory Committee*. [http://www.chesapeakebay.net/cac.htm] Accessed February 17, 2003.
- Ecology and Environment, Inc., December 2002, *The Hudson River PCBs Superfund Site Facility Siting Concept Document, Prepared for U.S. EPA Region 2 and U.S. Army Corps of Engineers, Kansas City District.*
- Empire State Development Corporation, 2002, New York State Regions and Counties Summary Information. Capital Region, Mid-Hudson Region, New York City. http://www.nylovesbiz.com/Regions and Counties.
- Estimate Program (PEP)
  <a href="http://www.census.gov/popest/estimates.php">http://www.census.gov/popest/estimates.php</a>
- Hudson River Trustees Council, September 2002, *Hudson River Natural Resource Damage Assessment Plan.* New York
  State Department of Environmental Conservation, National
  Oceanic and Air Administration, United States Fish and
  Wildlife Service.
- Marasco Newton Group, May 2002, Stage 1 Report Summary of Comments Heard During Stage 1 Interviews, Hudson River PCBs Public Participation Project, Prepared for U.S. EPA Region 2.
- Marasco Newton Group, December 2002, Stage 2 Report and Recommendations, Hudson River PCBs Public Participation Project, Prepared for U.S. EPA Region 2.

- National Research Council, 2001, *A Risk Management Strategy for PCB-Contaminated Sediments*. National Academy Press: Washington D.C.
- New York State Department of Environmental Conservation and New York State Department of Health, nd, *Eating Sport Fish: 2002-2003 Health Advice for the Capital District, Hudson River, New York Harbor, Fresh Waters of Long Island and Marine Waters of New York.*
- New York State Department of Health, 2002, 2002-2003 Health Advisories: Chemicals in Sportfish and Game.
- TAMS Consultants, Inc., August 1992, Revised Community Relations Plan, Hudson River PCBs Reassessment RI/FS, Prepared for U.S. EPA Region 2.
- TAMS Consultants, Inc., January 2002, Responsiveness Summary: Hudson River PCBs Site Record of Decision for U.S. Environmental Protection Agency Region 2 and U.S. Army Corps of Engineers, Kansas City District.
- U.S. Department of Commerce (USDC), 2002, Bureau of Census, Population.





United States Environmental Protection Agency, Region 3, January 3, 2003, *EPA's Chesapeake Bay Program Office in Philadelphia* Accessed February 17, 2003. [http://www.epa.gov/r3chespk]

## 7. References

United States Environmental Protection Agency, Region 5, October 1998, *A Review of Community Advisory Groups in Region 5: Lessons Learned*.



# **EPA Regional Contacts**

**EPA Regional Contacts** 

EPA Regional Contacts			
Contact	Address	Phone	Fax
<b>Community Involvement Coo</b>	rdinators (CICs)		
David W. Kluesner	USEPA - Region 2	(212) 637-3653	(212) 637-4445
kluesner.dave@epa.gov	Public Affairs Division		
	290 Broadway, 26 <sup>th</sup> Floor		
	New York, NY 10007-1866		
Leo Rosales	USEPA - Region 2	(518) 747-4389	(518) 747-8149
rosales.leo@epa.gov	Public Affairs Division		
-	Hudson River Field Office		
	421 Lower Main Street	Toll-Free	
	Hudson Falls, NY 12839	(866) 615-6490	
Hudson River Field Office			
Note: Ecology and Environment, Inc. maintain	s the Hudson River Field Office under contract v		
NG Kaul, Director	USEPA - Region 2	(518) 747-4389	(518) 747-8149
kaul.ng@epa.gov	Hudson River Field Office		
	421 Lower Main Street	Toll-Free	
	Hudson Falls, NY 12839	(866) 615-6490	
Project Managers, Hudson Ri	+		
Alison A. Hess, C.P.G.	USEPA - Region 2	(212) 637-3959	(212) 637-4439
	Superfund Division		
	290 Broadway, 19th Floor		
	New York, NY 10007-1866		
Douglas J. Tomchuk	USEPA - Region 2	(212) 637-3956	(212) 637-4439
	Superfund Division		
	290 Broadway, 19 <sup>th</sup> Floor		
	New York, NY 10007-1866		
Dean Maraldo	USEPA - Region 2	(212) 637-3467	(212) 637-4439
	Superfund Division		
	290 Broadway, 19 <sup>th</sup> Floor		
	New York, NY 10007-1866		
Regional Management Contact			
Doug Garbarini	USEPA - Region 2	(212) 637-3952	(212) 637-4439
Team Leader, Hudson River	Superfund Division		
PCBs Site Team	290 Broadway, 19th Floor		
	New York, NY 10007-1866		
William McCabe	USEPA - Region 2	(212) 637-4405	
Deputy Director, Emergency and	290 Broadway		
Remedial Response Division	New York, NY 10007-1866		
George Pavlou	USEPA - Region 2	(212) 637-4390	
Director, Emergency and Reme-	290 Broadway, 19 <sup>th</sup> Floor		
dial Response Division	New York, NY 10007-1866		
Jane M. Kenny	USEPA - Region 2	(212) 637-5000	
Regional Administrator	290 Broadway		
	New York, NY 10007-1866		
Technical Assistance Grant C		1	
Carol Hemington	USEPA - Region 2	(212) 637-3420	
Senior Grants Management Spe-	Office of Policy & Management		
cialist	290 Broadway, 27 <sup>th</sup> Floor		
	New York, NY 10007-1866		

#### A. EPA regional Contacts

**EPA Regional Contacts** 

Contact	Address	Phone	Fax
<b>Cultural and Archaeological F</b>	Resources	<del></del>	<del></del>
John F. Vetter	USEPA – Region 2	(212) 637-3739	
National EPA Expert on Cultural	Division of Environmental Plan-		
and Archaeological Resources	ning & Protection		
	290 Broadway, 25 <sup>th</sup> Floor		
	New York, NY 10007-1866		
Chris Yost	USEPA - Region 2	(212) 637-3564	(212) 637-3772
Regional Indian Program Coordi-	290 Broadway		
nator	New York, NY 10007-1866		
Superfund Ombudsman for E	PA, Region 2		
George H. Zachos	USEPA - Region 2	1-888-BUDSMAN	
Accelerated Cleanup Manager	Superfund Division	(888-283-7626)	
zachos.george@epa.gov	USEPA Facilities - Mail Code		
	211MS211		
	Raritan Depot		
	2890 Woodbridge Avenue		
	Edison, NJ 08837-3679		

#### **Superfund Ombudsman Mission Statement**

The mission of the EPA Superfund Regional Ombudsman is to enhance the Superfund program's ability to protect human health and the environment by improving stakeholder access to information and the Superfund decision-making process. The ten Superfund Regional Ombudsmen do this by:

- Serving as facilitators to assist in resolving stakeholder concerns,
- Actively promoting the concepts of alternative dispute resolution and facilitation to all Superfund stakeholders,
- Assisting Superfund stakeholders in having ready access to information in order to participate more fully in the entire Superfund process.



Federal Elected Officials  District	Member of Congress	Telephone
United States Senate - N		
New York State	Senator Hillary Clinton 476 Russell Senate Office Building Washington D.C. 20510	(202) 224-4451
	District Office: Albany/Capital District Office Leo W. O'Brien Federal Office Building 1 Clinton Square Room 821 Albany, NY 12207	(518) 431-0120
New York State	Senator Charles Schumer 313 Hart Senate Office Building Washington D.C. 20510	(202) 224-6542
	District Office: Albany/Capital District Office Leo O'Brien Building, Room 420 Albany, NY 12207	(518) 431-4070
<b>United States Congress -</b>	- New York - Washington County	
New York 20 <sup>th</sup> District	Representative John Sweeney 416 Cannon House Office Building Washington, D.C. 20515	(202) 225-5614
	District Office: 21 Bay Street Glens Falls, NY 12801	(518) 792-3031
	- New York - Saratoga County	
New York 20 <sup>th</sup> District	Representative John Sweeney 416 Cannon House Office Building Washington, D.C. 20515	(202) 225-5614
	District Office: 939 Route 146 Suite 430 Clifton Park, NY 12065	(518) 371-8839
New York 21 <sup>st</sup> District	Representative Mike McNulty 2161 Rayburn Building Washington, DC 20515-3221	(202) 225-5076
	- New York - Rensselaer County	
New York 20 <sup>th</sup> District	Representative John Sweeney 416 Cannon House Office Building Washington, D.C. 20515	(202) 225-5614

Federal Elected Officials  District	Member of Congress	Telephone
	New York – Albany County	relephone
New York 21 <sup>st</sup> District	Representative Mike McNulty	(202) 225-5076
New Tork 21 District	2161 Rayburn Building	(202) 223-3070
	Washington, DC 20515-3221	
	Washington, DC 20313 3221	
	District Office	(518) 465-0700
	O'Brien Federal Building, Room #827	(0.10) 100 0,00
	Albany, New York 12207	
United States Congress -	- New York - Columbia County	
New York 20 <sup>th</sup> District	Representative John Sweeney	(202) 225-5614
	416 Cannon House Office Building	
	Washington, D.C. 20515	
	D: 1: 1000	(510) 020 0101
	District Office	(518) 828-0181
	560 Warren Street	
United States Congress	Hudson, NY 12534 - New York – Greene County	
United States Congress – New York 20 <sup>th</sup> District		(202) 225 5614
New York 20 District	Representative John Sweeney 416 Cannon House Office Building	(202) 225-5614
	Washington, D.C. 20515	
	washington, D.C. 20313	
	- New York – Dutchess County	
New York 20 <sup>th</sup> District	Representative John Sweeney	(202) 225-5614
	416 Cannon House Office Building	
	Washington, D.C. 20515	
New York 22 <sup>nd</sup> District	Representative Maurice Hinchey	(202) 225-6335
New Folk 22 District	Office of Rep. Hinchey	(202) 223-0333
	2431 Rayburn H.O.B.	
	Washington, DC 20515	
	Washington, DC 20313	
New York 19 <sup>th</sup> District	Representative Sue Kelly	(202) 225-5441
	1127 Longworth House Office Building	(===) === = = = = = = = = = = = = = = =
	Washington D.C. 20515-3219	
	<i>3.1. 2.1. 1</i>	
	District Office	(845) 897-5200
	21 Old Main Street, Suite 107	
	Fishkill, NY 12524	
	- New York - Ulster County	
New York 22 <sup>nd</sup> District	Representative Maurice Hinchey	(202) 225-6335
	Office of Rep. Hinchey	
	2431 Rayburn H.O.B.	
	Washington, DC 20515	
	District Office	(845) 331-4466
	Office of Rep. Hinchey	(073) 331-7700
	291 Wall Street	
	Kingston, NY 12401	
United States Congress -	- New York – Putnam County	
New York 19 <sup>th</sup> District	Representative Sue Kelly	(202) 225-5441
	1127 Longworth House Office Building	(===)==================================
	Washington D.C. 20515-3219	

Federal Elected Officials  District	Member of Congress	Telephone
	New York – Orange County	relephone
New York 22 <sup>nd</sup> District	Representative Maurice Hinchey Office of Rep. Hinchey	(202) 225-6335
	2431 Rayburn H.O.B. Washington, DC 20515	
New York 19 <sup>th</sup> District	Representative Sue Kelly 1127 Longworth House Office Building Washington D.C. 20515-3219	(202) 225-5441
United States Congress - I	New York - Westchester County	
New York 19 <sup>th</sup> District	Representative Sue Kelly 1127 Longworth House Office Building Washington D.C. 20515-3219	(202) 225-5441
	District Office 116 Radio Circle Drive, Suite 301 Mt. Kisco, NY 10549	(914) 241-6340
New York 17 <sup>th</sup> District	Representative Eliot Engel 2303 Rayburn HOB Washington, DC 20515	(202) 225-2464
	District Offices 250 S. 6th Avenue Mount Vernon, NY 10550	(914) 699-4100
	30 South Broadway Second Floor Yonkers, NY 10701	(914) 423-0700
New York 18 <sup>th</sup> District	Representative Nita M. Lowey 2329 Rayburn House Office Building Washington, DC 20515	(202) 225-6506
	District Office 222 Mamaroneck Avenue Suite 310 White Plains, NY 10605	(914) 428-1707
United States Congress - I	New York – Rockland County	
New York 17 <sup>th</sup> District	Representative Eliot Engel 2303 Rayburn HOB	(202) 225-2464
New York 18 <sup>th</sup> District	Washington, DC 20515  Representative Nita M. Lowey 2329 Rayburn House Office Building Washington, DC 20515	(202) 225-6506
	District Office 15 Third St. Suite 2 New City, NY 10956	(845) 639-3485
New York 19 <sup>th</sup> District	Representative Sue Kelly 1127 Longworth House Office Building Washington D.C. 20515-3219	(202) 225-5441

Federal Elected Officials		
District	Member of Congress	Telephone
United States Congress -	- New York - Bronx Borough	
New York 17 <sup>th</sup> District	Representative Eliot Engel 2303 Rayburn HOB Washington, DC 20515	(202) 225-2464
	District Offices 3655 Johnson Avenue Bronx, NY 10463	(718) 796-9700
	177 Dreiser Loop Room 3 Bronx, NY 10475	(718) 320-2314
	655 East 233rd Street Bronx, NY 10466	(718) 652-0400
<b>United States Congress</b> -	- New York – New York Borough	
New York 15 <sup>th</sup> District	Representative Charles B. Rangel 2354 Rayburn House Office Building Washington, DC 20515	(202) 225-4365
	District Office 163 West 125th Street, Suite #737 New York, NY 10027	(212) 663-3900
New York 8 <sup>th</sup> District	Representative Jerrold Nadler 2334 Rayburn House Office Building Washington, DC 20515	(202) 225-5635
	District Offices 201 Varick Street, Suite 669 New York, NY 10014	(212) 367-7350
United States Senate - N		
	Senator Jon Corzine 502 Hart Senate Office Building Washington, DC 20510	(202) 224-4744
	District Office: One Gateway Center 11 Floor Newark, NJ 07102	(973) 645-3030
	District Office: 208 White Horse Pike Suite 18 Barrington, NJ 08007	(856) 757-5353

District	Member of Congress	Telephone
	Senator Frank Lautenberg 825-A Hart Senate Office Building Washington, DC 20510	(202) 224-3224
	District Office: Ibe Gateway Center 1st Floor Newark, NJ 07102	(973) 639-8700
United States Congress -	New Jersey - Bergen County	
New Jersey 5 <sup>th</sup> District	Representative Scott Garrett 1641 Longworth House Office Building Washington, DC 20515	(202) 225-4465
	District Office: 93 Main Street Newton, NJ 07860	(973) 300-0470
New Jersey 9 <sup>th</sup> District	Representative Steven R. Rothman 1607 Longworth House Office Building Washington, DC 20515	(202) 225-5061
	District Office: 130 Central Ave Jersey City, NJ 07306	(201) 798-1366
	District Office: 25 Main St Hackensack, NJ 07601	(201) 646-0808
	New Jersey – Hudson County	,
New Jersey 9 <sup>th</sup> District	Representative Steven R. Rothman 1607 Longworth House Office Building Washington, DC 20515	(202) 225-5061
	District Office: 130 Central Ave Jersey City, NJ 07306	(201) 798-1366
	District Office: 25 Main St Hackensack, NJ 07601	(201) 646-0808
New Jersey 10 <sup>th</sup> District	Representative Donald M. Payne 2209 Rayburn House Office Building Washington, DC 20515	(202) 225-3436
	District Office: 50 Walnut Street, Room 1016 Newark, New Jersey 07102	(973) 645-3213
	District Office 333 North Broad Street Elizabeth, New Jersey 07208	(908) 629-0222

## **DRAFT**

# B. Federal Elected Officials

District	Member of Congress	Telephone
New Jersey 13 <sup>th</sup> District	Representative Robert Menendez 2238 Rayburn House Office Building Washington, DC 20515	(202) 225-7919
	District Office: 911 Bergen Ave Jersey City, NJ 07306	(201) 222-2828
	District Office: 263 Hobart St Perth Amboy, NJ 08861	(732) 324-6212
	District Office: 3109 Bergenline Ave 2 <sup>nd</sup> Floor Union City, NJ 07087	(201) 558-0800



New York State Elected C Location	Address	Telephone Number
Washington County		· ·
45 <sup>th</sup> Senate District	Elizabeth O'C. Little 903 Legislative Office Building Albany, NY 12247	(518) 455-2811
	District Office 21 Bay Street Glens Falls, NY 12801	(518) 743-0968
112 <sup>th</sup> Assembly District	Roy McDonald 531 Legislative Office Building Albany, NY 12248	(518) 455-5404
	District Office Washington County Municipal Bldg 383 Broadway Fort Edward, NY 12828	(518) 747-7098
Saratoga County		
43 <sup>rd</sup> Senate District	Joseph L. Bruno 909 Legislative Office Building Albany, NY 12247	(518) 455-3191
	District Office 368 Broadway Saratoga Springs, NY 12866	(518) 583-1001
44 <sup>th</sup> Senate District	Hugh T. Farley 412 Legislative Office Building Albany, NY 12247	(518) 455-2181
113 <sup>th</sup> Assembly District	Teresa R. Sayward 633 Legislative Office Building Albany, NY 12248	(518) 455-5565
	District Office 21 Bay Street Suite 206 Glens Falls, NY 12801	(518) 792-4546
112 <sup>th</sup> Assembly District	Roy McDonald 531 Legislative Office Building Albany, NY 12248	(518) 455-5404
	District Office Washington County Municipal Bldg 383 Broadway Fort Edward, NY 12828	(518) 747-7098

Location	Address	Telephone Number
110 <sup>th</sup> Assembly District	James Tedisco 402 Legislative Office Building Albany, NY 12248	(518) 455-5811
	District Office 12 Jay Street Schenectady, NY 12305	(518) 370-2812
109 <sup>th</sup> Assembly District	Robert G. Prentiss 523 Legislative Office Building Albany, NY 12248	(518) 455-5931
	District Office 315 Ushers Road Ballston Lake, NY 12019	(518) 877-7113
106 <sup>th</sup> Assembly District	Ron Canestrari 548 Legislative Office Building Albany, NY 12248	(518) 455-4474
Rensselaer County		
43 <sup>rd</sup> Senate District	Joseph L. Bruno 909 Legislative Office Building Albany, NY 12247	(518) 455-3191
	District Office 368 Broadway Saratoga Springs, NY 12866	(518) 583-1001
112 <sup>th</sup> Assembly District	Roy McDonald 531 Legislative Office Building Albany, NY 12248	(518) 455-5404
	District Office Washington County Municipal Bldg 383 Broadway Fort Edward, NY 12828	(518) 747-7098
108 <sup>th</sup> Assembly District	Pat M. Casale 320 Legislative Office Building Albany, NY 12248	(518) 455-5777
	District Office 234 So. Central Ave. Mechanicville, NY 12118	(518) 664-1043
106 <sup>th</sup> Assembly District	Ron Canestrari 548 Legislative Office Building Albany, NY 12248	(518) 455-4474

New York State Elected O  Location	Address	Telephone Number
Albany County	7.00.000	
46 <sup>th</sup> Senate District	Neil D. Breslin	(518) 455-2225
	414 State Capitol Building	
	Albany, NY 12247	
109 <sup>th</sup> Assembly District	Robert G. Prentiss	(518) 455-5931
j	523 Legislative Office Building	
	Albany, NY 12248	
	District Office	(518) 877-7113
	315 Ushers Road	
	Ballston Lake, NY 12019	
108 <sup>th</sup> Assembly District	Pat M. Casale	(518) 455-5777
	320 Legislative Office Building	
	Albany, NY 12248	
	District Office	(518) 664-1043
	234 So. Central Ave.	
to the state of th	Mechanicville, NY 12118	(710) 477 4470
104 <sup>th</sup> Assembly District	John J. McEneny	(518) 455-4178
	648 Legislative Office Building	
10ch 4 11 Division	Albany, NY 12248	(510) 455 4474
106 <sup>th</sup> Assembly District	Ron Canestrari	(518) 455-4474
	548 Legislative Office Building	
	Albany, NY 12248	
Columbia County		
41 <sup>st</sup> Senate District	Stephen M. Saland	(518) 455-2411
	609 Legislative Office Building	
	Albany, NY 12247	
	37	
	District Office	(845) 463-0840
	3 Neptune Road, Suite A19B	
	Poughkeepsie, NY 12601	
108 <sup>th</sup> Assembly District	Pat M. Casale	(518) 455-5777
·	320 Legislative Office Building	
	Albany, NY 12248	
	District Office	(518) 664-1043
	234 So. Central Ave.	
	Mechanicville, NY 12118	
toord		(710) 177 -:
103 <sup>rd</sup> Assembly District	Pat Manning	(518) 455-5177
	402 Legislative Office Building	
	Albany, NY 12248	
	D: 1: 1000	(510) 022 0004
	District Office	(518) 822-8904
	444 Warren Street	
	Hudson, NY 12534	
127 <sup>th</sup> Assembly District	Daniel L. Hooker	
121 Assembly District	Daniel L. 1100kei	

Location	Address	Telephone Number
Greene County		
•	James L. Seward 917 Legislative Office Building Albany, NY 12247	(518) 455-3131
127 <sup>th</sup> Assembly District	Daniel L. Hooker	
Dutchess County		
41 <sup>st</sup> Senate District	Stephen M. Saland 609 Legislative Office Building Albany, NY 12247	(518) 455-2411
	District Office 3 Neptune Road, Suite A19B Poughkeepsie, NY 12601	(845) 463-0840
40 <sup>th</sup> Senate District	Vincent L. Leibell, III 802 Legislative Office Building Albany, NY 12247	(518) 455-3111
	District Office 1441 Route 22, Suite 205 Brewster, NY 10509	(845) 279-3773
103 <sup>rd</sup> Assembly District	Pat Manning 402 Legislative Office Building Albany, NY 12248	(518) 455-5177
	District Office 444 Warren Street Hudson, NY 12534	(518) 822-8904
101 <sup>st</sup> Assembly District	Kevin A. Cahill 557 Legislative Office Building Albany, NY 12248	(518) 455-4436
	District Office Governor Clinton Bldg. Suite G-4 1 Albany Ave Kingston, NY 12401	(845) 338-9610
102 <sup>nd</sup> Assembly District	Joel M. Miller 772 Legislative Office Building Albany, NY 12248	(518) 455-5725
	District Office 3 Neptune Road Suite A19E Poughkeepsie, NY 12601	(845) 463-1635

Location	Address	Telephone Number
100 <sup>th</sup> Assembly District	Tom Kirwan 633 Legislative Office Building Albany, NY 12248	(518) 455-5762
	District Office 190 South Plank Road Newburgh, NY 12550	(845) 562-0888
Ulster County		
42 <sup>nd</sup> Senate District	John J. Bonacic 815 Legislative Office Building Albany, NY 12247	(518) 455-3181
	District Office 279 Main Street, Suite 202 New Paltz, NY 12561	(845) 255-9656
39 <sup>th</sup> Senate District	William J. Larkin, Jr. 612 Legislative Office Building Albany, NY 12247	(518) 455-2770
	District Office 1093 Little Britain Road New Windsor, NY 12553	(845) 567-1270
127 <sup>th</sup> Assembly District	Daniel L. Hooker	
101st Assembly District	Kevin A. Cahill 557 Legislative Office Building Albany, NY 12248	(518) 455-4436
	District Office Governor Clinton Bldg. Suite G-4 1 Albany Ave Kingston, NY 12401	(845) 338-9610
100 <sup>th</sup> Assembly District	Tom Kirwan 633 Legislative Office Building Albany, NY 12248	(518) 455-5762
	District Office 190 South Plank Road Newburgh, NY 12550	(845) 562-0888
Putnam County		
40 <sup>th</sup> Senate District	Vincent L. Leibell, III 802 Legislative Office Building Albany, NY 12247	(518) 455-3111
	District Office 1441 Route 22, Suite 205 Brewster, NY 10509	(845) 279-3773

New York State Elected C Location	Address	Telephone Number
90 <sup>th</sup> Assembly District	Sandy Galef 540 Legislative Office Building Albany, NY 12248	(518) 455-5348
	District Office 2 Church Street Ossining, NY 10562	(914) 941-1111
Orange County		
42 <sup>nd</sup> Senate District	John J. Bonacic 815 Legislative Office Building Albany, NY 12247	(518) 455-3181
	District Office 279 Main Street, Suite 202 New Paltz, NY 12561	(845) 255-9656
39 <sup>th</sup> Senate District	William J. Larkin, Jr. 612 Legislative Office Building Albany, NY 12247	(518) 455-2770
	District Office 1093 Little Britain Road New Windsor, NY 12553	(845) 567-1270
38 <sup>th</sup> Senate District	Thomas P. Morahan 848 Legislative Office Building Albany, NY 12247	(518) 455-3261
	District Office 158 Airport Executive Park Nanuet, NY 10954	(845) 425-1818
100 <sup>th</sup> Assembly District	Tom Kirwan 633 Legislative Office Building Albany, NY 12248	(518) 455-5762
	District Office 190 South Plank Road Newburgh, NY 12550	(845) 562-0888
96 <sup>th</sup> Assembly District	Nancy Calhoun 525 Legislative Office Building Albany, NY 12248	(518) 455-5441
	District Office 1002 World Tradeway Stewart International Airport New Windsor, NY 12553	(845) 564-1330

Location	Address	Telephone Number
Westchester County		
40 <sup>th</sup> Senate District	Vincent L. Leibell, III 802 Legislative Office Building Albany, NY 12247	(518) 455-3111
	District Office 1441 Route 22, Suite 205 Brewster, NY 10509	(845) 279-3773
37 <sup>th</sup> Senate District	Suzi Oppenheimer 515 Legislative Office Building Albany, NY 12247	(518) 455-2031
	District Office 222 Grace Church Street, 3rd Floor Port Chester, NY 10573	(914) 934-5250
35 <sup>th</sup> Senate District	Nicholas A. Spano 509 Legislative Office Building Albany, NY 12247	(518) 455-2231
	District Office 1 Executive Blvd. Yonkers, NY 10701	(914) 969-5194
92 <sup>nd</sup> Assembly District	Richard L. Brodsky 625 Legislative Office Building Albany, NY 12248	(518) 455-5753
	District Office 5 West Main Street Suite 205 Elmsford, NY 10523	(914) 345-0432
90 <sup>th</sup> Assembly District	Sandy Galef 540 Legislative Office Building Albany, NY 12248	(518) 455-5348
	District Office 2 Church Street Ossining, NY 10562	(914) 941-1111
92 <sup>nd</sup> Assembly District	Richard L. Brodsky 625 Legislative Office Building Albany, NY 12248	(518) 455-5753
	District Office 5 West Main Street Suite 205 Elmsford, NY 10523	(914) 345-0432

Location	Address	Telephone Number
93 <sup>rd</sup> Assembly District	Michael J. Spano	(518) 455-3662
	458 Legislative Office Building	
	Albany, NY 12248	
	District Office	(914) 779-8805
	35 East Grassy Sprain Rd.	(3 - 1) 7.13 - 0.00
	Yonkers, NY 10710	
Rockland County	10111015,111 10710	
38 <sup>th</sup> Senate District	Thomas P. Morahan	(518) 455-3261
	848 Legislative Office Building	
	Albany, NY 12247	
	71104119, 1(1 1221)	
	District Office	(845) 425-1818
	158 Airport Executive Park	(043) 423-1010
	Nanuet, NY 10954	
Octh Assault District	·	(510) 455 5441
96 <sup>th</sup> Assembly District	Nancy Calhoun	(518) 455-5441
	525 Legislative Office Building	
	Albany, NY 12248	
	D: 0.00	(0.45) 5 (4.1220
	District Office	(845) 564-1330
	1002 World Tradeway	
	Stewart International Airport	
	New Windsor, NY 12553	
94 <sup>th</sup> Assembly District	Alexander J. Gromack	(518) 455-5735
	845 Legislative Office Building	
	Albany, NY 12248	
	District Office	(845) 634-9791
	67 North Main Street	
	New City, NY 10956	
95 <sup>th</sup> Assembly District	Ryan Scott Karben	(518) 455-5118
ye Hademon Blance	939 Legislative Office Building	
	Albany, NY 12248	
	1	
	District Office	(845) 624-4601
	1 Blue Hill Plaza, Suite 1116	(6.5) 621 1661
	POB 1549	
	Pearl River, NY 10965	
Bronx Borough	1 can rever, 1v1 10705	
31 <sup>st</sup> Senate District	Eric T. Schneiderman	(518) 455-2041
51 Senate District	313 Legislative Office Building	(510) 155 2041
	Albany, NY 12247	
	Albany, N i 1224/	
	District Office	(212) 207 5012
	District Office	(212) 397-5913
	1841 Broadway, Room 608	
	New York, NY 10023	

Location	Address	Telephone Number
81 <sup>st</sup> Assembly District	Jeffrey Dinowitz 639 Legislative Office Building Albany, NY 12248	(518) 455-5965
	District Office 3107 Kingsbridge Avenue Bronx, NY 10463	(718) 796-5345
New York Borough		
29 <sup>th</sup> Senate District	Thomas K. Duane 415 Legislative Office Building Albany, NY 12247	(518) 455-2451
	District Office 494 Eighth Avenue, Suite 503 New York, NY 10001	(212) 268-1049
25 <sup>th</sup> Senate District	Martin Commor 408 Legislative Office Building Albany, NY 12247	(518) 455-2625
	District Office 250 Broadway, Suite 2011 New York, NY 10007-2356	(212) 298-5565
72 <sup>nd</sup> Assembly District	Adriano Espaillat 652 Legislative Office Building Albany, NY 12248	(518) 455-5807
	District Office 210 Sherman Avenue Suite A New York, NY 10034	(212) 544-2278
71 <sup>st</sup> Assembly District	Herman D. Farrell, Jr. 923 Legislative Office Building Albany, NY 12248	(518) 455-5491
	District Office 250 Broadway 22nd Floor New York, NY 10007	(212) 312-1441
	District Office 2541-55 Adam Clayton Powell Jr. Blvd. New York, NY 10039	(212) 234-1430
69 <sup>th</sup> Assembly District	Daniel J. O'Donnell 717 Legislative Office Building Albany, NY 12248	(518) 455-5603
	District Office 245 West 104th Street New York, NY 10025	(212) 866-3970

#### C. State Elected Officials

#### **New York State Elected Officials**

Location	Address	Telephone Number
67 <sup>th</sup> Assembly District	Scott Stringer 536 Legislative Office Building Albany, NY 12248	(518) 455-5802
	District Office 230 West 72nd Street Suite 2F New York, NY 10023	(212) 873-6368
75 <sup>th</sup> Assembly District	Richard N. Gottfried 822 Legislative Office Building Albany, NY 12248	(518) 455-4941
	District Office 242 West 27th Street New York, NY 10001	(212) 807-7900
66 <sup>th</sup> Assembly District	Deborah J. Glick 844 Legislative Office Building Albany, NY 12248	(518) 455-4841
	District Office 853 Broadway Suite 2120 New York, NY 10003	(212) 674-5153
64 <sup>th</sup> Assembly District	Sheldon Silver 932 Legislative Office Building Albany, NY 12248	(518) 455-3791
	District Office 250 Broadway Suite 2307 New York, NY 10007	(212) 312-1420

**New Jersey State Elected Officials** 

New Jersey State Elected Officials		
Location	Address	Telephone Number
Bergen & Hudson Counties		
39 <sup>th</sup> Legislative District	Senator Gerald Cardinale, DDS 350 Madison Ave Cresskill, NJ 07626	(201) 567-2324
	Assemblyman John E. Rooney 436 Old Hook Rd Emerson, NJ 07630	(201) 967-8910
	Assemblywoman Charlotte Vandervalk Suite E 220 Kinderkamack Rd Westwood, NJ 07675	(201) 666-0881
37 <sup>th</sup> Legislative District	Senator Byron M. Bayer 125 State St Hackensack, NJ 07601	(201) 343-3333

#### C. State Elected Officials

**New Jersey State Elected Officials** 

New Jersey State Elected Officials		
Location	Address	Telephone Number
	Assemblywoman Loretta Weinberg 545 Cedar Lane Teaneck, NJ 07666	(201) 928-0100
	Assemblyman Gordon M. Johnson 1 Engle St 2 <sup>nd</sup> Floor Englewood, NJ 07631	(201) 541-1118
38 <sup>th</sup> Legislative District	Senator Joseph Coniglio 205 Robin Rd Suite 216 Paramus, NJ 07652	(201) 576-9199
	Assemblywoman Rose Marie Heck 2 Mercer St Suite 5A Lodi, NJ 07644-1654	973-777-6344
	Assemblyman Matt Ahearn 305 Rte 17 S Unit 3-205 Paramus, NJ 07652	(201) 261-8228
32 <sup>nd</sup> Legislative District	Senator Nicholas J. Sacco 9060 Palisade Ave North Bergen NJ 07047	(201) 295-0200
	Assemblywoman Joan M. Quigley The Hamilton Park Foundry 242 10 <sup>th</sup> St Suite 101 Jersey City, NJ 07302	(201) 217-4614
	Assemblyman Anthony Impreveduto 400 Plaza Dr Secaucus, NJ 07094	(201) 864-3232
33 <sup>rd</sup> Legislative District	Senator Bernard F. Kenney 235 Hudson St Suite 1 Hoboken, NJ 07030	(201) 653-1466
	Assemblyman Albio Sires 303 W 58 <sup>th</sup> St West new York, NJ 07093	(201) 854-0900
	Assemblyman Rafael J. Fraguela 4808 Bergenline Ave Union City, NJ 07087	(201) 863-3355

#### C. State Elected Officials

**New Jersey State Elected Officials** 

Location	Address	Telephone Number
31 <sup>st</sup> Legislative District	Senator Joseph Charles	(201) 432-1400
	PO Box E	
	151 Martin Luther King Dr	
	Jersey City, NJ 07304	
	Assemblyman Joseph V. Doria	(201) 437-5150
	595 Broadway	
	Bayonne, NJ 07002	
	Assemblywoman Elba Perez-Cinciarelli	(201) 209-9499
	1738 Kennedy Blvd	
	Jersey City, NJ 07305	



# Federally Recognized Indian Nations/Tribes

#### D. Federally Recognized Indian Nations/Tribes

Federally Recognized Indian Nations Located in Region 2

Organization	Key Contact	Telephone
Cayuga Nation	Ms. Sharon LeRoy	(716) 532-4847
	PO Box 11	
	Versailles, NY 14168	
Oneida Indian Nation	Mr. Art Pierce	(315) 829-8300
	Environmental Management Unit	
	579 Main St	
	Oneida, NY 13421	
Onondaga Nation	Mr. James W. Ransom, Executive Director	(518) 358-3381
_	Haudenosaunee Environmental Task Force	
	PO Box 366	
	Rooseveltown, NY 13683	
Seneca Nation of Indians	Ms. Lisa Maybee, Director	(716) 532-0024/4900 x5471
	Environmental Protection Department	
	1508 Route 438	
	Irving, NY 14081	
St. Regis Mohawk Tribe	Mr. Ken Jock, Director	(518) 358-5937
	Environment Division	
	412 State Route 37	
	Akwesasne, NY 13655	
Stockbridge-Munsee Band of	Greg Bunker	(715) 793-4363
Mohicans*	Environmental Offices	
	W13817 County Road A	
	Bowler, WI 54416	
Tonawanda Band of Senecas	Ms. Mardell Sundown	(716) 542-4244
	7027 Meadville Road	
	Basom, NY 14013	
Tuscarora Nation	Mr. Neil Patterson, Director	(716) 297-5553
	Tuscarora Environmental Program	
	2045 Upper Mountain Rd	
	Sanborn, NY 14132	

<sup>\*</sup>Based in Region 5, but having a land interest in Region 2.



Cities, Towns, and Villages of the Upper Hudson River		
Location	Address	Telephone Number
WASHINGTON COUNTY		
Washington County	Board of Supervisors, Chair Donald Cummings 383 Broadway	(518) 746-2210
	Fort Edward, NY 12828	
Towns (Washington County	• .	(510) (20,0(0)
Argyle	Supervisor Andrew J. Williamson Municipal Building 41 Main St. Argyle, NY 12809	(518) 638-8681
Cambridge	Supervisor JoAnn Trinkle 505 County Route 59 Buskirk, NY 12028	(518) 677-5532
Dresden	Supervisor Robert S. Banks 218 Blue Goose Rd Whitehall, NY 12887	(518) 499-1237
Easton	Supervisor Daniel B. Shaw Windy Hill Rd Greenwich, NY 12834	(518) 695-4677
Fort Ann	Supervisor John D. Aspland 10544 State Rte 149 Fort Ann, NY 12827	(518) 746-9212
Fort Edward	Supervisor Merrilyn Pulver Town of Fort Edward 118 Broadway PO Box 127 Fort Edward, NY 12828	(518) 747-6563
Granville	Supervisor John R. Cosey Main St Granville, NY 12832	(518) 642-9243
Greenwich	Supervisor Donald B. Wilbur 2 Academy St Greenwich, NY 12834	(518) 692-7137
Hampton	Supervisor Leonard C. Reed 35 Queens Way Whitehall, NY 12887	(518) 282-9816
Hartford	Supervisor Henry Gallinari PO Box 214 Hartford, NY 12838	(518) 632-9151
Hebron	Supervisor Ken Talkington County Rte. 30 Salem, NY 12865	(518) 854-3146
Jackson	Supervisor Alan R. Brown 28 Main St Greenwich, NY 12834	(518) 692-2066
Kingsbury	Supervisor Terry B. Gould 210 Main St Hudson Falls, NY 12839	(518) 747-1118 x3007
Putnam	Supervisor John Lapointe Lower Rd Putnam Station, NY 12861	(518) 547-8317

	ges of the Upper Hudson River	
Location	Address	Telephone Number
Salem	Supervisor Bruce A. Ferguson PO Box 575 214 Main St	(518) 854-3277
White Creek	Salem, NY 12865 Supervisor Donald A. Cummings 3A Pine Lane Cambridge, NY 12816	(518) 677-8584
Whitehall	Supervisor Vernon Scribner 55 Becker Rd Whitehall, NY 12887	(518) 499-1535
Villages (Washington C		'
Fort Edward	Mayor Ed Ryan Village of Fort Edward 118 Broadway Fort Edward, NY 12828	(518) 747-4023
Hudson Falls	Mayor C. Michael Cronin Village of Hudson Falls 220 Main St Hudson Falls, NY 12839	(518) 747-5426
SARATOGA COUNTY		
	Board of Supervisors, Chair Robert Stokes 40 McMaster Street Ballston Spa NY 12020	(518) 885-2240
Cities (Saratoga County		
Mechanicville	Mayor Thomas Higgins City of Mechanicville 36 N Main St Mechanicville, NY 12118	(518) 664-8331
Saratoga Springs	Mayor Kenneth Klotz Saratoga Springs City Hall 474 Broadway Saratoga Springs, NY 12866	(518) 587-3550
Saratoga Springs	Supervisor Phillip Klien Supervisor Anthony Scirocco 40 McMaster St Ballston Spa, NY 12020	(518) 587-3550
Towns (Saratoga Count		-
Ballston	Supervisor Ray Callanan Town Hall 323 Charlton Road Ballston Spa, NY 12020	(518) 885-8502
Charlton	Supervisor Fred Acunto 784 Charlton Road Charlton, NY 12019	(518) 384-0152
Clifton Park	Supervisor Philip C. Barrett One Town Hall Plaza Clifton Park, NY 12065	(518) 371-6651
Corinth	Supervisor Richard Lucia 600 Palmer Avenue Corinth, NY 12822	(518) 654-9232

Location	ges of the Upper Hudson River Address	Telephone Number
	Supervisor Mary Ann Johnson	(518) 696-3789
Day	1650 North Shore Road	(318) 690-3789
	Hadley, NY 12835	
Edinburgh	Supervisor Jean Raymond	(518) 863-2034
Edinouign	47 Military Road	(318) 803-2034
	Edinburgh, NY 12134	
Galway	Supervisor Richard E. Weber, Jr.	(518) 882-6070
Galway	P.O. Box 219	(318) 882-0070
	5910 Sacandaga Rd	
	Galway, NY 12074	
Greenfield	Supervisor Robert A. Stokes	(518) 893-7432
Greenneid	P.O. Box10	(316) 893-7432
	Greenfield Center, NY 12833	
Hadley	Supervisor Thomas Mason	(518) 696-4797
Tradicy	4 Stony Creek Road	(310) 070-4777
	Hadley, NY 12835	
Halfmoon	Supervisor Kenneth DeCerce	(518) 371-7410
Tallilloon	111 Route 236	(310) 3/1-/410
	Halfmoon, NY 12065	
Malta	Supervisor David Meager	(518) 899-3434
Iviaita	2540 Rt 9	(310) 077-3434
	Malta, NY 12020	
Milton	Supervisor Louis Gnip	(518) 884-2766
Wilton	503 Geyser Road	(310) 004 2700
	Ballston Spa, NY 12020	
Moreau	Supervisor Harry Gutheil, Jr.	(518) 792-1802
Moreau	62 Hudson St	(310) 732 1002
	South Glens Falls, NY 12803	
Northumberland	Supervisor Edgar King	(518) 792-9179
1,01,010,010,010	PO Box 128	(613) /32 31/3
	Catherine St	
	Gansevoort, NY 12831	
Providence	Supervisor Richard C. Hunter	(518) 882-9733
	7187 Barkersville Rd	(6 3 5) 3 5 2 3 7 5 5
	Middle Grove, NY 12850	
Saratoga	Supervisor Robert F. Hall	(518) 587-3550
	40 McMaster St	(* - 1) - 1 - 1 - 1
	Ballston Spa, NY 12020	
Stillwater	Supervisor Paul "Butch" Lilac	(518) 664-6148
	Town Hall	,
	PO Box 700	
	66 East St	
	Mechanicville, NY 12118	
Waterford	Supervisor John E. Lawler	(518) 235-8184
	65 Broad Street	
	Waterford, NY 12188	
Wilton	Supervisor Arthur J. Johnson	(518) 587-1939
	22 Traver Road	
	Wilton, NY 12831	

	ges of the Upper Hudson River	
Location	Address	Telephone Number
Villages (Saratoga Cour		
Ballston Spa	Mayor John P. Romano	(518) 885-5711
	66 Front St., Ballston Spa, NY 12020	
Corinth	Mayor Ed Von Seggern	(518) 654-7332
	260 Main St	
	Corinth, NY 12822	
Galway	Mayor William Hyde	(518) 882-6070
	PO Box 216	
D 17 1	Galway, NY 12074	(510) 000 2000
Round Lake	Mayor Dixie Sacks	(518) 899-2800
	49 Burlington Ave	
	PO Box 85	
0.1 1 '11	Round Lake, NY 12151	(510) (05 2001
Schuylerville	Mayor John Sherman	(518) 695-3881
	P.O. Box 56	
	35 Spring St	
South Glens Falls	Schuylerville, NY 12871  Mayor Robert Phinney	(518) 793-1455
South Giens Fans	46 Saratoga Ave	(318) /93-1433
	South Glens Falls, NY 12803	
Stillwater	Mayor Ernest W. Martin, Sr.	(518) 664-3298
Stillwater	P.O. Box 507	(318) 004-3298
	1 School St	
	Stillwater, NY 12170	
Waterford	Shiff atol, 141 12170	(518) 235-7737
Victory	Mayor George Sullivan	(518) 695-3808
	P.O. Box 305	(610) 010 0010
	Victory Mills, NY 12884	
<b>RENSSELAER COUNTY</b>		
	County Executive	(518) 270-2900
	Kathleen M. Jimino	
	5th Floor, Ned Pattison Government Center	
	Troy, NY 12180	
Cities (Rensselaer Coun	nty)	
City of Rensselaer	Mayor Mark G. Pratt	(518) 462-9511
	Rensselaer City Hall	
	505 Broadway	
	Rensselaer, NY 12144	
City of Troy	Mayor Mark Pattison	(518) 270-4401
	Troy City Hall	
	1 Monument Square	
	Troy, NY 12180	
Towns (Rensselaer Cou		(510) (50 00 (1)
Town of Berlin	Supervisor	(518) 658-9344
	P.O. Box 307	
T (D : 1	Berlin, NY 12022	(510) 270 24(1.7. +122
Town of Brunswick	Supervisor Phillip Herrington	(518) 279-3461 Ext.100
	308 Town Office Rd	
	Troy, NY 12180	

Cities, Towns, and Villages of the Upper Hudson River		
Location	Address	Telephone Number
Town of East Greenbush	Supervisor Robert A. Angelini	(518) 477-4775
	Town Hall	
	225 Columbia Tpke	
	Rensselaer, NY 12144	
Town of Grafton	Supervisor Tyler Sawyer	(518) 279-3565
	Grafton Town Hall	
	PO Box G	
	Grafton, NY 12082	
Town of Hoosick	Supervisor	(518) 686-4571
	Hoosick Town Clerk's Office	
	80 Church St	
	Hoosick Falls, NY 12090	
Town of Nassau	Supervisor Carol Sanford	(518) 766-3559
	29 Church St	
	Nassau, NY 12123	
Town of North Greenbush	Supervisor Paul Tazbir, Jr.	(518) 283-5313
	Town Office	
	2 Douglas St	
	Wynantskill, NY 12198	
Town of Petersburgh	Supervisor James Hubbard	(518) 658-3777
٥	P.O. Box 52	
	Petersburgh, NY 12138	
Town of Pittstown	Supervisor Tom Salisbury	(518) 753-4222
	P.O. Box 93	
	Church Hill Rd	
	Johnsonville, NY 12094	
Town of Poestenkill	Supervisor Tom Sladin	(518) 283-5100
	Town Hall	
	38 Davis Drive	
	PO Box 210	
	Poestenkill, NY 12140	
Town of Sand Lake	Supervisor Steve Robelotto	(518) 674-2344
	Town Hall	
	PO Box 273	
	8428 NY 66	
	Sand Lake, NY 12153	
Town of Schaghticoke	Supervisor Jean Carlson	(518) 753-6915
	Town Hall	
	290 Northline Dr	
	Melrose, NY 12121	
Town of Schodack	Supervisor Eileen Natoli	(518) 477-7918
	Town Hall	
	1777 Columbia Tpke	
	Castleton, NY 12033	
Town of Stephentown	Supervisor Michael Angley	(518) 733-6178
<b>r</b>	1127 NY 43	()
	Stephentown, NY 12168	

Cities, Towns, and Villages of the Upper Hudson River		
Location	Address	Telephone Number
Villages (Rensselaer County)		
Village of Castleton-On-Hudson	Mayor Robert Sancomb Village Office P.O. Box 126 85 S Main St Castleton-on-Hudson, NY 12033	(518) 732-2211
Village of East Nassau	Mayor Village Office P.O. Box 268 East Nassau, NY 12062	(518) 794-0289
Village of Hoosick Falls	Mayor Laura Reynolds Village Office 24 Main St Hoosick Falls, NY, 12090	(518) 686-7072
Village of Nassau	Mayor Robert Severance Village Hall 40 Malden St. P.O. Box 452 Nassau, NY 12123	(518) 766-3044
Village of Schaghticoke	Mayor H. Charles Wanko Village Office Municipal Building 163 Main St PO Box 187 Schaghticoke, NY 12154	(518) 753-6100
Village of Valley Falls	Mayor Village Office 11 Charles St Valley Falls, NY 12185	(518) 753-6230
ALBANY COUNTY		
	County Executive Michael G. Breslin Albany County Hall 112 State Street, Room 200 Albany, New York 12207	(518) 447-7040
Cities (Albany County)		
Albany	Mayor Gerald D. Jennings City Hall, Room 103 Albany, NY 12207	(518) 434-5100
Cohoes	Mayor John T. McDonald III Cohoes City Hall 97 Mohawk Street Cohoes, New York 12047	(518) 233-2119
Watervliet	Mayor Robert D. Carlson 2 15th Street Room 3, City Hall Watervliet, New York 12189	(518) 270-3815

Cities, Towns, and Villages of the Upper Hudson River		
Location	Address	Telephone Number
Towns (Albany County)		
Berne	Supervisor	(518) 872-1332
	32 West Shore Drive	
	Town Hall, East Berne NY, 12059	
Guilderland	Supervisor Kenneth Runion	(518) 356-1980
	Guilderland Town Hall	
	P.O. Box 339	
	Guilderland, NY 12084	
Bethlehem	Supervisor Sheila Fuller	(518) 439-4955
	Bethlehem Town Hall	
	445 Delaware Avenue	
	Delmar, NY 12054	
Knox	Supervisor Michael Hammond	(518) 872-2551
	Town Offices	
	P.O. Box 116	
	Knox, NY 12107	
Coeymans	Supervisor Joe Scalzo	(518) 756-6006
	18 Russell Avenue	
	Ravena, NY 12143	
New Scotland	Supervisor Ed Clark	(518) 439-4889
	New Scotland Town Hall	
	2029 New Scotland Road	
	Slingerlands, NY. 12159	
Colonie	Supervisor Mary Brizzell	(518) 783-2728
	Memorial Town Hall	
	PO Box 508	
	Newtonville, New York 12128	
Rensselaerville	Supervisor Robert Lansing	(518) 797-3798
	Rensselaerville Town Hall	
	87 Barger Road	
	Medusa, NY 12120	
Green Island	Supervisor Rachel Perfetti	(518) 273-0661
	Green Island Town Offices	
	69 Hudson Ave	
	Green Island, NY 12183	
Westerlo	Supervisor Richard Rapp	(518) 797-3111
	Town of Westerlo	
	PO Box 148	
	Westerlo, NY 12193	
Villages (Albany County)		
Altamont	Mayor Paul DeSarbo	(518) 861-8554
	Altamont Village Offices	
	115 Main St	
	Altamont, NY 12009	
Colonie	Mayor Frank Leak	(518) 869-7562
	Colonie Village Hall	
	2 Thunder Rd	
	Albany, NY 12205	
Green Island	Mayor Ellen McNulty-Ryan	(518) 273-2201
	Green Island Village Offices	
	20 Clinton St	
	Green Island, NY 12183	

	ges of the Upper Hudson River	
Location	Address	Telephone Number
Menands	Mayor John Bishop	(518) 434-2922
	Menands Village Offices	
	250 Broadway	
	Albany, NY 12204	
Ravena	Mayor John Bruno	(518) 756-8233
	Ravena Village Offices	
	15 Mountain Rd	
	Ravena, NY 12143	
Voorheesville	Mayor John J. Stevens, Jr.	(518) 765-2692
	Voorheesville Village Office	
	PO Box 367	
	Voorheesville, NY 12186	
Cities, Towns, and Villages	s of the Lower Hudson River	
(Limited to localities borde	ring the Hudson River)	
COLUMBIA COUNTY		
	Board of Supervisors	(518) 828-1527
	Chairman: Gerald Simons	
	401 State St	
	Hudson NY 12534	
Cities (Columbia Count	ry)	
Hudson	Mayor Richard Scalera	(518) 828-7217
	Hudson City Hall	
	520 Warren Street	
	Hudson NY 12534	
Towns (Columbia Cour	nty)	·
Clermont	Supervisor Bernard Broast	(518) 537-6868
	Clermont Town Hall	
	1795 Route 9	
	Clermont NY 12526	
Germantown	Supervisor George Sharpe	(518) 537-6687
	Germantown Town Hall	
	50 Palatine Park Road	
	Germantown, NY 12526	
Greenport	Supervisor Allan Miller	(518) 828-4656
•	Greenport Town Hall	
	Town Hall Drive	
	Hudson NY 12534	
Stockport	Supervisor Leo Pulcher	(518) 828-9389
•	Stockport Town Hall	
	2787 Atlantic Avenue	
	Hudson NY 12534	
Stuyvesant	Supervisor Todd Grenci	Supervisor / Mayor 799-6801
•	5 Sunset Drive	
	Stuyvesant NY 12173	
DUTCHESS COUNTY		
	County Executive	(845) 486-2000
	William R. Steinhaus	()
	22 Market St	
	Poughkeepsie, NY 12601	

	ges of the Upper Hudson River	
Location	Address	Telephone Number
Cities (Dutchess County		
Beacon	Mayor Clara Gould One Municipal Plaza Suite One Beacon, NY 12508	(845) 838-5000
Poughkeepsie	Mayor Colette LaFuente PO Box 300 Poughkeepsie, NY 12602	(845) 451-4055
Towns (Dutchess Coun		'
Fishkill	Supervisor Joan Pagones 807 Route 52 Fishkill, NY 12524	(845) 831-7800
Hyde Park	Supervisor Pompey DeLafield 4383 Albany Post Rd Hyde Park, NY 12538	(845) 229-2103
Poughkeepsie	Supervisor Joe Davis One Overocker Rd Poughkeepsie, NY 12603	(845) 485-3603
Red Hook	Supervisor Gil Feather 7340 South Broadway Red Hook, NY 12571	(845) 758-4606
Rhinebeck	Supervisor Dennis McGuire 80 East Market St Rhinebeck, NY 12572	(845) 876-3409
Wappinger	Supervisor Joseph Ruggerio 20 Middlebush Rd Wappinger Falls, NY 12590	(845) 297-5771
Villages (Dutchess Cou		
Fishkill	Mayor James Miccio 1095 Main St Fishkill, NY 12524	(845) 897-4430
Red Hook	Mayor David Cohen 7467 South Broadway Red Hook, NY 12571	(845) 758-1081
Rhinebeck	Mayor John Costa 76 East Market St Rhinebeck, NY 12572	(845) 876-7015
Wappinger Falls	Mayor Mary A. Ross 2628 South Ave Wappinger Falls, NY 12590	(845) 297-8773
GREENE COUNTY		
	County Administrator Douglas J. Brewer 288-292 Main Street P.O. Box 467 Catskill, NY 12414	(518) 943-3080
Towns (Greene County)		
Athens	Supervisor Albert Salvino Athens Town Clerk Office 2 1st St # 1 Athens, NY 12015	(518) 945-1052

Location	es of the Upper Hudson River Address	Tolonhono Number
		Telephone Number
Catskill	Supervisor Joseph Izzo	(518) 943-2141
	Catskill Town Offices	
	439 Main St	
	Catskill, NY 12414	(212) 221
Coxsackie	Supervisor John Flach	(518) 731-2727
	16 Reed St	
	Coxsackie, NY 12051	
New Baltimore	Supervisor David Louis	(518) 756-6671
	Town Offices	
	Route 51	
	Hannacroix, NY 12087	
<b>Villages (Greene County</b>		
Athens	Mayor David Riley	(518) 945-1551
	Athens Village Clerk	
	2 1st St	
	Athens, NY 12015	
Catskill	President Patricia Delanoy	(518) 943-3830
	422 Main St	(3 3) 3 3 3 3 3
	Catskill, NY 12414	
Coxsackie	Mayor Henry Rasch	(518) 731-2718
Consucric	119 Mansion St	(310) 731 2710
	Coxsackie, NY 12051	
ULSTER COUNTY	COASackie, IVI 12031	
OLOTER COUNTY	County Administrator	(845) 340-3800
	William Darwak	(843) 340-3800
	County Office Building, 6th Floor PO Box 1800	
0'4' (     - 4 0 4 - )	Kingston, NY 12402	
Cities (Ulster County)	No. 1. C. W.	(0.45) 221 0000
Kingston	Mayor James Sottioe	(845) 331-0080
	420 Broadway	
	Kingston, NY 12401	
Towns (Ulster County)		
Saugerties	Supervisor Greg Helsmoortel	(845) 246-2809
	4 High St	
	Saugerties, NY 12477	
Ulster	Supervisor Fred J. Wadola	(845) 382-2765
	1 Town Hall Dr	
	Lake Katrine, NY 12449	
Kingston	Supervisor Dennis Weissl	(845) 336-8853
	906 Sawkill Rd	
	Kingston, NY 12401	
Esopus	Supervisor Ray Rice	(845) 331-3709
-	174 Broadway	
	PO Box 700	
	Port Ewen, NY 12466	
Lloyd	Supervisor Robert Shepard	(845) 691-8011
· <b>J</b> ·	12 Church St	(,
	Highland, NY 12528	
Marlborough	Supervisor Thomas Coupart	(845) 795-5100
man lootough	PO Box 305	(073) 773 3100
	Milton, NY 12547	
	WIIIWII, IN I 12347	

Cities, Towns, and Village	es of the Upper Hudson River	
Location	Address	Telephone Number
Villages (Ulster County)		
Saugerties	Mayor Robert Yerick	(845) 246-2321
	43 Partition St	
	Saugerties, NY 12477	
PUTNAM COUNTY		
	Robert J. Bondi	(845) 225-3641, ext. 200
	County Executive	
	Putnam County Office Building	
	40 Gleneida Avenue, 3rd Floor	
Towns (Butness Country)	Carmel, New York 10512	
Towns (Putnam County)	Garage Garage 1 I Garage	(945) 52( 2290
Putnam Valley	Supervisor Carmelo J. Santos	(845) 526-3280
	Putnam Valley Town Clerk 265 Oscawana Lake Rd, Putnam Valley,	
	NY 10579	
Philipstown	Supervisor William Mazzuca	(845) 265-5200
Timpstown	238 Main St	(843) 203-3200
	Cold Spring, NY 10516	
Villages (Putnam County)		
Nelsonville	Mayor William Merando	(845) 265-2500
reisonvine	Village Of Nelsonville	(043) 203 2300
	258 Main St	
	Cold Spring, NY 10516	
Cold Spring	Mayor Anthony Phillips	(845) 265-3611
Cold Spring	Cold Spring Mayor's Office	(813) 203 3011
	85 Main St	
	Cold Spring, NY 10516	
ORANGE COUNTY	1 27	
	County Executive	(845) 291-2700
	Edward Diana	
	Orange County Government Center	
	255 Main Street	
	Goshen, New York 10924	
Cities (Orange County)		
Newburgh	Mayor Andrew Marino	(845) 569-7301
	83 Broadway	
	Newburgh, NY 12550	
Towns (Orange County)		
Newburgh	Supervisor Wayne Booth	(845) 564-4552
	1496 Route 300	
	Newburgh, NY 12550	
Cornwall	Supervisor James Sallami	(845) 534-9100
	183 Main St	
	Cornwall, NY 12518	(0.15) 115 2222
Highlands	Supervisor Thomas Murphy	(845) 446-3398
	254 Main St	
	Highland Falls, NY 10928	
Woodbury	Woodbury Supervisor	
	Route 32	
	Highland Mills, NY 10930	

Cities, Towns, and Villages	of the Upper Hudson River	
Location	Address	Telephone Number
Villages (Orange County)		
Cornwall-On-Hudson	Mayor Ed Moulton	(845) 534-4200
	325 Hudson St	
	Cornwall On Hudson, NY 12520	
Highland Falls	Mayor Joe D'Onofrio	(845) 446-3400
	303 Main St	
W	Highland Falls, NY 10928	
WESTCHESTER COUNTY		244 225 225
	Andrew J. Spano	914-995-8353
	County Executive	
	Michaelian Office Building White Plains,	
Oiting MM atabastan Occupt	NY 10601	
Cities (Westchester County	•	(014) 727 (005
Peekskill	Peekskill City Office	(914) 737-6985
	820 Lindbergh Pl	
Yonkers	Peekskill, NY 10566	(914) 377-6300
YONKERS	Mayor John Spencer	(914) 377-6300
	40 S Broadway # 2 Yonkers, NY 10701	
Towns (Mostobostor Count		
Towns (Westchester Count Cortlandt	Supervisor Linda Puglisi	(914) 734-1086
Cortianat	1 Heady St	(914) /34-1080
	Cortlandt Manor, NY 10567	
Ossining	Supervisor John Chervokas	(914) 762-6000
Ossining	16 Croton Ave	(914) 702-0000
	Ossining, NY 10562	
Dobbs Ferry	Administrator Mary Alice Barnett	(914) 693-2203
2000310119	112 Main St	(311) 033 2203
	Dobbs Ferry, NY 10522	
Villages (Westchester Cour		
Croton-on-Hudson	Mayor Robert Elliott	(914) 271-4781
	1 Van Wyck St	
	Croton On Hudson, NY 10520	
Ossining	Mayor John Perillo	(914) 941-3554
2	16 Croton Ave	
	Ossining, NY 10562	
Tarrytown	Mayor Paul James	(914) 631-1652
•	21 Wildey St	
	Tarrytown, NY 10591	
Irvington	Mayor Dennis Flood	(914) 591-7070
	85 Main St	
	Irvington, NY 10533	
ROCKLAND COUNTY		
	County Executive	(845) 638-5122
	C. Scott Vanderhoef	
	Office of the County Executive	
	11 New Hempstead Rd.	
	New City, NY 10956	

Location	ges of the Upper Hudson River Address	Telephone Number
Towns (Rockland Count		relephone Number
Clarkstown	Supervisor Charles Holbrook	(845) 639-2050
Ciaikstowii	10 Maple Ave	(843) 039-2030
	New City, NY 10956	
Orangetown	Thom Kliener	(845) 359-5100
Orangetown	26 Orangeburg Rd	(843) 339-3100
	Orangebung Ru Orangebung NY 10962	
Villages (Rockland Coun		
West Haverstraw	Mayor Ed Zugibe	(845) 947-2800
west naverstraw	130 Samsondale Ave	(843) 947-2800
	West Haverstraw, NY 10993	
Managh		(945) 259 0220
Nyack	Mayor John Shields	(845) 358-0229
	9 N Broadway	
D'	Nyack, NY 10960	(045) 250 1717
Piermont	Mayor Ed Traynor 478 Piermont Ave	(845) 359-1717
NEW YORK OITY	Piermont, NY 10968	
NEW YORK CITY		(510) 500 0500
Bronx Borough	Adolfo Carrion, Jr.	(718) 590-3500
	Bronx Borough President	
	851 Grand Concourse	
	Bronx, NY 10451	
Manhattan Borough	C. Virginia Fields	(212) 669-8300
	Manhattan Borough President	
	1 Centre St	
	New York, NY 10007	
BERGEN COUNTY, NJ		
	William Schuber	(201) 336-7296
	County Executive	
	One Bergen County Plaza	
	County Administration Building	
	Hackensack, NJ 07601-7076	
<b>HUDSON COUNTY, NJ</b>		
	Bernard Hartnett, Jr.	(201) 795-6224
	County Executive	
	583 Newark Avenue	
	Justice Brennan Courthouse	
	Jersey City, NJ 07306-2301	



Stakeholder Groups

Organization	Contact	Telephone Number
Adirondack School of Northeastern NY 5158 County Route 113	Ms. Marlene Bissell, Director	(518) 695-5294
Greenwich, NY 12834		/
Adirondack Regional Chamber of Com-	Ms. Barbara Sweet, Government Affairs	(518) 798-1761 x225
merce	and Special Projects Manager	
5 Warren St		
PO Box 158		
Glens Falls, NY 12801	1	(510) 100 5501
Albany Central Federation of Labor	Mr. Jeff Stark, President	(518) 489-5791
890 Third Street		
Albany, New York 12206	N. T. T. 1	(510) 421 1400
Albany-Colonie Regional Chamber of	Ms. Lyn Taylor	(518) 431-1400
Commerce		
107 Washington Ave		
Albany, NY 12210	Ma Michael Danelin Allegare Court E	(510) 447 7040
Albany County Executive	Mr. Michael Breslin, Albany County Ex-	(518) 447-7040
Albany County Hall 112 State Street, Room 200	ecutive	
Albany, NY 12207		
•	Mr. I. Eric Cohonen Hadeen Divon Novi	(945) 990 4101 206
American Heritage River Initiative PO Box 308	Mr. J. Eric Scherer, Hudson River Navi-	(845) 889-4101 x306
	gator	
Staatsburg, NY 12580 American Waterworks Association	Ms. Marian Potter-Orr, Executive Direc-	Toll Free
New York Section Office	tor	(866)-NYS-AWWA
PO Box 9	tor	(000)-N13-AWWA
Syracuse, NY 13211-0009		
Appalachian Mountain Club *	Mr. Joe Gardner, Conservation Commit-	(518) 439-1074
Mohawk Hudson Chapter	tee Chair	(310) 437 1074
68 Carson Road	tee chan	
Delmar, NY 12054		
Arbor Hill Environmental Justice *	Mr. Aaron Mair	(518) 463- 9760
2000 Henry Johnson Boulevard	THE THEORY WAS	(510) 105 5700
Albany, NY 12210		
Beacon Sloop Club	Ms. Phyllis Newham	
P.O. Box 527		
Beacon, NY 12508		
info@beaconsloopclub.org		
Citizen Environmentalists Against Sludge	Mr. Tim Havens, Sr., President	(518) 747-4837
Encapsulation (CEASE)	Ms. Judy Schmidt-Dean, Vice President	
PO Box 388	Mr. Ennio Ruggi, Secretary	
Hudson Falls, NY 12839	Mrs. Jane Havens, Treasurer	
Citizens Campaign for the Environment	Mr. Erik Du Mont	(518) 434-8171
Capital Region/North Country		
170 Washington Ave., 3 <sup>rd</sup> Floor		
Albany, N.Y. 12210		
Environmental Advocates of New York	Mr. David Higby	(800) SAVE-NYS or
353 Hamilton Street	Mr. Jeff Jones	(518) 462-5526
Albany, NY 12210		
Farmers Against Irresponsible Remediation	Mr. Charles Hanehan, President	(518) 587-5754
(FAIR)	Mr. Bill Peck, Welcome Stock Farm	(518) 695-6308
Friends of a Clean Hudson	Ms. Janet MacGillivray,	(718) 768-7131
	Chairperson	1

**Stakeholder Groups** 

Stakeholder Groups		Tolombono
Organization	Contact	Telephone Number
Glens Falls Building & Construction Trades	Mr. Phil Tucker, President	(518) 761-0034
Council		
PO Box 1238		
S. Glens Falls, NY 12803		
Glens Falls Central Labor Council	Mr. Tom Capone, President	(518) 781-1900 x228
28 Thomson Avenue		
Glens Falls, NY 12801		
Hackensack Riverkeeper, Inc.	Mr. Bill Sheehan	(201) 968-0808
231 Main Street		
Hackensack, NJ 07601-7304		
Hudson River Citizens Along the River's	Mr. Richard Fuller	(518) 747-2002
Edge (CARE)		
119 Main St		
Fort Edward, NY 12828		
Hudson River Fishermen's Association	Mr. Gil Hawkins, Environmental Issues	
PO Box 421	Project Chairman	
Cresskill, NJ 07626	Mr. Chas Stamm, Environmental Issues	
www.hrfanj.org	Project Chairman	(0.45) 454 5450
Hudson River Sloop Clearwater *	Mr. Andy Mele, Executive Director	(845) 454-7673
112 Little Market St.	Ms. Manna Jo Greene, Director, Envi-	
Poughkeepsie, NY 12601	ronmental Action Department	
	Mr. Tim Sweeney, Environmental Action	
N. IB B. C. C. Th	Associate	(212) 727 2700
Natural Resources Defense Council * 40 West 20 <sup>th</sup> Street	Ms. Kathy Parrent	(212) 727-2700
New York, NY 10011	M. I.C.Williams Associate Diseases 0	(510) 42( 0405
New York Farm Bureau Route 9W	Mr. Jeff Williams, Associate Director &	(518) 436-8495
P.O. Box 992	Legislative Coordinator	
Glenmont, NY 12077-0992		
New York Public Interest Research Group *	Ms. Laura Haight	(518) 436-0876 x258
107 Washington Avenue	Wis. Laura Haight	(316) 430-06/0 X236
2 <sup>nd</sup> Floor		
Albany, New York 12210		
NY Rivers United *	Mr. Bruce Carpenter	(315) 339-2097
PO Box 1460	Wir. Bruce Carpenter	(313) 339-2097
Rome, NY 13442		
NY/NJ Baykeeper	Mr. Andy Willner	(732) 291-0176
Building 18, Sandy Hook	Wit. Andy Willier	(732) 291-0170
Highlands, NJ 07732		
NYS AFL-CIO	Mr. Denis Hughes, President	(518) 436-8516
Albany Office	Wir. Dellis Hughes, Hesident	(310) 430-0310
100 South Swan St		
Albany, NY 12210-1939		
NYS AFL-CIO	Mr. Denis Hughes, President	(212) 777-6040
New York City	Tables, Fredami	(=1=) , , , , 00 10
48 East 21 <sup>st</sup> – 12 <sup>th</sup> Floor		
New York, NY 10010		
NYS AFL-CIO	Mr. Mike Keenan, President	(518) 402-8376
Troy Area Labor Council	, 1 1 1 1 1 1 1 1 1 1 1 1 1 1 1 1 1 1 1	(2.2) 102 0570
43 Madonna Lake Road		
Cropseyville, NY 12052		

**Stakeholder Groups** 

Stakeholder Groups		Telephone
Organization	Contact	Number
NYS Building and Construction trades Council 71 W. 23 <sup>rd</sup> St Suite 501-03 New York, NY 10010	Mr. Edward Malloy, President, Greater NYC Building Trades Council	(212) 647-0700
Rensselaer County Regional Chamber of Commerce 31 Second St. Troy, NY 12180	Ms. Linda Hamilton, President	(518) 274-7020
Renssealer County Executive 5 <sup>th</sup> Floor, Ned Pattison Government Center Troy, NY 12180	Ms. Kathleen Jimino, Rensselaer County Executive	(518) 270-2900
Riverkeeper * P.O. Box 130 Garrison, NY 10524	Mr. Alex Matthiessen Ms. Janet Macgillivray, Senior Project Attorney	(845) 424-4149 (800) 21-RIVER
Saratoga County Board of Supervisors 40 McMaster Street Ballston Spa NY 12020	Mr. Robert Stokes, Chairman	(518) 885-2240
Saratoga County Chamber of Commerce 28 Clinton St., 2 <sup>nd</sup> Floor Saratoga Springs, NY 12866	Mr. Joseph W. Dalton, Jr., President	(518) 584-3255
Saratoga County Environmental Management Council (EMC) 50 West High St Ballston Spa, NY 12020	Mr. Dave Adams Mr. George Hodgson	(518) 884-4778
Saratoga County Labor Council, AFL-CIO 36 Briarhurst Drive Gansevoort, NY 12831	Mr. Cliff Brosnan, President	(518) 581-3568
Scenic Hudson * One Civic Center Plaza Suite 200 Poughkeepsie, NY 12601	Mr. Rich Schiafo Environmental Projects Manager	(845) 473-4440
Sierra Club, Atlantic Chapter * 85 Washington St Saratoga Springs, NY 12866	Mr. Chris Ballantyne, Senior Regional Representative	(518) 587-9166
Trieste & Associates 324 Lake Ave Saratoga Springs, NY 12866	Ms. Marion Trieste	(518) 584-7817
Washington County Board of Supervisors Washington County Municipal Building 383 Broadway Fort Edward, NY 12828	Mr. Donald Cummings, Chairman	(518) 746-2210
Washington County Farm Bureau	Mr. Tom Borden Mr. John Lincoln	(518) 753-4341 (518) 436-8495

<sup>\*</sup> Friends of a Clean Hudson coalition members.

**Community Task Forces/ Committees** 

Governor's Task Force on Dredging	Representative	Telephone
Rensselaer Polytechnic Institute	Mr. Arthur Sanderson	(518) 276-4837
Mr. Arthur Sanderson	Rensselaer Polytechnic Institute	
Lamont Doherty Earth Observatory	Mr. Arthur Lerner-Lam	(845) 365-8356
Mr. John Mutter	Columbia University	

**Community Task Forces/ Committees** 

Community Task Forces/ Committees		
NYS Department of Health	Mr. Ron Tramontano	(518) 402-7500
Dr. Antonia Novella	NYS DOH	
NYS Ag & Markets	Ms. Ruth Moore	(518) 457-2771
Mr. Nathan Rudgers	NYS Dept. of Agriculture	
Friends of a Clean Hudson	Mr. Chris Ballantyne	(518) 587-9166
Mr. Ned Sullvian	Sierra Club, Atlantic Chapter	
NYS AFL-CIO	Ms. Suzy Ballantyne	(518) 436-8516
Mr. Denis Hughes	NYS AFL-CIO	
NY Farm Bureau	Mr. Jeff Williams	(518) 431-5373
Mr. John Lincoln	NY Farm Bureau	
Adirondack Regional Chamber of Com-	Ms. Barbara Sweet	(518) 798-1761
merce – Mr. James Berg **	ARCC	
Washington County Board of Supervisors –	Ms. Merrilyn Pulver	(518) 747-6563
Mr. Donald Sullivan *	Town of Fort Edward	
Saratoga County Board of Supervisors –	Mr. Paul Lilac	(518) 664-6148
Mr. Robert Hall **	Town of Stillwater	
NYS Senate	Mr. Darren Suarez	(518) 455-3413
Senator Joseph Bruno	Senator Bruno's Office	
US Congress	Mr. Nick Caimano **	(518) 587-9800
Congressman John Sweeney	Congressman Sweeney's Office	
NYS Assembly	Assemblyman Sheldon Silver	(518) 455-3791
Assemblyman Sheldon Silver	Speaker	
NYS Department of Environmental Con-	Ms. Erin Crotty	(518) 402-8532
servation – Ms. Erin Crotty	Comissioner, NYS DEC	
NYS Department of Environmental Con-	Ms. Susan Taluto **	(518) 402-8559
servation – Ms. Susan Taluto **	Deputy Commissioner, (RETIRED) NYS	
	DEC	
NYS Department of Environmental Con-	Mr. Bill Daigle	(518) 402-9768
servation – Mr. Bill Daigle	NYS DEC	
** to be updated		
Saratoga County PCB Dredging Comn	nittee	
Town of Stillwater	Mr. Paul Lilac – Chairman	(518) 664-6148
	Town Hall	
	PO Box 700	
	66 East St	
	Mechanicville, NY 12118	
Town of Waterford	Mr. John Lawler	(518) 235-8184
	65 Broad Street	
	Waterford, NY 12188	
Town of Northumberland	Mr. Edgar King	(518) 792-9179
	PO Box 128	
	Catherine St	
	Gansevoort, NY 12831	
Town of Saratoga	Mr. Robert Hall	(518) 885-2240
	40 McMaster St	
	Ballston Spa, NY 12020	
Town of Corinth		(518) 654-9232
	Mr. Richard Lucia	(318) 634-9232
	600 Palmer Ave	(318) 634-9232
	600 Palmer Ave Corinth, NY 12822	(318) 634-9232
Saratoga County PCB Dredging Comn	600 Palmer Ave Corinth, NY 12822	(318) 634-9232
Saratoga County PCB Dredging Comn City of Mechanicville	600 Palmer Ave Corinth, NY 12822 nittee Mr. Christopher Sgambati	(518) 654-9232
	600 Palmer Ave Corinth, NY 12822 nittee	

**Community Task Forces/ Committees** 

<b>Community Task Forces/ Committees</b>		
Town of South Glens Falls	Mr. Harry Gutheil, Jr. 62 Hudson St South Glens Falls, NY 12803	(518) 792-1802
Town of Halfmoon	Mr. Kenneth DeCerce 111 Route 26 Halfmoon, NY 12065	(518) 371-7410
Washington County PCB Dredging Co		
Town of Fort Edward	Ms. Merrilyn Pulver 118 Broadway PO Box 127 Fort Edward, NY 12828	(518) 747-6563
Town of Easton	Mr. Dan Shaw Windy Hill Rd Greenwich, NY 12834	(518) 695-4677
Town of Greenwich	Mr. Don Wilbur 2 Academy St Greenwich, NY 12834	(518) 692-7137
Town of Kingsbury	Ms. Terry Gould 210 Main St Hudson Falls, NY 12839	(518) 747-1118 x3007
Congressman Sweeney's Local Stake	holder Advisory Committee	
Town of Fort Edward	Ms. Sharon Ruggi, Chairperson Fort Edward Town Council	(518) 747-7384
Business Representative	Ms. Judy Schmidt-Dean Schuyler Yacht Basin	(518) 695-3193
Business Representative	Mr. Brian Rozell Rozell Industries	(518) 793-2634
Farmers Against Irresponsible Remediation (FAIR)	Mr. Charlie Hanehan Hanehan Family Dairy Mr. Bill Peck Welcome Stock Farm	(518) 587-5754 (518) 695-6308
Citizen Environmentalists Against Sludge Encapsulation (CEASE)	Mr. Time Havens, Sr. President	(518) 747-5252
Washington County Farm Bureau	Mr. Tom Borden	(518) 753-4341
Saratoga County Farm Bureau	Mr. Wayne Arnold	(518) 793-5263
Washington County Board of Supervisors	Mr. Donald Cummings Supervisor, Town of White Creek	(518) 746-2101
Saratoga County Board of Supervisors	Mr. Robert Hall Supervisor, Town of Saratoga	(518) 695-3644
Washington County PCB Ad Hoc Committee	Ms. Merrilyn Pulver Supervisor, Town of Fort Ed- ward/Committee Chair	(518) 747-6563
Saratoga County PCB Ad Hoc Committee	Mr. Paul Lilac Supervisor, Town of Stillwater/Committee Chair	(518) 664-6148
Saratoga County EMC	Mr. George Hogdson Director	(518) 884-4778
American Farmland Trust	Ms. Teri Ptacek	(518) 581-0078 x204



## Other Contacts: Federal, State, and PRP

#### Other Contacts: Federal and State

Other Contacts: Federal and State			
Agency	Representative	Telephone	
Federal Trustees:			
State of New York (NYS), represented by the New York State Department of Environ- mental Conservation (NYSDEC)	Mr. Steven Jay Sanford Chief, Bureau of Habitat Division of Fish, Wildlife and Marine Resources New York State Department of Environmental Conservation (NYSDEC)	(518) 402-8996	
U.S. Department of Com-	625 Broadway Albany, NY 12233-7010 sxsanfor@gw.dec.state.ny.us Mr. Tom Brosnan	(301) 713-3038 x186	
merce, represented by the National Oceanic and Atmospheric Administration (NOAA)	Damage Assessment Center National Oceanic and Atmospheric Administration 1305 East-West Highway SSMC4, Room 10219 Silver Spring, MD 20910 Tom.Brosnan@noaa.gov	(301) /13-3036 X180	
U.S. Department of the Interior, represented by the U.S. Fish and Wildlife Service (USFWS)	Mr. Fred Caslick U.S. Fish and Wildlife Service 3817 Luker Road Cortland, NY 13045 fred_caslick@fws.gov	(607) 753-9334 x156	
Other Federal Contacts:			
United States Department of Justice (USDOJ)	Mr. Brian Donohue Senior Attorney Environment and Natural Resource Division, 1425 New York Avenue, Room 13073 Washington, DC 20005	(202) 514-5413	
	Mr. Peter Kautsky Attorney Environment and Natural Resource Division 1425 New York Avenue Room 13073 Washington, DC 20005	(202) 514-3907	
Other New York State Cont	acts:		
New York State Canal Corporation (NYSCC)	Mr. John Dergosits, P.E. Director, Environmental Management and Historic Preservation Bureau 200 Southern Blvd. Albany, NY 12201-0189	(518) 471-5011	
New York State Department of Environmental Conserva- tion (NYSDEC)	Mr. William Ports New York State Department of Environmental Conservation Division of Environmental Remediation 625 Broadway, 12 <sup>th</sup> Floor Albany, NY 12233-7010	(518) 402-9774	
New York State Department of Health (NYSDOH)	Ms. Krista M. Anders Bureau of Environmental Exposure Investigation New York State Department of Health 547 River Street Troy, NY 12180	(518) 402-7850	

#### G. Other Contacts: Federal, State, and PRP

#### Other Contacts: Federal and State

Agency	Representative	Telephone
New York State Historic	Ms. Bernadette Castro	(518) 474-0456
Preservation Office	Commissioner	
(NYSHPO)	NYS Office of Parks, Recreation and Historic Preser-	
	vation	
	20th Floor	
	Agency Building #1	
	Empire State Plaza	
	Albany, NY 12238	
New York State Office of the	Mr. John Davis	(212) 416-8482
Attorney General (NYSOAG)	Environmental Chemist	
	Environmental Protection Bureau	
	120 Broadway	
	New York, NY 10007	
New York State Office of the	Mr. Eugene Martin-Leff	(212) 416-8465
Attorney General (NYSOAG)	Assistant Attorney General	
	Department of Law	
	120 Broadway	
	New York, NY 10271	

Other Contacts: Potentially Responsible Party (PRP)

Other Contacts. Potentially	responsible raity (riki )	
Corporate Contact	Location	Phone
Mr. Jeffrey Immelt	General Electric Company	(203) 373-2211
Chairman and CEO	3135 Easton Turnpike	
	Fairfield, CT 06431	
Mr. Steve Ramsey	General Electric Company	(203) 373-3067
Vice President, Corporate	3135 Easton Turnpike	
Environmental Programs	Fairfield, CT 06431	
Mr. Gary Scheffer	General Electric Company	(203) 373-3476
Manager, Public Affairs	3135 Easton Turnpike	
	Fairfield, CT 06431	
Project Contact	Location	Phone
Mr. John Haggard	General Electric Company	(518) 862-2739
Manager, Hudson River Pro-	320 Great Oaks Office Park, Suite 323	
gram	Albany, New York 12203	
Mr. Mark Behan	Behan Communications	(518) 792-3856
Press Contact/GE Spokesper-	13 Locust Street	
son	Glens Falls, NY 12080	



## **Media Contacts**

**Media Contacts - Newspapers** 

Media Contacts - Newspaper			
Newspapers	Contacts	Phone	Fax
Albany Times Union	Mr. Rob Brill, Managing Editor	(518) 454-5694	(518) 454-5628
News Plaza	Mr. Kenneth Crowe, III	(518) 581-7652 x228	
PO Box 15000	Mr. Fred LaBrun		
Albany, NY 12212	Mr. Kenneth Aaron		
	Mr. Dennis Yusko		
Associated Press	Ms. Mary Esch	(518) 458-7821	
P.O. Box 11010	Ms. Shannon McCaffrey,	(202) 776-9533	(202) 776-9573
645 Albany Shaker Road	Washington Bureau		
Albany, NY 12211			
Bloomberg News	Mr. Matthew Cox	(518) 426-9921	(518) 426-9972
LCA Press Room, Third Floor	Mr. Alex Carizarez		(917) 369-5354
State Capital			
Albany, NY 12224			
The Buffalo News	Ms. Diane Hughes	(716) 298-4095	
One News Plaza			
PO Box 100			
Buffalo, NY 14240			
The Business Review (Albany)	Mr. Mike Hendricks, Editor	(518) 640-6809	(518) 640-6801
40 British American Blvd.	Mr. Neil Springer, Managing	(518) 640-6817	
Latham, NY 12210	Editor		
The Chronicle	Mr. Mark Frost, Editor	(518) 792-1126	(518) 793-1587
15 Ridge Rd	Mr. David Cedarstrom		
Glens Falls, NY 12801			
The Daily Gazette	Mr. Lee Coleman	(518) 587-1780	(518) 587-4700
376 Broadway			
Saratoga Springs, NY 12866			
Engineering News Record	Mr. Bill Angelo	(781) 937-9265	(781) 937-9241
Freeman Press	Ms. Patricia Dosui	(845) 876-2083	(845) 876-2096
79 Hurley Ave			
Kingston, NY 12401			
Glens Falls Business Journal	Mr. James Roderick	(518) 581-9400	(518) 581-7321
PO Box 396			
Saratoga Springs, NY 12866			
The Journal News	Mr. Roger Witherspoon	(914) 696-8566	(914) 694-3535
1 Gannett Dr			
White Plains, NY 10604			
Mid-Hudson News Network	Mr. Hank Gross	(914) 213-8500	(845) 692-2921
The New York Times	Mr. Kirk Johnson	(212) 556-3747	(509) 472-9716
229 West 43 <sup>rd</sup> St			
New York, NY 10036			
OnEarth Magazine	Mr. Michael Rivlin, Senior	(732) 264-7744	(732) 264-2894
255 Maple Pl	Correspondent		
Suite 1			
Keyport, NJ 07735-1145			

#### H. Media Contacts

**Media Contacts - Newspapers** 

Media Contacts - Newspaper		Dhana	East
Newspapers	Contacts	Phone	Fax
The Post-Star	Mr. Ken Tingley, Managing	(518) 792-3131	(518) 761-1255
Lawrence & Cooper Sts	Editor		
Glens Falls, NY 12801	Mr. Will Doolittle, Features		
	Editor		
	Ms. Gretta Nemcek		
	Mr. Thom Randall		
	Mr. Jason McCord		
	Ms. Lauren Dorgan		
	Mr. Darren Youker		
The Poughkeepsie Journal	Mr. Dan Shapley	(845) 437-4814	(845) 437-4921
85 Civic Center Plaza	Mr. John Penny, Editorial Page	(845) 437-4805	
PO Box 1231	Editor	(845) 437-4830	
Poughkeepsie, NY 12602	Mr. Anthony Farmer		
Saratoga Business Journal	Mr. James Roderick	(518) 581-9400	(518) 581-7321
PO Box 396		(613) 222 3 102	(0.00) 0.00 1.000
Saratoga Springs, NY 12866			
The Saratogian	Mr. Jim Kinney	(518) 584-4242 x216	(518) 587-7750
20 Lake Ave	1722. 0 222. 1222. 122	(610) 601 12 12 112 10	(610) 607 7760
Saratoga Springs, NY 12866			
Spotlight Newspapers	Mr. Joe Phillips	(518) 439-4949	(518) 439-0609
125 Adams St	Wil. 30c 1 milips	(310) 133 1313	(310) 133 0003
Delmar, NY 12054			
Suburbanite News of Bergen		(201) 692-0085	
County		(201) 072-0003	
The Times Herald Record	Mr. Wayne Hall	(800) 295-2181	(845) 561-8976
831 Littlebritain	Wife. Wayne Han	(800) 293-2181	(043) 301-0970
New Windsor, NY 12553 The Troy Record	Mr. Nick Cavatello	(518) 270-1200	(518) 270-1202
		(310) 2/0-1200	(318) 2/0-1202
501 Broadway	Ms. Lisa Robert Lewis, Editor	(519) 465 0705	
Troy, NY 12180	Mr. Jim Franco	(518) 465-9795	(0.45) 255 7005
Woodstock Times	Mr. Jim Gordon	(845) 255-8285	(845) 255-7005
45 Jenkenstown Rd			
New Paltz, NY 12561			
Yonkers Tribune	Mr. Hezi Aris, Publisher/Editor	(718) 581-2680	Same

#### **Media Contacts - Television Stations**

Media Contacts – Television Stations			
Television Stations	Contacts	Phone	Fax
Capital News 9	Mr. Chris Brunner, News Di-	(518) 459-9999	(518) 641-7023
104 Waterlivet Avenue Extension	rector		(518) 798-7025
Albany, NY 12206	Ms. Mary Rozak, Assistant		
	News Director		
	Mr. Chris Hamilton		
TV-8	Mr. Kevin McCoullough	(518) 798-8000	(518) 798-0735
Northern Broadcasting Co	_		
TV8 Mark Plaza			
63 Quaker Road			
Queensbury, NY 12804			
WNYT (NBC affiliate)	Ms. Vicki Morehead, Assign-	(518) 436-8477	(518) 434-0659
PO Box 4035	ment Editor		
Albany, NY 12204			

#### H. Media Contacts

#### **Media Contacts – Television Stations**

Television Stations	Contacts	Phone	Fax
WRGB (CBS affiliate)	Mr. Peter Brancato, Assign-	(518) 381-4988	(518) 346-6249
1400 Balltown Rd	ment Editor		
Niskayuna, NY 12309			
WTEN (ABC affiliate)	Mr. Terry Cavanaugh, Assign-	(518) 436-0771	(518) 426-4792
341 Northern Blvd	ment Editor		
Albany, NY 12204			
WXXA (FOX affiliate)	Mr. Jeb Rowledge, Assignment	(518) 862-0995	(518) 862-0930
28 Corporate Circle	Editor		, ,
Albany, NY 12203			

#### **Media Contacts - Radio Stations**

Radio Stations	Contacts	Phone	Fax
WAMC	Ms. Lisa Phillips, Hudson Val-	(800) 323-WAMC	
WAMC/Northeast Public Radio	ley Bureau Chief		
P.O. Box 66600			
Albany, NY 12206			
WCKM/WWSC/WCQL	Mr. David Covey, Station Man-	(518) 761-9890	(518) 761-9893
128 Glen Street	ager		
Glens Falls, NY 12801	Mr. Jim Scott, News Director		
WGY	Mr. Reed Sheppard	(518) 452-4848	(518) 452-4859
One Washington Ave	Mr. Chuck Custer		
Albany, NY 12205			



**Meeting Locations** 

Meeting Locations			
	Capac-		
Organization	ity/Fees/Notes	Key Contact	Telephone
Albany			
Marriott Hotel 189 Wolfe Rd Albany, NY	50/\$300-\$350	Mr. Dan Wagner	(518) 458-8444
SUNY Albany 1400 Washington Ave Albany, NY 12222	100/varies 750/\$50-\$400 95/\$100-\$200	Residential Life Alumni House Campus Center Classrooms Lecture Center	(518) 442-3300 (518) 442-3080 (518) 442-5566 (518) 442-5875
	500/\$100-\$200 490/\$60 -\$225 500/\$25-\$340	Page Hall Performing Arts Center	(518) 442-5875 (518) 442-3995 (518) 442-3995
Colonie Library 629 Albany-Shaker Rd Loudonville, NY 12211	120/No fee/Must be open to public	Mr. Greg Rucinski	(518) 458-9274
Sage College of Albany Kahl Center 140 New Scotland Ave Albany, NY	120/\$50 per hour	Mr. Will Limer	(518) 292-1785
Fort Edward			
Fort Edward Fire House 116 Broadway Fort Edward, NY 12828	342/\$125	Mr. "Fitzy" Fitzsimmons Mr. Mike Tripp	(518) 747-5928 (518) 747-0513
Fort Edward School 220 Broadway Fort Edward, NY 12828	300/No fee/Avail M-F 3-11p	Mr. John Godfrey	(518) 747-4872
Washington County Municipal Center Board of Supervisor's Chambers 383 Broadway Fort Edward, NY 12828	100/No fee/4-6 weeks advance booking re- quired	Clerk to the Board of Supervisors	(518) 747-7791
USEPA Hudson River Field Office 421 Lower Main St Hudson Falls, NY 12839	120/No fee/limited seating	Ms. Danielle Adams	(518) 747-4389
Glens Falls			
Crandall Public Library City Park Glens Falls, NY 12801	120/No fee/Avail M-W only	Ms. Pam Frazier	(518) 792-6508
Queensbury Hotel 88 Ridge St Glens Falls, NY 12801	300/Varies	Mr. Michael Spilman Mr. Kyle Kammerer	(518) 792-1121
Poughkeepsie			
Marist College 3399 North Rd Poughkeepsie, NY 12601	330/Varies/Theater; tables in hallway	Mr. Bob Lynch	(845) 575-3279
City of Poughkeepsie Council Chambers, 3 <sup>rd</sup> Fl, Municipal Building 62 Civic Center Plaza	30/No fee/must give notice and send a fol- low up letter	Ms. Felicia Santos Ms. Wendy Williams	(845) 451-4200

#### I. Meeting Locations

**Meeting Locations** 

Meeting Locations	Capac-		
Organization	ity/Fees/Notes	Key Contact	Telephone
Poughkeepsie, NY 12602			·
Best Western Inn & Con-	250/\$650	Ms. Deloris DiGangi	(845) 462-4600
ference Center		Ms. Sherry Lucas	
2170 South Road, Rte 9			
Poughkeepsie, NY 12601			
Poughkeepsie Grand Hotel	400/\$150-\$800	Ms. Angela Johnston	845-485-5300
40 Civic Center Plaza			
Poughkeepsie, NY 12601			
Saratoga Springs			
Prime Hotel & Conference	1000+/Varies	Ms. Shelly Lindsey	(518) 693-1006
Center			
534 Broadway			
Saratoga Springs, NY			
12866			
Hilton Garden Inn	100/Varies	Ms. Nancy Langford	(518) 587-1500
125 South Broadway			
Saratoga Springs, NY			
12866			
Schuylerville			
Schuylerville Center	1000/No fee/Must fill	Mr. Thomas Martin	(518) 695-3255 x232
School	out building use form		
14 Spring St	and submit for ap-		
Schuylerville, NY 12871	proval. M-F until 11pm		
South Glens Falls	-		
Moreau Community Center	120/No fee	Ms. Judy Rose	(518) 792-6007
Main Hall, 114 Main St			
South Glens Falls, NY			
12803			



## **Information Sources**

**Information Sources – Information Repositories** 

Holdings/Location	Contact	Telephone	Hours
Full Administrative Record*	Jontage	Тогориопс	Tiouro
Crandall Public Library 251 Glen St	Reference Desk Ms. Andrea Herman	(518) 792-3360	MON–THUR: 9AM–9PM FRI: 9AM – 6PM
Glens Falls, NY 12801	ivis. Andrea Herman		SAT: 9AM – 5PM SUN: 1PM – 5PM
Adriance Memorial Library	Reference Desk	(845) 485-3445	MOM-THUR: 9AM–9PM
93 Market St Poughkeepsie, NY 12601	Ms. Pat Lackey		FRI-SAT: 9AM-5PM SUN: 1PM-5PM
Superfund Records Center USEPA Region 2 290 Broadway, 18 <sup>th</sup> Fl New York, NY 10007	Mr. Robert Keating	(212) 637-4308	MON–FRI: 9AM–5PM SAT–SUN: Closed
Major Documents (Hard Copy and	d CD-ROM)	·	
Saratoga County EMC 50 West High St Ballston Spa, NY 12020	Mr. John Hamilton	(518) 885-6900	MON-FRI: 7:30AM-5PM SAT-SUN: Closed
USEPA Hudson River Field Office 421 Lower Main St Hudson Falls, NY 12839	Ms. Danielle Adams	(518) 747-4389	MON-FRI: 8AM - 4:30PM SAT-SUN: Closed
Major Documents (Hard Copy on	ly)		
NY State Library CEC Empire State Plaza Albany NY 12230	Federal Documents Ms. Cynthia Conway	(518) 474-3854	MON-FRI: 9AM-5PM SAT-SUN: Closed

<sup>\*</sup> The body of documents that "forms the basis" for the selection of a particular response at a site. For example, the Administrative Record for remedy selection includes all documents that were "considered or relied upon" to select the remedy through the record of decision. An AR must be available at or near every site to permit interested individuals to review the documents and to allow meaningful public participation in the remedy selection process.

#### **Additional Information Sources**

Additional Information Source	es
What	<b>Details</b>
Online Information about the	EPA Region 2 Hudson River PCBs website: <a href="https://www.epa.gov/hudson">www.epa.gov/hudson</a> .
<b>Hudson River PCBs Superfund</b>	
Site	Examples of topics or information available at this website include:
	<ul> <li>Site Background, Frequently Asked Questions, and Comprehensive Glossary of Terms</li> <li>Public Participation Information and Documents (e.g., Community Involvement Plan)</li> <li>Project Design Progress Reports, Work Plans</li> <li>Facility Siting Updates and Reports</li> <li>Performance Standards Updates and Reports Site Maps, Photos, and Videos</li> <li>Site Documents such as Settlements, Record of Decision, RI/FS Reassessment Reports</li> <li>Calendar of Events, Subscribing to the EPA Hudson Listserv and Other Ways to Stay Informed About Site Activities</li> </ul>

#### J. Information Sources

#### **Additional Information Sources**

What	Details
General Information about the Superfund Program	EPA Superfund website: www.epa.gov/superfund
Superiunu i rogram	
EPA's Superfund Information Hotline	Superfund Information Hotline: (800) 424-9346 or TDD (800) 553-7672 Monday - Friday; 9:00 a.m 5:00 p.m. Eastern Time (Closed Federal Holidays) epacallcenter@bah.com
	Maintains up-to-date information on the availability and distribution of publications and other resources.
Superfund Document Center	To request a copy of a Superfund (non site-specific) document, fax your request to the <b>Superfund Document Center</b> at (703) 603-9240.
	Documents may also be ordered from the <b>National Center for Environmental Publications and Information and National Technical Information Service:</b> (800) 553-NTIS or (703) 605-6000).
Other Superfund Information	For Kids: www.epa.gov/superfund/kids/index.htm
_	For Students and Teachers: www.epa.gov/superfund/students/index.htm
	For State, Local, and Tribal Information:
	www.epa.gov/superfund/resources/audience/states.htm
Technical Assistance for Communities	Technical Assistance Grants (TAG) website: <a href="www.epa.gov/superfund/tools/tag">www.epa.gov/superfund/tools/tag</a> Technical Outreach for Communities (TOSC): <a href="www.toscprogram.org">www.toscprogram.org</a> . TOSC information line: 410-516-6224 (general information) or 410-516-7091 (to request specific site assistance)
<b>Environmental Justice</b>	www.epa.gov/compliance/environmentaljustice/index.html
	National Environmental Justice Advisory Council; "Fish Consumption and Environmental Justice," November 2002. Available at: <a href="https://www.epa.gov/compliance/environmentaljustice/nejac/index.html">www.epa.gov/compliance/environmentaljustice/nejac/index.html</a> .
New York State Department of	www.health.state.ny.us/nysdoh/environ/fish.htm
Health	For more information on health effects from eating contaminated fish from the Hudson River, contact the New York State Department of Health at 1-800-458-1158, extension 27815 (toll-free). Calls are taken from 8:00 a.m4:30 p.m., Monday through Friday. After hours, leave a voice mail message. The full fish advisories are also available on the Internet at <a href="https://www.health.state.ny.us/nysdoh/environ/fish.htm">www.health.state.ny.us/nysdoh/environ/fish.htm</a> or by e-mail: <a href="https://www.health.state.ny.us">BTSA@health.state.ny.us</a> .

#### J. Information Sources

#### **Additional Information Sources**

What	<b>Details</b>
New York State Department of	The New York State Department of Environmental Conservation (NYSDEC) routinely
<b>Environmental Conservation</b>	monitors contaminant levels in fish and wildlife. The New York State Department of
Fishing Advisory	Health (NYSDOH) issues an advisory on eating sportfish and wildlife taken in New
	York State because some of these foods contain potentially harmful levels of chemical
	contaminants. The health advisories are: (1) general advice on sportfish taken from wa-
	ters in New York State; (2) advice on sportfish from specific waterbodies; and (3) advice
	on wildlife. The advisory is developed and updated annually. For information on con-
	taminant levels, in fish and shellfish and wildlife contact:
	New York State Department of Environmental Conservation
	Bureau of Habitat
	625 Broadway - 5th Floor
	Albany, New York 12233-4756
	518-402-8996
	518-402-8925 (Fax)



## **Technical Assistance**

## Hudson River PCBs Superfund Site Technical Outreach Services for Communities (TOSC)

Since 1994, the Technical Outreach Services for Communities (TOSC) program has guided communities through the environmental cleanup and site reuse process. TOSC is a no-cost, non-advocate technical assistance program supported by the Hazardous Substance Research Centers (HSRCs). The HSRCs conduct basic and applied research, technology transfer, and training focused on various aspects of hazardous substance management.

EPA established the HSRC Program to develop better, more costeffective, faster, and safer methods to assess and clean up environments contaminated with hazardous substances. The goal of the HSRC Outreach Program is to transfer knowledge and technology resulting from the research programs and expertise of the HSRC principal investigators to communities throughout the region.

TOSC uses the resources of researchers and professionals in environmental science and engineering from more than 30 major research universities to provide communities with the independent technical information they need to participate actively in solving environmental problems. HSRC personnel will help community groups understand the technical issues involving the hazardous waste sites in their locale.

#### **How TOSC Assists Communities**

- Assists community members in becoming active participants in cleanup and environmental development activities.
- Provides independent and credible technical assistance to communities affected by hazardous waste contamination.
- Reviews and interprets technical documents and other materials
- Sponsors workshops, short courses, and other learning experiences to explain basic science and environmental policy.
- Informs community members about existing technical assistance materials, such as publications, videos, and web sites.

- Offers training to community leaders in facilitation and conflict-resolution among stakeholders.
- Creates technical assistance materials tailored to the identified needs of a community.

The interactions with regulators, consultants, and citizens foster a decision-making process that is open and accessible. This results in decisions that address public values and concerns, are technically and economically feasible, are environmentally sound, and are health and safety conscious. TOSC is designed to complement the technical assistance that EPA offers communities through the Superfund Technical Assistance Grant (TAG) program. However, there are two key differences:

- First, unlike the TAG program, TOSC is not limited to NPL Superfund sites. This makes TOSC available to many communities with hazardous-substance problems that cannot receive help from a TAG.
- Second, since TOSC is not a grant program it is easier to access than a TAG because there are no federal or incorporation requirements. TOSC provides independent technical information and education based on science and engineering.

Thirty universities nationwide provide the foundation of support for TOSC through the five HSRCs that serve the U.S. These universities are well-suited to provide and explain that information because of their technical expertise, research capabilities, and experience in helping communities.

The HSRC draws financial support from EPA, the Department of Energy, and the Department of Defense, with additional funding from academia, industry, and other state and federal government agencies.

For more TOSC information, call 1-410-516-6224 or go online to www.toscprogram.org

#### Selection Criteria

**Threshold Criteria.** A community must have one of the following site problems in order to be eligible for TOSC selection:

Hazardous contamination

#### ■ Toxic contamination

**Balancing Criteria.** Pending verification of the threshold criteria, the following criteria can make a specific community more or less likely to be selected for assistance.

#### More Likely To Be Selected

- Environmental justice issues
- Human health protection issues
- High community interest
- Good community organization
- Multiple sources of request
- Community can benefit from educational efforts
- Potential exists for TOSC to provide assistance early enough in the process to be meaningful.

#### Less Likely To Be Selected

- TAG technical support available or in hand
- Low community interest/poor organization
- Single, unfocused request for support
- Extreme polarization/lawsuit
- Assistance would be provided too late in the process to be meaningful
- TOSC is unable to address specific community needs because of technical impracticality or lack of expertise.